A Guide for Using Soil and Weathering Profile Data in Chronosequence Studies of the Coastal Plain of the Eastern United States

# U.S. GEOLOGICAL SURVEY BULLETIN 1589-D

Prepared in cooperation with the U.S. Department of Agriculture, Soil Conservation Service



## AVAILABILITY OF BOOKS AND MAPS OF THE U.S. GEOLOGICAL SURVEY

Instructions on ordering publications of the U.S. Geological Survey, along with prices of the last offerings, are given in the current-year issues of the monthly catalog "New Publications of the U.S. Geological Survey." Prices of available U.S. Geological Survey publications released prior to the current year are listed in the most recent annual "Price and Availability List." Publications that are listed in various U.S. Geological Survey catalogs (see back inside cover) but not listed in the most recent annual "Price and Availability List." Availability List." Availability List."

Prices of reports released to the open files are given in the listing "U.S. Geological Survey Open-File Reports," updated monthly, which is for sale in microfiche from the U.S. Geological Survey, Books and Open-File Reports Section, Federal Center, Box 25425, Denver, CO 80225. Reports released through the NTIS may be obtained by writing to the National Technical Information Service, U.S. Department of Commerce, Springfield, VA 22161; please include NTIS report number with inquiry.

Order U.S. Geological Survey publications by mail or over the counter from the offices given below.

#### **BY MAIL**

#### Books

Professional Papers, Bulletins, Water-Supply Papers, Techniques of Water-Resources Investigations, Circulars, publications of general interest (such as leaflets, pamphlets, booklets), single copies of Earthquakes & Volcanoes, Preliminary Determination of Epicenters, and some miscellaneous reports, including some of the foregoing series that have gone out of print at the Superintendent of Documents, are obtainable by mail from

#### U.S. Geological Survey, Books and Open-File Reports Federal Center, Box 25425 Denver, CO 80225

Subscriptions to periodicals (Earthquakes & Volcanoes and Preliminary Determination of Epicenters) can be obtained ONLY from the

#### Superintendent of Documents Government Printing Office Washington, D.C. 20402

(Check or money order must be payable to Superintendent of Documents.)

#### Maps

For maps, address mail orders to

#### U.S. Geological Survey, Map Distribution Federal Center, Box 25286 Denver, CO 80225

Residents of Alaska may order maps from

Alaska Distribution Section, U.S. Geological Survey, New Federal Building - Box 12 101 Twelfth Ave., Fairbanks, AK 99701

#### **OVER THE COUNTER**

#### Books

Books of the U.S. Geological Survey are available over the counter at the following Geological Survey Public Inquiries Offices, all of which are authorized agents of the Superintendent of Documents:

- WASHINGTON, D.C.--Main Interior Bldg., 2600 corridor, 18th and C Sts., NW.
- DENVER, Colorado--Federal Bldg., Rm. 169, 1961 Stout St.
- LOS ANGELES, California--Federal Bldg., Rm. 7638, 300 N. Los Angeles St.
- MENLO PARK, California-Bldg. 3 (Stop 533), Rm. 3128, 345 Middlefield Rd.
- RESTON, Virginia--503 National Center, Rm. 1C402, 12201 Sunrise Valley Dr.
- SALT LAKE CITY, Utah--Federal Bldg., Rm. 8105, 125 South State St.
- SAN FRANCISCO, California--Customhouse, Rm. 504, 555 Battery St.
- SPOKANE, Washington--U.S. Courthouse, Rm. 678, West 920 Riverside Ave.
- ANCHORAGE, Alaska--Rm. 101, 4230 University Dr.
- ANCHORAGE, Alaska--Federal Bldg, Rm. E-146, 701 C St.

#### Maps

Maps may be purchased over the counter at the U.S. Geological Survey offices where books are sold (all addresses in above list) and at the following Geological Survey offices:

- ROLLA, Missouri--1400 Independence Rd.
- DENVER, Colorado--Map Distribution, Bldg. 810, Federal Center
- FAIRBANKS, Alaska -- New Federal Bldg., 101 Twelfth Ave.

## Chapter D

# A Guide for Using Soil and Weathering Profile Data in Chronosequence Studies of the Coastal Plain of the Eastern United States

# By H.W. MARKEWICH, M.J. PAVICH, M.J. MAUSBACH, R.G. JOHNSON, and V.M. GONZALEZ

Prepared in cooperation with the U.S. Department of Agriculture, Soil Conservation Service

Physical and chemical data from chronosequence studies in the Coastal Plain of the Eastern United States are summarized and interpreted, and suggestions are made as to the data needed for a nonstatistical use of soil and weathering profiles in determining surface ages

## U.S. GEOLOGICAL SURVEY BULLETIN 1589

PEDOLOGIC STUDIES IN THE EASTERN UNITED STATES: RELATIONS TO GEOLOGY

## DEPARTMENT OF THE INTERIOR MANUEL LUJAN, Jr., Secretary

U.S. GEOLOGICAL SURVEY Dallas L. Peck, Director



Any use of trade, product, or firm names in this publication is for descriptive purposes only and does not imply endorsement by the U.S. Government

#### UNITED STATES GOVERNMENT PRINTING OFFICE: 1989

For sale by the Books and Open-File Reports Section U.S. Geological Survey Federal Center, Box 25425 Denver, CO 80225

#### Library of Congress Cataloging in Publication Data

A guide for using soil and weathering profile data in chronosequence studies of the Coastal Plain of the Eastern United States

(Pedologic studies in the Eastern United States, relations to geology ; ch. D) (U.S. Geological Survey bulletin ; 1589–D)

Bibliography: p.

Supt. of Docs. no.: 119.3:1589-D

Soil chronosequences – Research – United States – Technique – Handbooks, manuals, etc. 2. Soils – United States – Analysis – Handbooks, manuals, etc. 1. Markewich, Helaine W. II. Series: U.S. Geological Survey bulletin; 1589–D.
 OE75.B9 no. 1589–D.

QE75.B9 no. 1589–D. 557.3 s [551.7'00974] 88–607915 [5599.A1]

#### PREFACE

Some geologic investigations of Quaternary deposits, especially in the conterminous United States, have attempted to use relative degrees of weathering and soil formation to establish chronosequences of glacial and (or) fluvial landforms. Most studies have been in the glacial terrane of the midcontinent and the Western United States. Few such studies have been conducted in the Eastern United States, especially in the unglaciated Middle Atlantic and Southeastern States.

From 1979 to 1984, the U.S. Geological Survey and the U.S. Department of Agriculture's Soil Conservation Service conducted cooperative regional studies of the relations between soils and geology in the Middle Atlantic and Southeastern States. The primary goal of the studies was to determine if soil properties could be used to estimate ages of associated landforms. Coral, wood fragments, and peat were sampled from constructional landforms of fluvial and marine origin in order to estimate ages by isotopic analyses; these ages were then related to regional biostratigraphic and lithostratigraphic correlations. Specific site investigations were conducted on Pliocene to Holocene marine and fluvial terraces in the Atlantic and eastern Gulf Coastal Plains and the Appalachian Piedmont. Soils on granite, schist, and quartzite parent rocks of the Appalachian Piedmont were sampled to test the use of soil properties as indicators of soil age. Each chapter of this bulletin series examines the relation of soils to geology in a specific geographic area.

The cooperative study involved research scientists from both agencies and field personnel from State offices of the Soil Conservation Service. Responsibility for sample analysis was divided between the Department of Agriculture's National Soil Survey Laboratory in Lincoln, Nebr., and the U.S. Geological Survey in Reston, Va. This report was prepared by scientists from both agencies who participated in specific site investigations or in studies of pedogenic processes.

## CONTENTS

Preface III Abstract D1 Introduction D1 Acknowledgments D2 Geologic and Physiographic Setting D2 Climate D5 Weathering and Pedogenesis D5 Weathering D5 Pedogenesis D9 Field and Laboratory Methods D11 Discussion of Data D12 Data Comparison D12 Weathering and Pedogenesis **D14** Parent Material D14 Geomorphic Position **D17** Climate D19 Soil Chemistry and Mineralogy D22 Conclusions D22 References Cited D23 Appendix D27

#### FIGURES

- 1. Maps showing:
  - A. Physiographic provinces of the Middle Atlantic and Southeastern United States and subdivisions of the Piedmont lowlands D3
  - B. Areas of soil sampling on a base map of major rivers of the Middle Atlantic and Southeastern United States D4

#### 2A, 2B. Maps showing:

- A. Daily maximum, average, minimum, and extreme temperatures for January and July for the Eastern United States D6
- B. Mean annual precipitation for the Eastern United States D8
- 2C. Plots showing annual soil temperature and precipitation for sites in Maryland, North Carolina, and Georgia and soil water balance for a site in North Carolina D9
- 2D. Map showing areal variation of average annual rainfall and runoff in Georgia, 1941-70 **D10**
- 3-8. Summary plots showing:
  - 3. Depth of oxidation versus age of morphostratigraphic unit D11
  - 4. Thickness of solum versus age of unit D13
  - 5. Thickness of argillic horizon versus age of unit D14
  - 6. Clay mass versus age of unit D15
  - 7. Rubification versus age of unit D16
  - 8. Percentage of  $(Fe_2O_3 + Al_2O_3)/SiO_2$  versus age of unit D17

- 9. Summary plots of data from sola developed in 200-ka-old units showing: A. Thickness of column memory memory and (To O + A + O)/(A + O
  - A. Thickness of solum versus maximum percentage of  $(Fe_2O_3 + Al_2O_3)/SiO_2$  D18
  - B. Clay mass versus maximum percentage of  $(Fe_2O_3 + Al_2O_3)/SiO_2$  D19
- 10. X-ray diffraction patterns showing clay mineral data for:
  - A. Pleistocene-age soils developed on marine terraces on the Delmarva Peninsula and fluvial marine terraces of the Rappahannock River in Virginia D20
  - B. Pliocene-age soil from Augusta, Ga. D21
  - C. Holocene-age soil developed in the Alabama Coastal Plain D21

## A Guide for Using Soil and Weathering Profile Data in Chronosequence Studies of the Coastal Plain of the Eastern United States

By H.W. Markewich,<sup>1</sup> M.J. Pavich,<sup>2</sup> M.J. Mausbach,<sup>3</sup> R.G. Johnson,<sup>3</sup> and V.M. Gonzalez<sup>2</sup>

#### Abstract

Data from soil and weathering profiles developed on constructional landforms in the Coastal Plain province of the Eastern United States indicate that there are positive correlations between specific physical and chemical properties of altered parent material and ages of associated landforms. Diagnostic properties of profiles developed on essentially unmodified constructional surfaces include depth of oxidation, percentage of labile minerals, thickness of solum, thickness of argillic horizon, clay mass, clay mineralogy, rubification, iron chemistry, and bulk chemistry. The depth of oxidation, the thickness of the solum, and the total thickness of the argillic horizon increase with the age of the landform. The percentage of labile minerals decreases with age and increases with depth from the surface. With increasing age, a complex clay mineral suite is replaced by a mineral assemblage dominated by kaolinite.  $(Fe_2O_3 + AI_2O_3)/SiO_2$  shows a linear trend with the percentage of clay, the thickness of the solum, and the intensity of rubification. The weight percentage of SiO<sub>2</sub> and the clay mass increase with age in profiles younger than 1 Ma; SiO<sub>2</sub> decreases with age in profiles older than 1 Ma.

Pedons developed on the least-modified positions of morphostratigraphic units of fluvial and marine origin are described and sampled. Ages of these morphostratigraphic units have been determined by biostratigraphic and lithostratigraphic correlations and by isotopic analyses. The oldest recognizable morphostratigraphic units are estimated to be latest Miocene in age. Measurements of properties of the soil and weathering profiles associated with these morphostratigraphic units reflect the length of time that the surface has been exposed to subaerial alteration. Any age determined by these measurements is a minimum. Reliability and refinement of soil, and therefore of surface, age are dependent on the degree of modification of the surface, the number of profiles sampled per surface, and the number and type of analyses performed. There is an inverse relation between soil (surface) age and pedon variability, the younger surfaces showing more variability in pedon characteristics than the older surfaces do.

#### INTRODUCTION

In the United States, chronosequence studies that use the degree of soil development as a means of establishing relative ages of surfaces and (or) associated parent material traditionally have been restricted to glaciated and (or) loess-covered terranes of the midcontinent and the alpine West. In the past 10 years, there has been an increase in the number of soil chronosequence studies in the unglaciated river valleys and marine terraces of California (Birkeland and others, 1987; Harden, 1987; Harden and others, 1986; Muhs, 1982; McFadden and Weldon, 1987), in the intermontane basins of the Western United States (Reheis, 1987), and in the loess-covered deltaic sequences of the lower Mississippi Valley (B.J. Miller, J.C. Lewis, J.J. Alford, and W.J. Day, unpublished field trip guidebook, 1982; Miller, in press). Regardless of the terrane, most data generated by these studies pertain to soils that are developed on parent materials younger than 1 Ma.

The predominantly offlap sequence of upper Cenozoic sediments of the Coastal Plain of the Eastern United States provides the opportunity to study soil and weathering profiles in the context of time or as chronosequences. This report summarizes data that have been generated through the study of such profiles developed on constructional landforms that are mappable morphostratigraphic units in the Atlantic Coastal Plain physiographic province of the Eastern United States. These morphostratigraphic units range in age from several thousand to several million years. These data can be quantified, as Harden (1982) has demonstrated with soils data elsewhere, and they can be valuable tools for the field geologist in establishing both relative and absolute ages of constructional morphostratigraphic units in a field area. The data also show that soil

Manuscript approved for publication March 28, 1989.

<sup>&</sup>lt;sup>1</sup>U.S. Geological Survey, Doraville, GA 30360.

<sup>&</sup>lt;sup>2</sup>U.S. Geological Survey, Reston, VA 22092.

<sup>&</sup>lt;sup>3</sup>U.S. Department of Agriculture, Soil Conservation Service, Lincoln, NB 68508–3866.

properties continue to change as long as pedogenic processes (geochemical and biogeochemical reactions) are active and soil is not removed by erosion.

The combination of adequate regional and local geologic mapping and numerous age determinations provides the basis on which personnel of the U.S. Geological Survey (USGS) and the Soil Conservation Service (SCS) undertook this long-term cooperative project. Its overall purpose was to study the properties of soil and weathering profiles developed in the Piedmont and Coastal Plain provinces of the Eastern United States. The results of this effort are being published as a series of chapters in USGS Bulletin 1589 (Markewich and others, 1986, 1987a, 1988). This chapter summarizes data from the Coastal Plain province and compares those data with other available published and unpublished data for the same region.

The primary purpose of this chapter is to present systematically obtained field and laboratory data from soil and weathering profiles<sup>4</sup> developed from deposits of known age and from morphostratigraphic units for which orderof-magnitude age estimates can be made on the basis of biostratigraphic or morphostratigraphic correlation. Rather than precisely defining the age relations of soil properties, its intention is to demonstrate that systematically assembled soil data do show age-related trends. Although this chapter is not a primer on soils for field geologists mapping upper Cenozoic deposits, its secondary purpose is to demonstrate the utility of "low-tech" data that can be easily obtained in the course of mapping or stratigraphic studies. Soil and weathering profile data are invaluable sources of information in age correlation and in reconstruction of the geologic and paleoclimatic history of an area such as the Coastal Plain of the Eastern United States.

Data presentation in this report follows the format of soil chronofunction data presented by Bockheim (1980), who compiled analyses of the changes of soil properties with time in the framework of the chronofunction as first defined by Jenny (1941). Bockheim's two major findings were (1) that the equation  $Y=a+(b \log X)$  yielded the best correlation between soil properties and time and (2) that changes in some soil properties do not necessarily reach a steady state, as Nikiforoff (1949) suggested. Bockheim showed that soil properties plotted against the log of time provide statistically significant functions. Data herein are presented graphically so that they can be easily used by geologists and soil scientists in estimating ages of morphostratigraphic units in their field areas. These data do not come from a specific chronosequence, nor do they represent all types of analyses that could be valuable in a chronosequence study. They do, however, represent the simplest and, currently, the most reliable techniques for determining soil age relations for constructional surfaces in the Coastal Plain of the Eastern United States. The "Introduction" includes discussions of factors important in establishing chronosequences. Data for comparisons are presented graphically in "Discussion of Data."

#### Acknowledgments

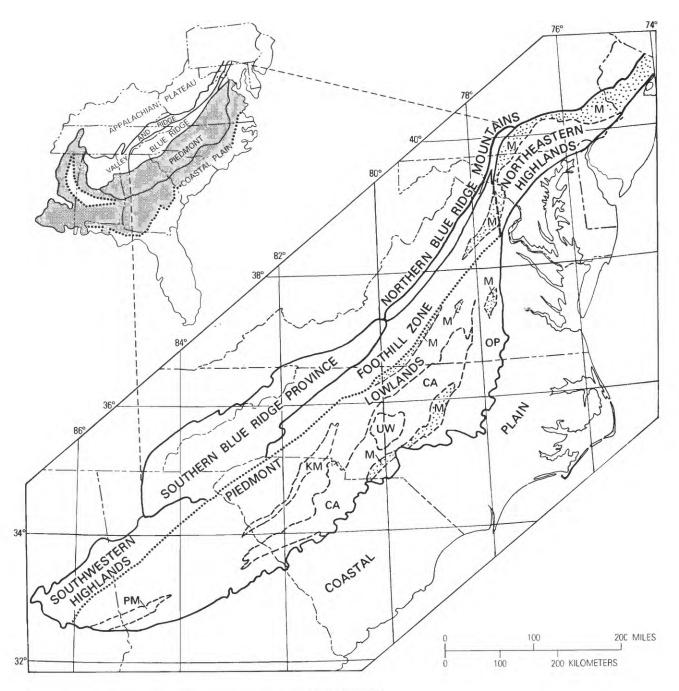
We would like to express our appreciation to J.P. Owens, R.B. Mixon, and J.T. Hack of the U.S. Geological Survey and to R.A. Daniels and Klaus Flach of the U.S. Department of Agriculture's Soil Conservation Service for their initiative in suggesting a cooperative project between the two agencies and for their encouragement throughout the study period. We also extend our thanks to the State Soil Scientists of Virginia, North Carolina, South Carolina, and Alabama for their assistance in the field and for the participation of Soil Conservation Service field personnel in sampling the study profiles. The paper benefited greatly from discussions with the late B.J. Miller, professor of agronomy at Louisiana State University in Baton Rouge, La.

#### **Geologic and Physiographic Setting**

The major physiographic provinces of the United States are shown in figure 1A. This study pertains to the Coastal Plain, the largest single physiographic province in the Eastern United States. Strata of the Coastal Plain of the Eastern United States consist of a series of gently seaward dipping marine and fluvial sediments that range in age from Early Cretaceous through Holocene. The lower Coastal Plain, specifically that part of the province less than 80 m in altitude, has post-middle Miocene to Holocene alluvial and marine strata exposed at the surface. Much of the middle and southeastern Atlantic Coastal Plain has been mapped in sufficient detail to regionally correlate the Quaternary strata. Isotopic, biostratigraphic, and lithostratigraphic analyses have provided a probable range of ages for many of the marine units (Blackwelder and Ward, 1979; Owens and Denny, 1979; Owens and Minard, 1979; Cronin and Hazel, 1980; Cronin and others, 1984; DuBar and others, 1980; McCartan and others, 1982, 1984; Mixon and others, 1982; Hazel, 1983; Mixon, 1985; Owens, 1989). Limited data are also available from alluvial terraces in both the Atlantic Coastal Plain and the eastern Gulf Coastal Plain (Markewich and Christopher, 1982; Colman, 1983; Mixon and others, 1989; Markewich, 1985; Soller, 1988).

Physiographically, the Atlantic Coastal Plain from New York through Georgia is a seaward-sloping plane about 1,600 km long and having a maximum altitude of 230 to 245 m and a maximum relief of 60 to 90 m. It is bounded

<sup>&</sup>lt;sup>4</sup>The soil in this study comprises the A and B horizons, referred to as solum by pedologists. The weathering profile includes the solum and the subjacent C horizon or parent material altered by oxidation, hydration, and other chemical weathering processes.



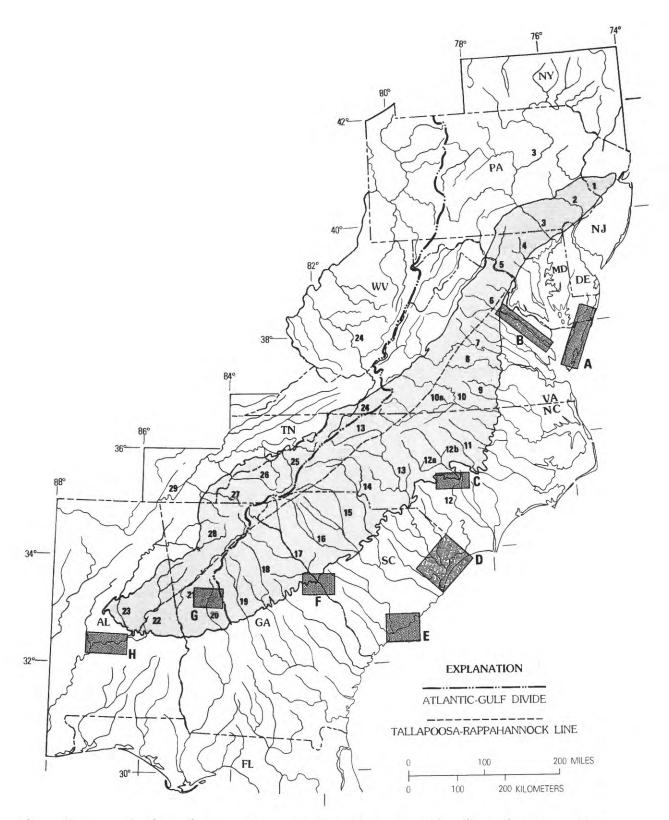
#### **EXPLANATION**

TALLAPOOSA-RAPPAHANNOCK LINE

#### SUBDIVISIONS OF PIEDMONT LOWLANDS

- CA Carolina slate belt OP Outer Piedmont of North Carolina and Virginia
- UW Uwharrie Mountains KM Kings Mountain belt
- M Mesozoic basins PM
- 1 Pine Mountain belt

**Figure 1A.** Physiographic provinces of the Middle Atlantic and Southeastern United States and subdivisions of the Piedmont lowlands (from Hack, 1982). Stipple pattern denotes Mesozoic basins in the Piedmont lowlands. The Tallapoosa-Rappahannock line separates areas of higher and lower relief in the Piedmont physiographic province.



**Figure 1B.** Areas of soil sampling on a base map of major rivers of the Middle Atlantic and Southeastern United States (from Hack, 1982). Shaded area indicates Appalachian highlands. Sampling areas, shown by dark rectangles, are identified by letters, which correlate with those used in figures 3 through 9 and in the appendix. Rivers are identified by number: 1, Delaware; 2, Schuylkill; 3, Susquehanna; 4, Patapsco;

5, Potomac; 6, Rappahannock; 7, James; 8, Appomattox; 9, Meherrin; 10, Roanoke; 10a, Dan; 11, Neuse; 12, Cape Fear; 12a, Deep; 12b, Haw; 13, Yadkin; 14, Catawba; 15, Broad; 16, Saluda; 17, Savannah; 18, Oconee; 19, Ocmulgee; 20, Flint; 21, Chattahoochee; 22, Tallapoosa; 23, Coosa; 24, New; 25, French Broad; 26, Tuckasegee; 27, Hiwassee; 28, Etowah; 29, Tennessee. on the east by the Atlantic Ocean and on the south by the Gulf of Mexico. The late Cenozoic strata of the lower Coastal Plain underlie numerous constructional landforms, such as alluvial terraces and barrier-back-barrier systems, that can be mapped as morphostratigraphic units (Thom, 1967a; Daniels and others, 1971, 1978; Owens and Denny, 1979; Owens and Minard, 1979; McCartan and others, 1984; Mixon, 1985; Mixon and others, 1989; Owens, 1989). Coastal Plain streams are of three types: (1) those that drain the Blue Ridge and (or) Valley and Ridge, Piedmont, and Coastal Plain physiographic provinces; (2) those that drain only the Piedmont and Coastal Plain fig. 1*B*). Provenances are similar enough to allow comparison of alluvial terraces among like drainage types.

#### Climate

The Coastal Plain of the Eastern United States (excluding Florida) extends from lat 30° to 40° N. and has a humid subtropical to humid temperate climate (fig. 2A). South of Maryland, the Coastal Plain is in the *thermic* soil temperature regime (that is, the mean annual soil temperature ranges from 15 °C to 22 °C at a depth of 50 cm, and the difference between mean summer and mean winter soil temperatures is greater than 5 °C) (fig. 2C). The northern part of the Coastal Plain, from Maryland to New York, is in the *mesic* soil temperature regime (that is, the mean annual soil temperature ranges from 8 °C to 15 °C at a depth of 50 cm, and the difference between mean summer and mean winter soil temperature ranges from 8 °C to 15 °C at a depth of 50 cm, and the difference between mean summer and mean winter soil temperatures is greater than 5 °C).

The Coastal Plain is in the *udic* soil moisture regime (that is, in most years, the soil moisture control section is not dry in any part for as long as 90 days, cumulative). Rainfall is seasonal in the Coastal Plain of the Eastern United States; evapotranspiration is greater than precipitation for a minimum of 3 months a year.

Preliminary data from numerous research projects in various aspects of the agricultural sciences suggest that climatic variations in the Coastal Plain contribute to differences in the degree of weathering and in the degree of pedogenic development in parent materials of similar ages and having similar histories of subaerial exposure. In Maryland, at the northern end of the study area, soil temperatures (at a depth of 50 cm) range seasonally from 2 °C to 25 °C (Miller, 1974), the annual mean being 16 °C. These soil temperatures were taken over a 1-year interval. Study sites are located in Monmouth fine sandy loam at Upper Marlboro, Md. In southwestern Georgia, detailed soil temperature data are taken from Ultisols in a peanut field that was monitored for a USGS-Environmental Protection Agency cooperative study on pesticide migration. These soil temperature data range from 6 °C to 29 °C, the annual mean being 22 °C. The measurements were periodic

(about three observations a week) recorded over a 3-year interval (S.C. Cooper, written communication, 1986). Since many pedologic processes are temperature dependent, it is significant to note that, even at a depth of 114 cm, the soil temperatures in southwestern Georgia are greater than 20 °C for 6 months of the year.

Variation in precipitation and in the seasonality of precipitation is extremely important in both weathering and pedogenic development. Precipitation in the Coastal Plain of the Eastern United States ranges from 1,000 to 1,600 mm/yr (Nichols and others, 1985) (fig. 2B). Seasonality of precipitation varies from 100 percent of total precipitation as rain in southern Georgia to 90 percent as rain and 10 percent as snow in Maryland. Both total precipitation and runoff have significant spatial variability in the Coastal Plain. (Fig. 2D shows the variability of these parameters for the State of Georgia.) Figure 2B shows the variability of precipitation for the entire Coastal Plain.

Differences in the physical and chemical characteristics of well-drained Coastal Plain soils developed in similar parent materials in similar geomorphic positions appear to be related to latitudinal position. Data suggest the presence of a transition zone between North Carolina and South Carolina. Weathering and soil development appear to have proceeded at a more rapid rate south of this transition zone. Profiles of similar ages, developed in lithologically similar parent materials, are more deeply oxidized and have greater solum thicknesses in South Carolina and Georgia than do their counterparts in Virginia and Maryland. Comparison of soil temperature data from southwestern Georgia and Maryland suggests that climatic causes for these variations probably include a higher mean annual soil temperature, a longer period of time each year during which mean annual soil temperatures are above 25 °C, a higher mean summer soil temperature, and higher mean soil temperatures at greater depths. In addition, comparison of runoff and rainfall (fig. 2D) suggests a very high loss of soil moisture by evapotranspiration in the more southerly States.

#### Weathering and Pedogenesis

#### Weathering

Weathering is generally considered to be the physical disintegration and chemical alteration of rock or unconsolidated sediments at or near the Earth's surface. The exact limits on the depth to which weathering occurs and on the types of processes included in the general term "weathering" are usually arbitrarily defined for a given region. There is, however, a consensus that weathering is a collective term for Earth-surface-temperature biogeochemical and physical processes (usually at pH<7 and Eh>0) that occur as a result of the subaerial exposure of rock-forming minerals to ground water.

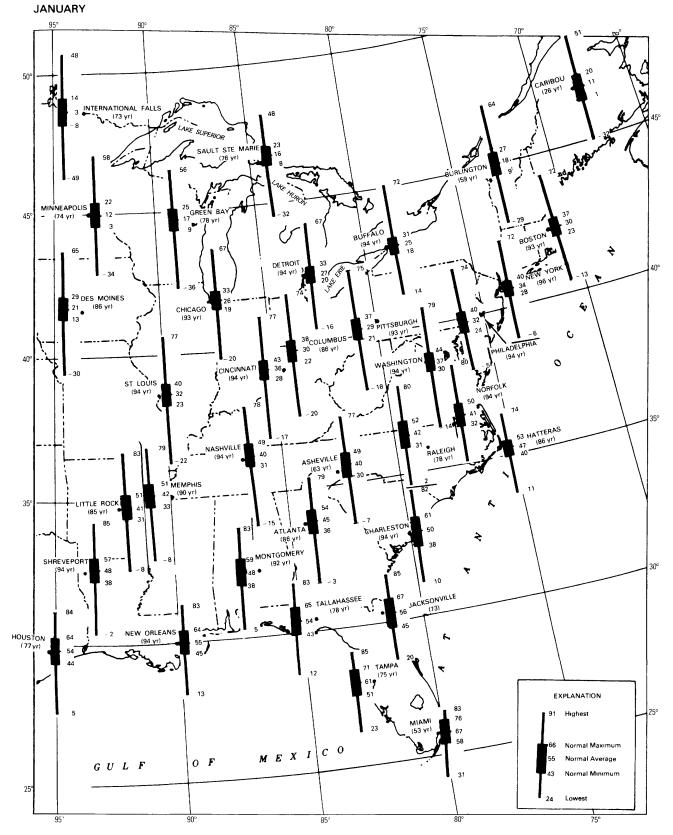
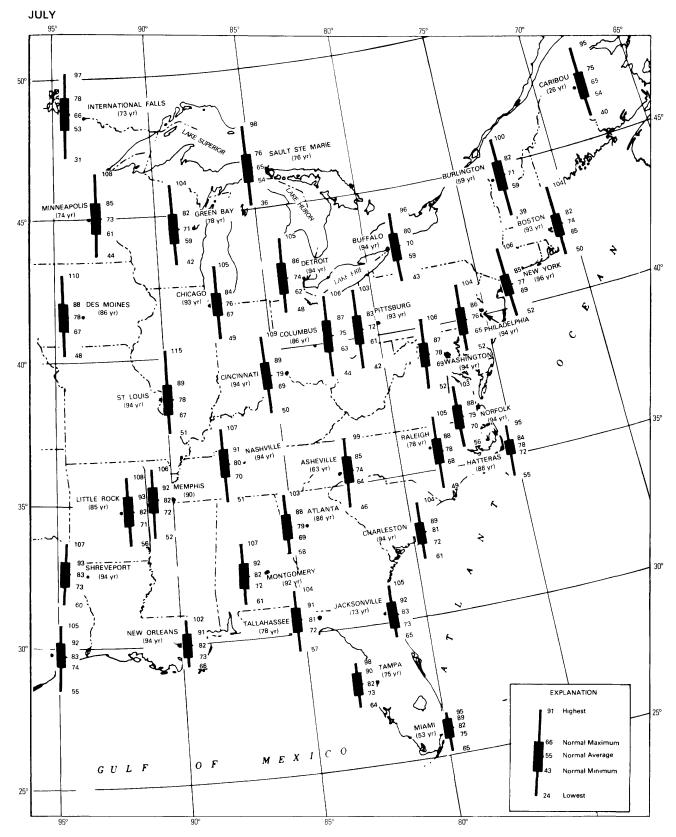


Figure 2A. Daily maximum, average, minimum, and extreme temperatures (in degrees Fahrenheit) for January and



July for the Eastern United States (from Ruffner and Bair, 1977).

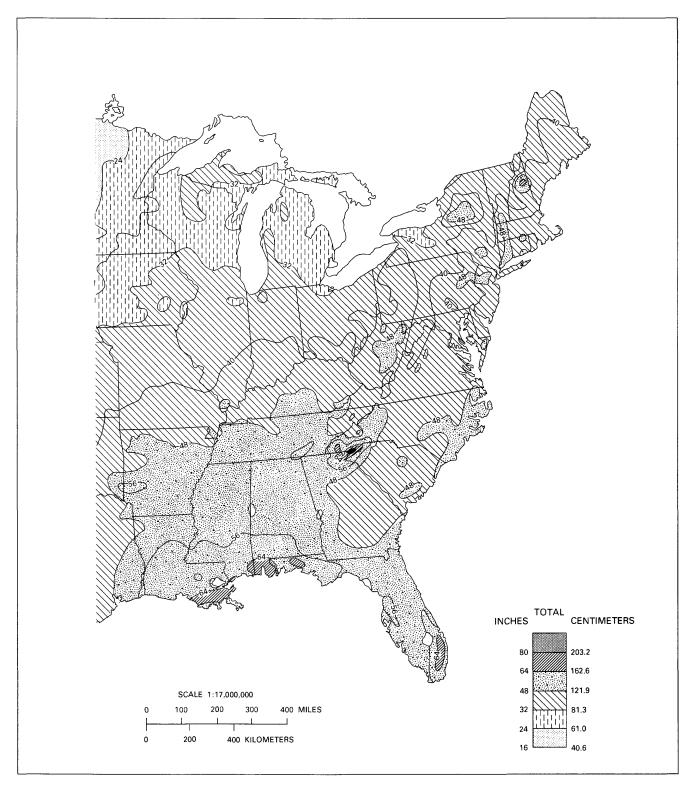


Figure 2B. Mean annual precipitation for the Eastern United States (from U.S. Geological Survey, 1970).

In the Coastal Plain of the Eastern United States, the dominant process involved in weathering is leaching or chemical dissolution by acidic, oxygenated rain and (or) ground water. This dominance of chemical processes in postdepositional alteration of sediments of the Coastal Plain of the Eastern United States (Owens and others, 1983) is the result of a humid temperate to subtropical climate in an area of relatively low relief  $(0-70 \text{ m/}100 \text{ km}^2)$ , limited local

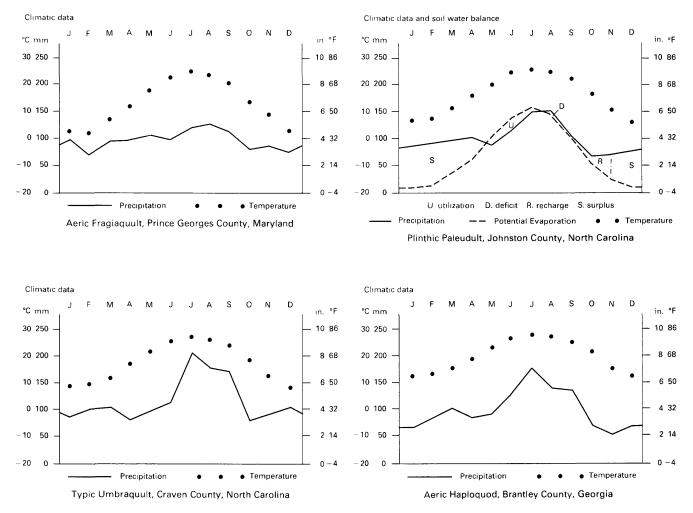


Figure 2C. Annual soil temperature and precipitation for sites in Maryland, North Carolina, and Georgia and soil water balance for a site in North Carolina (from Soil Survey Staff, 1975).

tectonics, and slow regional uplift (10–20 m/Ma). (Prowell (1988) has summarized tectonism in the Atlantic Coastal Plain region.) The rapid chemical alteration of parent material and the concomitant soil development result in a blanket of surficial material that has remnant characteristics of the original parent material and weathering characteristics that can be described and geochemically analyzed. Comparing units having similar origins but differing ages can provide a means of estimating relative ages and order-of-magnitude "absolute" ages for surficial units where other age-determining techniques are not applicable.

Owens and others (1983) and Soller (1988) have provided the only studies relating the degree of postdepositional weathering to compositional maturity and formation age. Other data are measurements of physical parameters that can be determined in the field. Many of the published and unpublished data on depth of weathering in the Coastal Plain are measurements of the depths of oxidation (Thom, 1967a, b; McCartan and others, 1984; H.W. Markewich, unpublished data, 1983-85). These data are summarized in figure 3.

#### Pedogenesis

Soil development or pedogenesis from a geologic perspective is in large part the result of dissolution of minerals in the parent material (for example, weathered rock or sediment), simultaneous formation of new minerals composed of the less soluble elements released from parent minerals, and physical rearrangement of the parent fabric and structure into soil fabric and structure. In the middle and lower Coastal Plain of the Eastern United States, soil development follows one of two distinctly different pathways, depending on parent material and local drainage. The less common pathway, occurring in very well sorted quartz sand, is toward development of a Spodosol (or of a spodic Ultisol) under conditions of low pH and high water table. The other, more common pathway in less well sorted

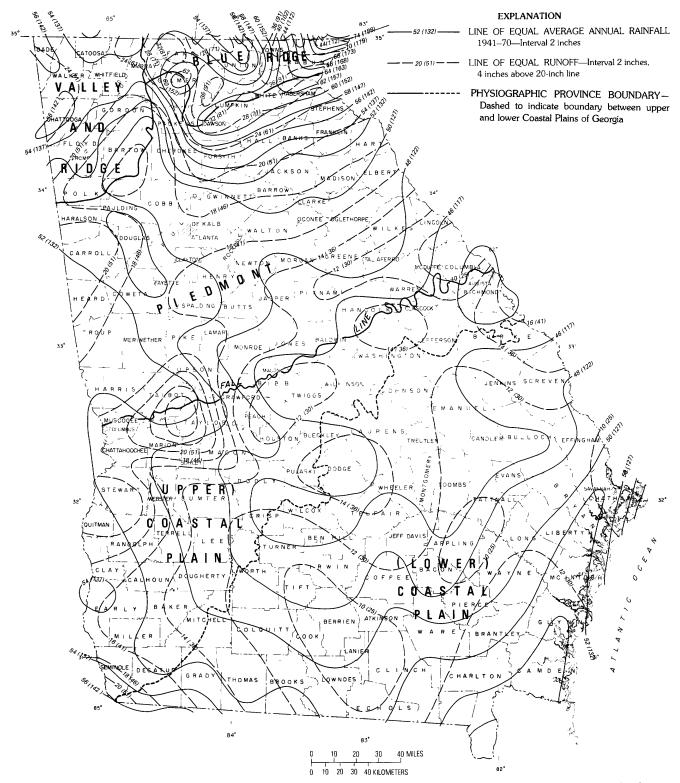
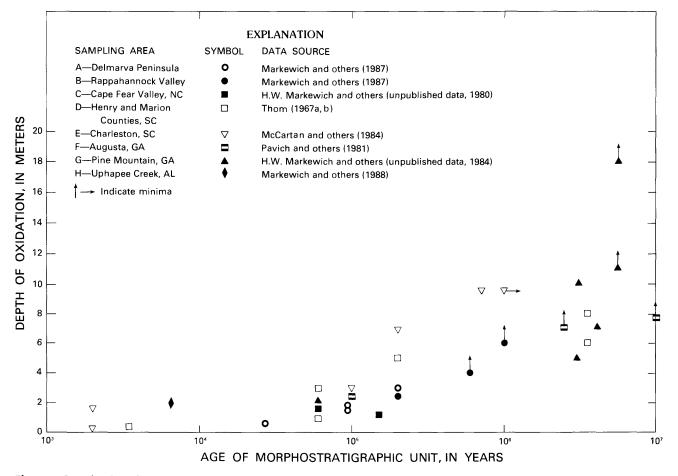


Figure 2D. Areal variation of average annual rainfall (solid lines) and runoff (dashed lines) in Georgia, 1941–70 (from Carter and Stiles, 1983). Values shown in parentheses are millimeters.

sediment of mixed mineralogy is toward an Ultisol in which a well-defined E horizon overlies an argillic B horizon that is commonly difficult to subdivide. Coastal Plain soils that exhibit argillic horizons and that have developed on constructional landforms in sediments of mixed mineralogy and poorly sorted particle-size



**Figure 3.** Depth of oxidation versus age of morphostratigraphic unit. Data are based on field exposures and drill holes. Data for sampling areas A through H are given in the appendix.

distribution are ideal for chronosequence studies. Soil development or evolution appears to progress from Inceptisol to Alfisol to Ultisol (which goes from Hapludult to Paleudult); this progression roughly corresponds to the increasing age of soil and the associated morphostratigraphic unit. Data suggest that quartzose or siliceous soils are extremely difficult to adequately describe and analyze and cannot easily be compared with soils of mixed mineralogy (Markewich and others, 1986). However, siliceous soils, which are commonly associated with marine barrier deposits, can be compared to one another and are discussed elsewhere (Markewich and others, 1986). Available published and unpublished data from argillic Coastal Plain soils developed in sediments of mixed mineralogy are summarized in figures 3 through 10. Published data used in constructing these figures are summarized in the appendix. Interpretations of the data and suggested limitations on the use of those data are discussed in "Data Comparison" on p. D12.

#### Field and Laboratory Methods

Chronosequence studies ideally should include at least three morphostratigraphic units that differ in age but have similar forms and origins. In the Coastal Plain province of the Eastern United States (fig. 1), the units most suited to chronosequence studies are alluvial terraces. There is enough similarity in terrace sediment provenances within subprovinces of the Coastal Plain that weathering and pedologic data can be compared between drainages (for example, between the Cape Fear and Savannah Rivers in fig. 1B). Morphostratigraphic features of marine origin, such as barrier-back-barrier systems, are more difficult to delineate and are spatially distributed over a much greater area than are alluvial terraces. Commonly, however, the greater the size of the feature, the greater the variation in parent material, in depth and type of weathering, and in degree and type of pedogenic development. Therefore, the number of samples needed to adequately characterize

morphostratigraphic units of marine origin is greater than the number needed to characterize those that are fluvial in origin.

Wherever possible, soil and weathering profiles should be described and sampled as one continuous exposure (trench, core, outcrop, borrow pit, and so on). If an exposed cut face of a roadcut or borrow pit is used, then at least 0.5 m of material should be removed from the face before samples are taken to ensure that conditions are similar for those pedons sampled from recently opened trenches or from core and for those that have been exposed at the surface for a considerable length of time.

If the thickness of the sola or the depth of weathering exceeds 3 m, then backhoe excavation will not be adequate to obtain a complete profile. (This situation is common for morphostratigraphic units older than 1 Ma.) Several closely spaced, undisturbed cores should be obtained to acquire a volume of sample adequate for field description and laboratory analyses.

Profiles should be described and samples taken from several different topographic positions on the landform. These positions should include the middle of the upper surface of the landform (for example, near the drainage divide) and a place near but not on the edge of the landform. Obvious poorly drained low spots or closed depressions should be avoided.

Field descriptions of soil and weathering profiles such as those presented by Markewich and others (1986, 1987a, 1988) should include the following observations:

1. Soil horizonization, including structure, texture, color, clay skins, silt coatings,  $CaCO_3$  content, mineralogy of sand-sized and coarser fractions, nodules, plinthite, pans, and mottles (see appendix for examples).

2. Position of water table, if evident.

3. Position on the landscape (interfluve, side slope, bottomland, and so on).

4. Surface modifications such as windblown sand (dunes and (or) sand sheets), periglacial features, closed depressions, and so on.

5. Depth of oxidation.

6. Layers of iron oxide, calcium carbonate, or calcium sulfate accumulation below the solum.

7. Detailed description of parent material(s), including mineralogy, fabric and foliation, and so on.

8. Estimate of the age(s) of soil and (or) parent material and a short explanation of the importance of the morphostratigraphic unit in understanding the geologic history of the area.

Laboratory analyses should include the following:

1. Particle-size distribution.

2. Clay mineralogy by X-ray diffraction.

3. Mineralogy of the heavy and light components of the very fine sand-sized fraction.

4. Bulk chemistry.

Standard laboratory soil characterization data (for example, cation exchange capacity, pH, water retention, and so on), differential thermal analysis, and trace-element analyses are not necessary for age comparisons but may be desirable for studies in weathering and soil-forming processes. Other laboratory data (see appendix) and X-ray diffraction are used in constructing figures 6, 8, 9, and 10.

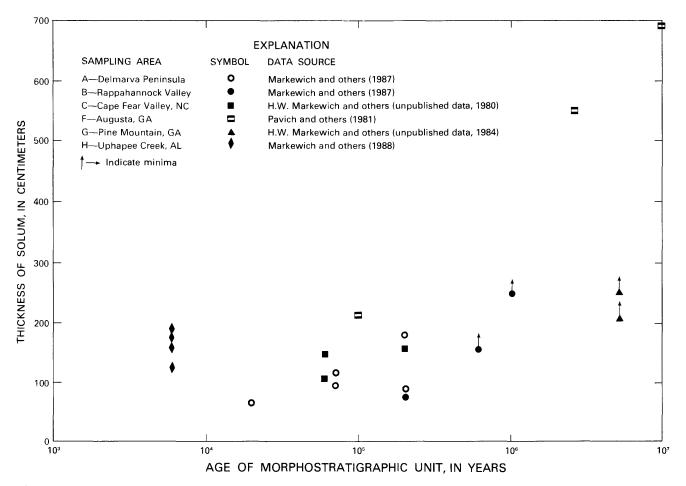
#### **DISCUSSION OF DATA**

#### **Data Comparison**

Three requirements must be met before comparing soil and weathering profile data from constructional landforms in an eroding subaerial environment. The first requirement is that, at the highest uneroded positions on a morphostratigraphic unit, the rates<sup>5</sup> of chemical weathering and soil formation are greater than the rate of erosion for time periods approaching the total residence time of the depositional unit. The second requirement is that, in similar positions on similar morphostratigraphic units, the dominant processes active in weathering and soil formation are also similar. The third requirement is that pedogenic and weathering processes are continuous through time. For example, Daniels and others (1975b) noted that a change of drainage due to headward erosion changed the dominant processes affecting the distribution of iron. Observations in many areas indicate that sediments become more weathered (for example, rubification and depth of oxidation increase) and that soils become more developed the longer the morphostratigraphic unit is exposed to subaerial alteration. There is an undefined time limit or an unidentified position in the regional landscape at which the erosion rate accelerates and removes the entire unit.

Figures 3 through 8 show that a number of processes involved in weathering and soil formation are active through time. The slopes of the plots suggest that these soils continue to alter chemically and do not reach a static condition at any period of formation. The increase of hue (or rubification) through time (fig. 7) indicates the continuous formation and accumulation of iron oxyhydroxides in the solum. Data also indicate increases in the depth of oxidation (fig. 3), in the thickness of the solum (fig. 4), in the thickness of the argillic horizon (fig. 5), and in the clay mass (grams of clay per square centimeter of solum) (fig. 6) with increasing age of the morphostratigraphic unit. These parameters provide several means of estimating the rate(s) of parent material alteration throughout the late

<sup>&</sup>lt;sup>5</sup>The rate of soil formation or erosion can be expressed in units of length-time (that is, in centimeters per year beneath the original surface) or mass/area-time (that is, mass of soil component summed through a unit area of the solum normal to the soil surface). These two parameters are related by bulk density (mass/volume):  $cm/yr \times mass/cm^3=mass/cm^2 \cdot yr$ .

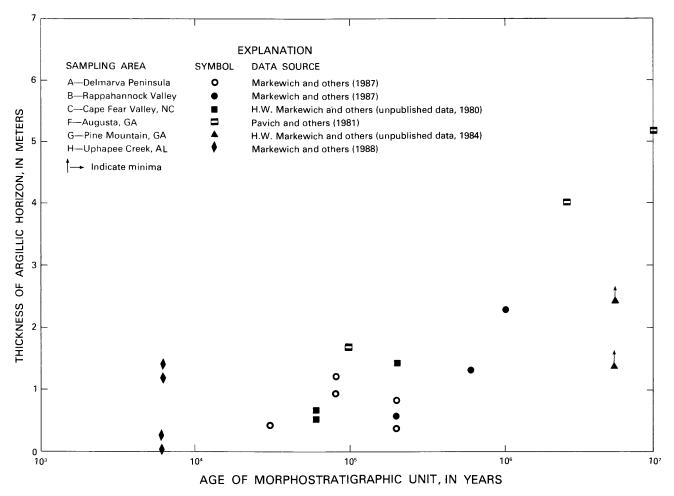


**Figure 4.** Thickness of solum versus age of unit. The solum comprises the A and B horizons of the weathering profile. Thicknesses were measured on outcrops or in backhoe excavations. Minima are indicated where the base of the B horizon was not reached in sampling. Data for sampling areas A through C and F through H are given in the appendix.

Cenozoic. The data have not been treated statistically by regression analysis because of the small number of pedons sampled and the age uncertainties. Continued investigations may provide enough data for rigorous statistical analysis. Switzer and others (1988) have discussed appropriate statistical methods.

These graphs can be considered to be only semiquantitative because of uncertainties about absolute ages and, in some cases, because of incomplete exposure of the entire weathering profile. For example, depth of oxidation values (fig. 3) are minima estimated or measured on outcrops, cores, or borings for chromas greater than four and (or) hues redder than 10YR. Where an age range is used for the age of a depositional unit or soil, the point is plotted in the middle of that age range. For example, the Joynes Neck site (area A, fig. 1*B*; A-2, appendix) may range from 60 to 125 ka (Mixon, 1985). It is plotted at 92.5 ka. The purpose of this plot is to show that the depth of oxidation increases with each order-of-magnitude change in age. As Bockheim (1980) discussed, climate also appears to have a significant effect on the depth of oxidation. A detailed comparison of the data has shown that local variations in parent material, drainage, and landscape position correlate with differences in soil and weathering profiles (Markewich and others, 1986, 1987a, 1988). Figures 9A and B show solum thickness and clay mass plotted against maximum ( $Fe_2O_3 + Al_2O_3$ )/SiO\_2 for several 200-ka units and thus show the range of values for profiles developed at different sites under different drainage conditions. The variance in these values shows that, before soil and weathering profiles can be used to estimate relative or absolute age, several sites must be compared to adequately characterize the unit. Knowledge of regional stratigraphy and local geologic setting is needed to accurately interpret the derived data.

Clay mineral data, summarized in figures 10A, B, and C, indicate that in situ formation of soil clay minerals is a dominant process in the formation of argillic horizons. The formation of clay by alteration of aluminosilicate parent minerals occurs simultaneously with illuviation. In situ formation of clay is indicated by the dominance of pedogenic 14-A hydroxyinterlayered vermiculite in the



**Figure 5.** Thickness of argillic horizon versus age of unit. Argillic horizons are B (Bt) horizons as defined by the Soil Survey Staff (1975). Data for sampling areas A through C and F through H are given in the appendix.

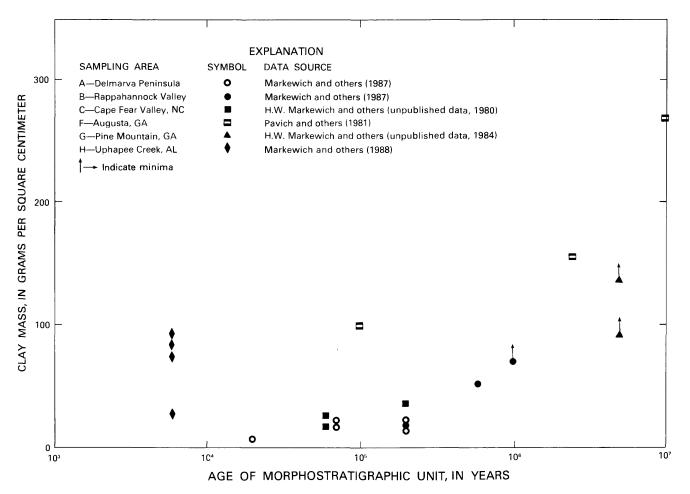
soil and in the upper part of the weathering profiles (profile A-3, fig. 10A). Mineralogy of the clay fraction changes from a more complex mixed mineralogy (kaolinite, vermiculite, and gibbsite) to a simpler, dominantly kaolinitic mineralogy through time. This transition in the mineralogy of the clay fraction is particularly evident in soils 1 Ma old or older (compare profiles B-2 and B-3, fig. 10A).

#### Weathering and Pedogenesis

Comparison of measured physical and chemical parameters of soil and weathering profiles is a useful tool in estimating the ages of morphostratigraphic units on the Coastal Plain of the Eastern United States. Comparisons are valid if data are from units that (1) are composed of similar parent materials, (2) are in similar positions in the local landscape, and (3) have developed under similar climatic conditions. The following three sections discuss some of the effects that these factors can have on the pedogenic development of Coastal Plain soils.

#### **Parent Material**

Quartz sand. – Composition of the parent material is an important component in both the rate and the type of weathering and pedogenesis. Particularly important in Coastal Plain soils is the percentage of quartz sand in the parent material and the homogeneity of sorting of the unit. For example, a thick (more than 3 m) surface unit consisting of nearly pure guartz sand can weather rapidly and have no pedogenic development other than lamellae or staining caused by iron oxyhydroxides. Weathering of extremely permeable quartz sand commonly results in Entisols (commonly Psamments or Grosspsamments) or Ultisols of low clay content developed on surfaces that are older than 1 Ma (Markewich and others, 1986; Soil Survey Staff, 1975). Commonly, soils older than 1 Ma have been mapped as Ultisols exhibiting sandy surficial horizons. These soils can be representative of the few meters at the surface of a much more deeply weathered unit (see Gamble (1965) and Markewich and others (1986) for data from soils having these characteristics).

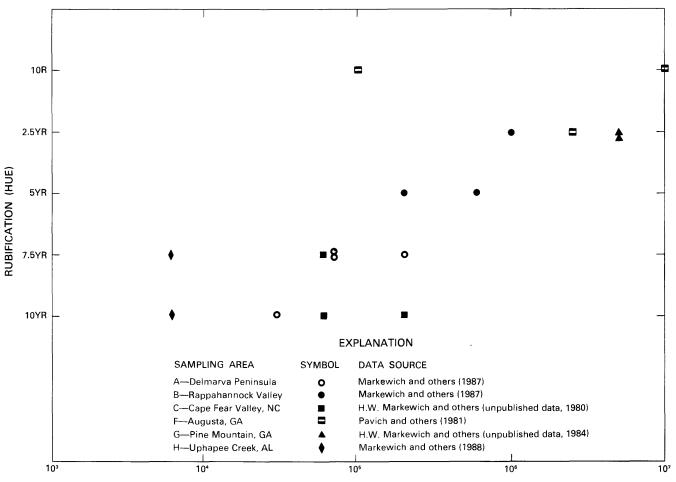


**Figure 6.** Clay mass versus age of unit. Clay mass (measured in grams of clay per square centimeter) is the product of the bulk density (measured in grams per cubic centimeter) times the percentage of clay times the thickness of the horizon from each horizon of the Bt in the solum. Minima are given where the base of the Bt was not reached during sampling. Data for sampling areas A through C and F through H are given in the appendix.

The percentage of very fine sand-sized quartz is important to the formation of silt-sized and coarse claysized quartz in the soil. Numerous articles have been written on the pedogenic origin of quartz silt (Vita-Finzi and Smalley, 1970; Pye, 1983; Nahon and Trompette, 1982; M.J. Pavich, unpublished data, 1982). There has also been some discussion in the literature on whether the formation of silt-sized quartz is an important process in the development of argillic horizons (Markewich and others, 1987a) and (or) whether the presence of significant amounts of silt- and clay-sized quartz in a profile is indicative of eolian activity (Foss and others, 1978; Soller, 1988).

Interlayered sand and clay.—Clay interlayers in marine terrace sediments commonly restrict the downward percolation of water, the result being a locally high water table and the development of Ultisols exhibiting attenuated profiles, mottled clay-rich zones, and horizons having uncommon characteristics and either diffuse or very abrupt boundaries. Spodic horizons commonly are present in the sandy epipedon above the clay lenses or beds (Markewich and others, 1987a).

*Pyrite*.—The effect of parent material composition on soil chemistry is readily apparent in the aluminum saturation of the soils developed in Holocene-age alluvium on the terraces of Uphapee Creek in east-central Alabama (Markewich and others, 1988). This saturation is apparently a direct result of "natural" acidification caused by the release of  $SO_4^{=}$  by the oxidation of pyrite, the formation of sulfuric acid, and the mobilization of aluminum from parent minerals. Flood water, shallow subsurface water, and rain water react with the pyritiferous and lignitic Tuscaloosa Formation (Cretaceous) exposed in the stream channel and along the valley walls (Markewich and others, 1988) to produce low pH solutions that increase the solubility of



AGE OF MORPHOSTRATIGRAPHIC UNIT, IN YEARS

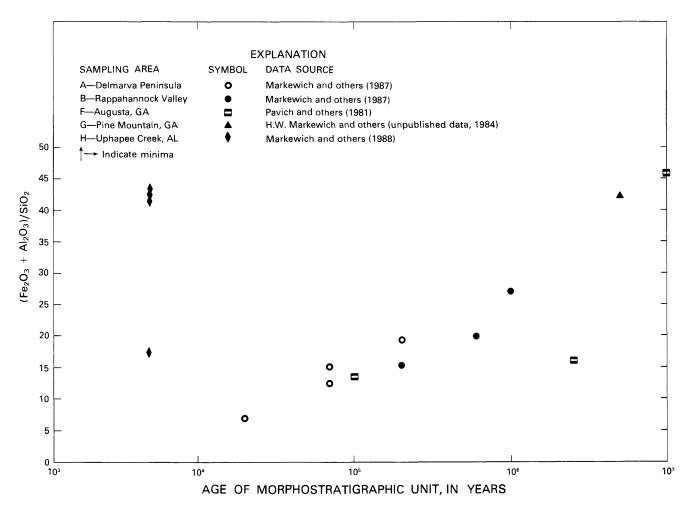
**Figure 7.** Rubification versus age of unit. Rubification is defined by the Munsell hue of the B horizon or by the reddest hue of the B horizon. Data for sampling areas A through C and F through H are given in the appendix.

aluminum. The unique chemistry of the Uphapee soils results in anomalously high  $(Fe_2O_3 + Al_2O_3)/SiO_2$  ratios (fig. 8).

Feldspar.—Weathering of feldspar is generally considered to be the dominant process by which kaolinite and gibbsite are formed in the zone of subaerial alteration. Following the work of Jackson (1965), many studies have dealt with the generation and evolution of clays and oxyhydroxides as products of pedogenic processes (Kittrick, 1986; Torrent and others, 1980). Plagioclase feldspar alteration is significant because of rapid dissolution kinetics relative to other aluminosilicates (for example, muscovite and potassium feldspar) and quartz. Silica release to solution has been studied by Holdren and Berner (1979) and White and Claassen (1979). In addition to reaction kinetics, drainage conditions appear to be a dominant factor determining the removal of dissolved silica. Silica removal is necessary for producing amorphous aluminum hydroxide or gibbsite (Kittrick, 1969).

Gibbsite is one of the three most common minerals found in clay-sized ( $<2 \mu m$ ) fractions of weathered soils in the Southeastern United States; the other two are kaolinite and hydroxyinterlayered vermiculite. Some published data are available on the stability relations of these minerals. Glenn and Nash (1964) have discussed the weathering relations between gibbsite, kaolinite, chlorite, and expansible silicate clays in the Mississippi Coastal Plain. Weaver (1975) has documented the presence of quartz coexisting with gibbsite in Brazilian soils. Karathanasis and others (1983) have provided an excellent summary of the problem of the stability relations of quartz, hydroxyinterlayered vermiculite, and gibbsite.

The presence of labile aluminosilicate minerals and drainage conditions both appear to be important controls on the formation of gibbsite. Despite evidence that gibbsite can form in less than 1 ka (Loughnan, 1969) in a well-drained environment, it has been used as an indicator of age and of climatic change for a number of Coastal Plain units (Clarke, 1971; Owens and Minard, 1979; Owens and others, 1983; Soller, 1988). Investigations of gibbsite formation indicate that it may be formed directly and rapidly by weathering of feldspar in tropical, subtropical, and temperate latitudes (Watson, 1962; Bakker, 1967; Green and Eden, 1971; Lodding, 1972). Data from these studies suggest that



**Figure 8.** Percentage of  $(Fe_2O_3+Al_2O_3)/SiO_2$  versus age of unit. This ratio is determined from the major-element chemistry of the Bt horizons or of the most clay-rich part of the B horizon. Data for sampling areas A, B, and F through H are given in the appendix.

gibbsite formation in soils is specifically related to the mineralogy of the parent material and to local drainage conditions and becomes relatively less abundant in soils as weathering proceeds and clay phases are produced.

Heavy minerals.—Owens and others (1983) and Soller (1988) have published the only available data on using heavy minerals to estimate relative ages of deposits in the Coastal Plain. Both used heavy mineral data in conjunction with the clay mineralogy of deposits to determine if the weathering profiles developed on units were adjusted to the ages of those units. The conclusion of both papers was that heavy mineral data could be used to establish relative ages if care were taken to compare deposits of similar provenance and if other mineralogical data were available. Sudom and Arnaud (1971) provided a general discussion of the use of quartz, zirconium, and titanium as indices in pedological studies. The reader is referred to that paper and to papers by Owens and others (1983) and Soller (1988) for a more complete review of the method and its reliability.

#### **Geomorphic Position**

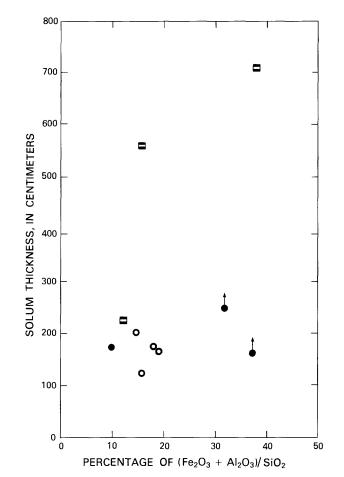
Edge effect.-Variations in weathering and pedogenic development dependent on geomorphic position were discussed by Daniels and Gamble (1967). To emphasize the importance of the "edge effect" in pedogenic development on alluvial and marine terraces, they presented data from pedons developed in different positions on the same geomorphic surface. Pedons developed near an erosional "edge," or on an original edge slope of a constructional landform, are thicker than pedons developed near the center of the terrace back-barrier flat or on the broad, flat barrier ridge; pedons situated on or near such an edge are also oxidized to greater depths. Colman (1983) showed the relation of terrace steps and risers to colluvial sediments generated during progressive changes in the morphology of terraces along the Rappahannock River in southeastern Virginia. The older the surface, the more dissected and modified the original surface and the greater the possibility of composite surficial units. For example, pedons on the inner edge of a terrace are commonly developed on parent material that is a combination of colluvium from the next higher terrace and the subjacent alluvial or marine sediments. The soils developed on these deposits are not representative of the soils developed on the terrace itself.

Markewich and others (1986) used the edge effect hypothesis to explain the differences between the sola thicknesses and chemical properties of the soils analyzed in their profiles and those described by Thom (1967a) from the same morphostratigraphic units in the Coastal Plain of northeastern South Carolina. Thom described pedons associated with the edges of marine barriers, whereas Markewich and others described pedons from the broad, flat upper surfaces of the same barriers. Results from the two studies are not directly comparable, but detailed micromorphological analyses and clay mineralogical analyses resulted in the same relative age distribution for both studies. (Isotopic age determinations were available to Markewich and others, who did their fieldwork in the early 1980's, but not to Thom, who published in 1967.)

Geomorphic position is also important in soil chemistry. Well-drained profiles are necessary to adequately compare  $(Fe_2O_3 + Al_2O_3)/SiO_2$  data for relative age determinations. Soils over shallow water tables in the Coastal Plain contain less total iron and less iron extractable by oxalate, dithionite, and HCl than do soils above deep water tables. Therefore, soils nearer drainages are considered to experience oxidizing conditions almost continuously and to have lost relatively little iron. By comparison, soils nearer the centers of interstream divides experience periodic saturation and reducing conditions that cause removal of soluble ferrous iron (Daniels and others, 1975a).

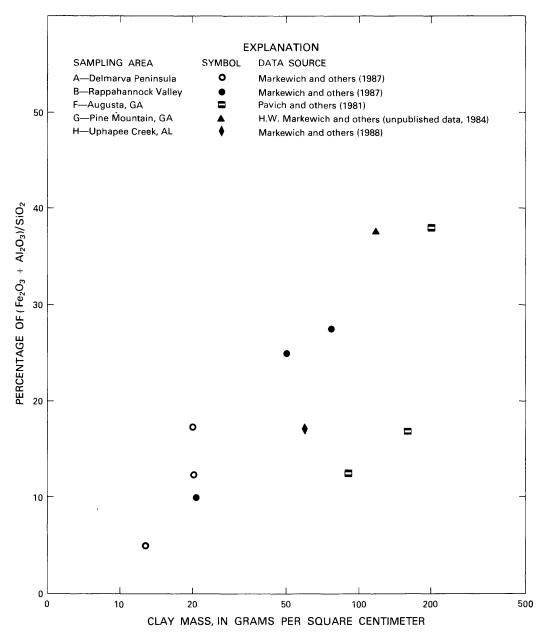
Closed depressions. - As mentioned previously, closed depression soils, such as those developed in Carolina bays, commonly have been attenuated by high water tables and have spodic horizons (humates) developed near the base of the solum or in the weathered parent material. Parent material beneath these organic soils is commonly so extensively leached of iron that all red-yellow color has been removed. Few data are available on the chemistry of spodic horizons (humates) or on the conditions necessary for their formation in subtropical and tropical environments. Schnitzer (1977) has determined the composition of some humic substances in spodic horizons, and Leenheer (1980) has discussed the conditions necessary for the existence of spodic horizons in the alluvial terrace soils of the Amazon Basin, as DeConinck (1980) did for the Spodosols in general.

Spodic horizons in the Coastal Plain of the United States have been studied by Malcolm (1964), Swanson and Palacas (1965), Thom (1967b), Holzhey and others (1975), Daniels and others (1975b, 1976), and Markewich and others (1986). However, none of these studies has looked in detail at the processes involved in the development of spodic horizons (humates) or at the length of time necessary



**Figure 9A.** Thickness of solum versus maximum percentage of  $(Fe_2O_3 + Al_2O_3)/SiO_2$  for several 10-ka to 10-Ma units. Thickness of solum and major-element ratio are explained in figures 4 and 8, respectively. Open circles, Delmarva Peninsula (sampling area A) (Markewich and others, 1987a); solid circles, Rappahannock Valley (sampling area B) (Markewich and others, 1987a); open block, Augusta, Ga. (sampling area F) (Pavich and others, 1981). Arrows indicate minima. Data for sampling areas A, B, and F and ages of specific sites are given in the appendix.

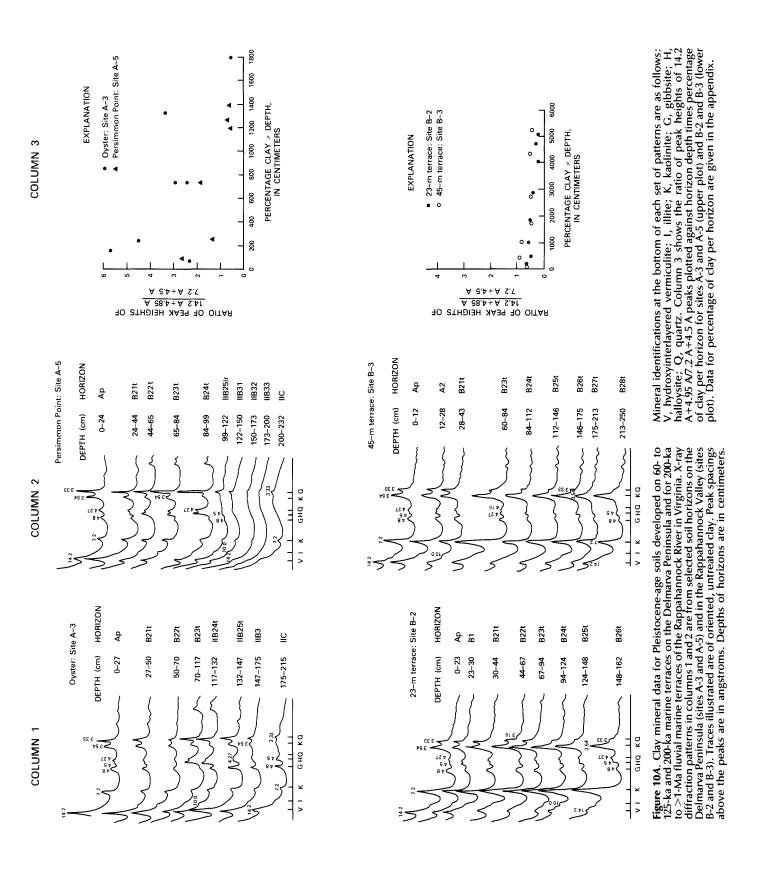
for the formation of a spodic horizon. The chemical signatures of spodic horizons are different from those of the adjacent mineral horizons. Generally, they are high in base-soluble organic material (humic acids) and insoluble organics (humin). In exceptional cases, they are enriched in metals such as  $Al^{+3}$  and  $Fe^{+3}$ , complexed with organics. Because of the unusual chemistry associated with spodic horizons and because of the attenuated weathering and soil profiles associated with soils affected by high water tables, we do not recommend spodic soils for chronosequence studies or other comparative studies. Data from soils and weathered parent material associated with these depressions have not yet been shown to be useful in age estimations or comparisons.

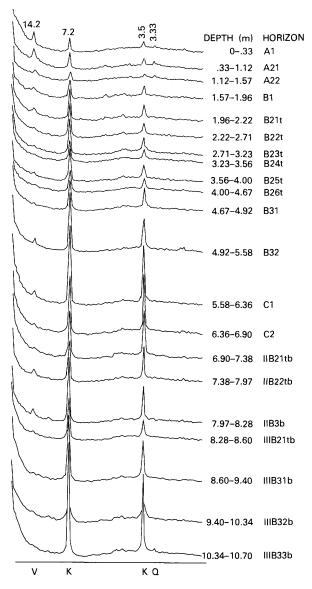


**Figure 9B.** Clay mass versus maximum percentage of  $(Fe_2O_3 + Al_2O_3)/SiO_2$  for several 5-ka to 10-Ma units. Log scale. Clay mass and major-element ratio are explained in figures 6 and 8, respectively. Data for sampling areas A, B, and F through H and ages of specific sites are given in the appendix.

#### Climate

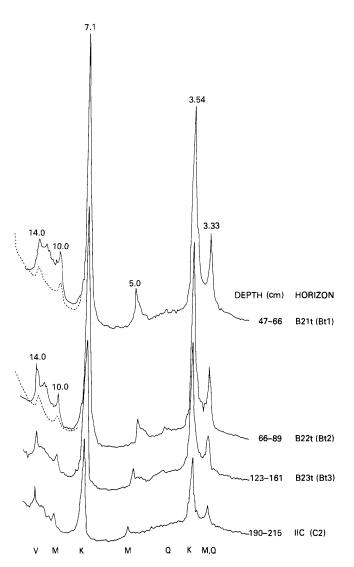
Latitudinal differences.—Only preliminary data are available on the differences in the degree and type of weathering and soil development in the Middle Atlantic Coastal Plain versus those in the Coastal Plain of the Southeastern United States. Figure 3 shows a systematic difference in the depth of oxidation of sediments in the Charleston area of South Carolina (area E, fig. 1B) (McCartan and others, 1984) when they are compared with units of similar age in the Coastal Plain of Virginia and North Carolina (areas A, B, and C, fig. 1B). Unpublished depth of oxidation data from Pliocene- and Pleistocene-age sediments in Georgia (H.W. Markewich, unpublished data, 1984–86) show depths similar to or greater than those reported from the Charleston area. Although the density of data is not adequate to construct a line or transition zone between the more intense weathering of the South Carolina and Georgia Coastal Plain and the less intense weathering of the Virginia Coastal Plain, weathering appears to be more intense in the Piedmont and the Coastal Plain of South Carolina, Georgia, and eastern Alabama. The Coastal Plain of Georgia has mean annual temperatures of 15 °C to 16 °C





**Figure 10B.** Clay mineral data for a Pliocene-age soil from Augusta, Ga. X-ray diffraction data (Pavich and others, 1981) are taken from a topographically high remnant of Pliocene colluvium overlying earlier Tertiary sediment from the inner Coastal Plain near the Savannah River (site F-3, appendix). Traces illustrated are of oriented, untreated clay. Peak spacings above the peaks are in angstroms. Depths of horizons are in meters. Mineral identifications at the bottom of each set of patterns are as follows: V, hydroxyinterlayered vermiculite; K, kaolinite; Q, quartz.

and mean annual precipitation of around 1,200 mm. It is a subprovince of the area outlined on figure 1A as having low-activity clay (LAC) soils,<sup>6</sup> which make up as much as



**Figure 10C.** Clay mineral data for a Holocene-age soil developed in the Alabama Coastal Plain. X-ray diffraction patterns of magnesium-saturated and glycol-solvated (magnesium-saturated) clay (dotted line) are from site H-3 (appendix). Peak spacings above the peaks are in angstroms. Depths of horizons are in centimeters. Mineral identifications at the bottom of each set of patterns are as follows: V, vermiculite; M, muscovite; K, kaolinite; Q, quartz.

65 percent of the region's soils. According to L.P. Wilding (written communication, 1986):

Genetically, the predominance of LAC is important because it reflects specific parent materials from which the soils formed or an advanced state of weathering.

The recognition and eventual delineation of the subprovince of intense weathering within the LAC soil province are essential for accurate comparison of soil and weathering profile data. As Nichols and others (1985) stated, the greatest concentration (of LAC soils) occurs above 29 m altitude. In the Carolinas, this altitude is approximately coincident with the landward limit of the 800-ka to 1-Ma marine terraces (Dubar and others, 1980; McCartan and others, 1984; Owens, 1989; Soller, 1988).

<sup>&</sup>lt;sup>6</sup>Cation exchange capacity is less than 16 meq/100 g clay (determined by  $NH_4OAc$  at pH 7) or an effective value of less than 12 meq/100 g clay (determined as the sum of exchangeable bases plus KCl extractable Al).

Data from McCartan and others (1984) and fieldwork done by D.C. Prowell (unpublished data, 1981–86) and H.W. Markewich (unpublished data, 1981–84) suggest that these LAC soils are thicker and more intensely weathered than non-LAC soils and that they occur on morphostratigraphic units as young as 200 ka in the Coastal Plain of South Carolina and southeastern Georgia. (Although most of the included data are from the tropics, we refer the reader to a Soil Science Society of America (1986) report.)

Although they are not discussed in detail in this paper, weathering profiles developed on sediments no younger than early Pliocene in age in the southeastern Atlantic and eastern Gulf Coast sections of the Coastal Plain of the Eastern United States are commonly weathered to depths of greater than 15 m and have 1- to 5-m-thick sandy surface horizons and sola thicknesses of 7 to 10 m (H.W. Markewich, unpublished data, 1980-85). These profiles are associated with constructional landforms such as marine barriers and alluvial fans or with erosional surfaces on sandy sediments that have been stable for several million years. The origin of these sandy surficial horizons in Atlantic Coastal Plain soils was studied by Gamble (1965) and Gamble and others (1970). Recently, MacVicar and others (1985) studied the origin of similar sandy surficial layers in soil profiles developed on the coast of Natal, West Africa. Studies in both the United States and West Africa concluded that there are no significant differences between the composition, grain size, or origin of the sand that forms the surficial horizons and those of the sand in the underlying argillic horizons and weathered parent material. The uniformity of the sand and the transitional contact between surficial and subjacent horizons suggest that the surficial horizons result from eluviation and chemical dissolution and are not the result of more recent eolian or fluvial sedimentation. The fact that comparable profiles do not constitute a significant component of Coastal Plain soils north of southeastern Virginia can be interpreted as another indicator of more intense weathering and (or) greater age in the Coastal Plain of the Southeastern States.

Precipitation and prevailing winds.-Large dune fields and expansive sand sheets suggest that, at least through the late Quaternary and possibly from the Pliocene into the middle Holocene, the wet-temperate to subtropical climatic regimes of the Middle Atlantic and Southeastern States were interrupted by periods of decreased runoff and high winds (Veatch and Stephenson, 1911; Pickering and Jones, 1974; Thames, 1982; Owens and Denny, 1979). Detailed mapping of these dune fields and sand sheets in Georgia (H.W. Markewich, unpublished data, 1986) and on the Delmarva Peninsula of Delaware and Maryland (Owens and Denny, 1979) suggests that there have been several periods of dune development and that individual dune fields and adjacent sand sheets can extend several miles from their source areas. Thus, some of the sand incorporated in the near-surface horizons of soils developed in Coastal Plain sediments may be eolian in origin, and an overprint of characteristics common to more arid climates may be incorporated into the soil and weathering profiles of the middle Atlantic and southeastern Coastal Plain.

#### Soil Chemistry and Mineralogy

To date, the most reliable chemical parameter to use as an indicator of soil age is  $(Fe_2O_3 + Al_2O_3)/SiO_2$ . In general, both dithionite-extractable and iron and total iron increase with soil age. Other studies have shown an increase of hematite and redness with soil age and an association between redness and hematite in the fine-earth fraction (Davey and others, 1975; Torrent and others, 1980; Arduino and others, 1986). Although our data show a trend of increasing redness with soil age, we do not yet have sufficient data to substantiate an increase in hematite content correlated with an increase in redness or soil age. X-ray diffraction data do not show significant amounts of hematite. Goethite is the dominant iron oxyhydroxide in the clay-sized fraction of the southeastern Coastal Plain.

Clay mineral data may also help in differentiating soils of different ages if the soil parent materials are of the same provenance. Figure 10A shows a plot of clay peak ratios for 60- to 125-ka and 200-ka marine terraces on the Delmarva Peninsula and for 200-ka to >1-Ma fluvial marine terraces of the Rappahannock River in Virginia (Markewich and others, 1987a). Figure 10B shows a plot from a Georgia Coastal Plain soil considered to be no younger than early Pliocene in age (Pavich and others, 1981). With increasing age, the percentage of kaolinite increases, whereas the percentages of vermiculite and gibbsite decrease. Since provenance and climate vary significantly from region to region, clay minerals are probably of limited use in making age correlations across major latitudinal, parent material, or topographic boundaries. For example, Holocene terraces from Alabama (fig. 10C) show very high percentages of kaolinite in the parent material and soil clay fractions, a reflection of the different provenance for the soil parent material in Delmarva and Alabama.

#### CONCLUSIONS

It is possible to estimate order-of-magnitude ages (10 ka versus 100 ka versus 1 Ma) of morphostratigraphic units in the Coastal Plain of the Eastern United States on the basis of their degrees of weathering and soil development.

Parent material, relief (topography and geomorphic position), and time are the most important controls on weathering and soil development within a given climatic regime.

The most reliable indicators of soil age are the thickness of the solum, the thickness of the argillic horizon, rubification, clay mass, and  $(Fe_2O_3 + Al_2O_3)/SiO_2$ . This

oxide ratio is particularly useful in differentiating between soils that range in age from about 200 to 800 ka, although data are not sufficient to determine which parameters are reliable determinations of soil age within this age range.

Depth of oxidation is a reliable indicator of soil age if only the best-drained sites are compared; commonly, these sites are located near but not on the eroded boundaries or primary sloping parts of the landform (that is, the edge of an alluvial terrace nearest the present channel or the side slope of a marine barrier).

There is an evolution of Coastal Plain soils from Inceptisols to Alfisols to Ultisols (Hapludults to Paleudults). Inceptisols appear to be as young as Holocene and no older than a few tens of thousands of years. Hapludults are associated with a wide variety of ages from a few tens of thousands of years to several hundred thousand years. Paleudults are associated with morphostratigraphic units that are older than 800 ka. (Data are not sufficient to differentiate soils in the 200- to 800-ka range.)

Most soils that are older than 800 ka and that have a parent material greater than 80 percent quartz sand have bisequal profiles and sola thicknesses greater than 3 m.

On similar parent materials of the same age under different climates in Virginia and Georgia, there are differences in the depths and types of weathering and development of soils. These differences apparently are directly related to climate but are manifested as differences in clay mineralogy and the mineralogy of the clay-sized fraction, in the depth of oxidation, in the pattern of iron segregation, in horizonization, and in the thickness of the solum. Identification of these differences is essential in comparing soil and weathering profiles in the middle Atlantic and southeastern sections of the Atlantic Coastal Plain.

#### **REFERENCES CITED**

- Arduino, E., Barberis, E., Marsan, F.A., Zanini, E., and Franchini, M., 1986, Iron oxides and clay minerals within profiles as indicators of soil age in northern Italy: Geoderma, v. 37, p. 45-55.
- Bakker, J.P., 1967, Weathering of granites in different climates, particularly in Europe, *in* Macar, P., ed., L'evolution des versants: Liege, Belgium, Universite de Liege et Academie Royale de Belgique, p. 51–68.
- Birkeland, P.W., Burke, R.M., and Shroba, R.R., 1987, Holocene and alpine soils in gneissic cirque deposits, Colorado Front Range: U.S. Geological Survey Bulletin 1590–E, 21 p.
- Blackwelder, B.W., and Ward, L.W., 1979, Stratigraphic revision of the Pliocene deposits of North and South Carolina: South Carolina Division of Geology Geologic Notes, v. 23, no. 1, p. 33–49.
- Bockheim, J.G., 1980, Solution and use of chronofunctions in studying soil development: Geoderma, v. 24, p. 71–85.
- Carter, R.F., and Stiles, H.R., 1983. Average annual rainfall and runoff in Georgia, 1941–70–Hydrologic Atlas 9: Atlanta, Georgia Department of Natural Resources, 1 pl.

- Clarke, O.M., Jr., 1971, Gibbsite in Coastal Plain soils, southeastern United States: Southeastern Geology, v. 13, p. 77-90.
- Colman, S.M., 1983, Progressive changes in the morphology of fluvial terraces and scarps along the Rappahannock River, Virginia: Earth Surface Processes and Landforms, v. 8, p. 201–212.
- Cronin, T.M., and Hazel, J.E., 1980, Ostracode biostratigraphy of Pliocene and Pleistocene deposits of the Cape Fear Arch region, North and South Carolina: U.S. Geological Survey Professional Paper 1125–B, 25 p.
- Cronin, T.M., Bybell, L.M., Poore, R.Z., Blackwelder, B.W., Liddicoat, J.C., and Hazel, J.E., 1984, Age and correlation of emerged Pliocene and Pleistocene deposits, U.S. Atlantic Coastal Plain: Palaeogeography, Palaeoclimatology, Palaeoecology, v. 47, p. 21–51.
- Daniels, R.B., and Gamble, E.E., 1967, The edge effect in some Ultisols in the North Carolina Coastal Plain: Geoderma, v. 1, p. 117–124.
- Daniels, R.B., Gamble, E.E., and Wheeler, W.H., 1971, Stability of Coastal Plain surfaces: Southeastern Geology, v. 13, p. 61–75.
- Daniels, R.B., Gamble, E.E., Buol, S.W., and Bailey, H.H., 1975a, Free iron sources in an Aquult-Udult sequence from North Carolina: Soil Science Society of America Proceedings, v. 39, p. 335–340.
- Daniels, R.B., Gamble, E.E., and Holzhey, C.S., 1975b, Thick Bh horizons in the North Carolina Coastal Plain, I, Morphology and relation to texture and soil ground water: Soil Science Society of America Proceedings, v. 39, p. 1177–1181.
- Daniels, R.B., Gamble, E.E., and Wheeler, W.H., 1978, Age of soil landscapes in the Coastal Plain of North Carolina: Soil Science Society of America Journal, v. 42, no. 1, p. 98–105.
- Davey, B.G., Russell, J.D., and Wilson, M.J., 1975, Iron oxide and clay minerals and their relation to colours of red and yellow podzolic soils near Sydney, Australia: Geoderma, v. 14, p. 125–138.
- DeConinck, F., 1980, Major mechanisms in the formation of spodic horizons: Geoderma, v. 24, p. 101-124.
- DuBar, J.R., DuBar, S.S., Ward, L.W., and Blackwelder, B.W., 1980, Cenozoic biostratigraphy of the Carolina outer Coastal Plain, with contributions by W.H. Abbott and P.F. Huddlestun: Geological Society of America Guidebook, Field Trip 9, 236 p.
- Foss, J.E., Fanning, D.S., Miller, F.P., and Wagner, D.P., 1978, Loess deposits of the eastern shore of Maryland: Soil Science Society of America Journal, v. 42, p. 329–344.
- Gamble, E.E., 1965, Origin and morphogenetic relations of sandy surficial horizons of upper Coastal Plain soils of North Carolina: Raleigh, North Carolina State University, unpublished Ph.D. dissertation, 254 p.
- Gamble, E.E., Daniels, R.B., and McCracken, R.J., 1970, A2 horizons of Coastal Plain soils, pedogenic or geologic origin: Southeastern Geology, v. 11, p. 137–152.
- Glenn, R.C., and Nash, V.E., 1964, Weathering relationships between gibbsite, kaolinite, chlorite, and expansible layer silicates in selected soils from the lower Mississippi Coastal Plain, *in* Clays and clay minerals, proceedings from the 12th National Conference on Clays and Clay Minerals: Pergamon Monograph 19, Earth Science Series, p. 529–548.

- Green, C.P., and Eden, M.J., 1971, Gibbsite in the weathered Dartmoor Granite: Geoderma, v. 6, p. 315–317.
- Hack, J.T., 1982, Physiographic divisions and differential uplift in the Piedmont and Blue Ridge: U.S. Geological Survey Professional Paper 1265, 49 p., 29 figs., 2 tables.
- Harden, J.W., 1982, A quantitative index of soil development from field descriptions: Examples from a chronosequence in central California: Geoderma, v. 28, p. 1–28.

——1987, Soils developed in granitic alluvium near Merced, California: U.S. Geological Survey Bulletin 1590–A, 65 p.

- Harden, J.W., Sarna-Wojcicki, A.M., and Dembroff, G.R., 1986, Soils developed on coastal and fluvial terraces near Ventura, California: U.S. Geological Survey Bulletin 1590– B, 34 p.
- Hazel, J.E., 1983, Age and correlation of the Yorktown (Pliocene) and Croatoan (Pliocene and Pleistocene) formations at the Lee Creek, North Carolina, open pit mine, *in* Ray, C.E., ed., Geology and paleontology of the Lee Creek Mine, North Carolina, I: Smithsonian Contributions to Paleobiology, no. 53, p. 81–199.
- Holdren, G.R., and Berner, R.A., 1979, Mechanism of feldspar weathering, I, Experimental studies: Geochimica et Cosmochimica Acta, v. 43, p. 1161–1171.
- Holzhey, C.S., Daniels, R.B., and Gamble, E.E., 1975, Thick Bh horizons in the North Carolina Coastal Plain, II, Physical and chemical properties and rates of organic additions from surface sources: Soil Science Society of America Proceedings, v. 39, p. 1182–1187.
- Jackson, M.L., 1965, Clay transformations in soil genesis during the Quaternary: Soil Science, v. 79, no. 1, p. 15–22.
- Jenny, H., 1941, Factors of soil formation: New York, McGraw-Hill, 281 p.
- Karathanasis, A.D., Adams, F., and Hajek, B.F., 1983, Stability relationships in kaolinite, gibbsite, and Al-hydroxyinterlayered vermiculite soil systems: Soil Science Society of America Journal, v. 47, p. 1247–1251.
- Kittrick, J.A., 1986, ed., Soil mineral weathering: New York, Van Nostrand Reinhold, 271 p.

——1969, Soil minerals in the Âl<sub>2</sub>O<sub>3</sub>-SiO<sub>2</sub>-H<sub>2</sub>O system and a theory of their formation: Clays and Clay Minerals, v. 17, p. 157-167.

- Leenheer, J.A., 1980, Origin and nature of humic substances in the waters of the Amazon River basin: Acta Amazonica, v. 10, no. 3, p. 513–526.
- Lodding, W., 1972, Conditions for direct formation of gibbsite from K-feldspar-Discussion: American Mineralogist, v. 57, p. 292-294.
- Loughnan, F.C., 1969, Chemical weathering of the silicate minerals: New York, American Elsevier, 154 p.
- MacVicar, C.N., Hutson, J.L., and Fitzpatrick, R.W., 1985, Soil formation in the coast aeolianites and sands of Natal: Journal of Soil Science, v. 36, p. 373–387.
- Malcolm, R.L., 1964, Mobile soil organic matter and its interpretations with clay minerals and sesquioxides: Raleigh, North Carolina State University, unpublished Ph.D. dissertation, 148 p.
- Markewich, H.W., 1985, Geomorphic evidence for Pliocene-Pleistocene uplift in the area of the Cape Fear Arch, North Carolina, *in* Morisawa, M., and Hack, J.T., eds., Tectonic geomorphology: Boston, Allen and Unwin, p. 279–298.
- Markewich, H.W., and Christopher, R.A., 1982, Pleistocene(?) and Holocene fluvial history of Uphapee Creek, Macon County, Alabama: U.S. Geological Survey Bulletin 1522, 16 p.
- Markewich, H.W., Pavich, M.J., Mausbach, M.J., Stuckey, B.N., Johnson, R.G., and Gonzalez, V.M., 1986, Soil

development and its relation to the ages of morphostratigraphic units in Horry County, South Carolina: U.S. Geological Survey Bulletin 1589–B, 61 p.

- Markewich, H.W., Pavich, M.J., Mausbach, M.J., Hall, R.L., Johnson, R.G., and Hearn, P.P., 1987a, Age relationship of soils to geology on the Coastal Plain of Maryland and Virginia: U.S. Geological Survey Bulletin 1589–A, 34 p.
- Markewich, H.W., Lynn, W., Pavich, M.J., and Thomas, G., 1987b, Charcteristics of soils developed in the Pine Mountain area of the Piedmont province of Georgia (Soil Science Society of America field trip, Dec. 1987): U.S. Geological Survey Open-File Report 87–645, 95 p.
- Markewich, H.W., Lynn, W.L., Pavich, M.J., Johnson, R.G., and Meetz, J., 1988, Analyses of four Inceptisols of Holocene age, east-central Alabama: U.S. Geological Survey Bulletin 1589–C, 29 p.
- McCartan, L., Owens, J.P., Blackwelder, B.W., Szabo, B.J., Belknap, D.F., Kriausakul, N., Mitterer, R.M., and Wehmiller, J.F., 1982, Comparison of amino acid racemization geochronometry with lithostratigraphy, uranium series coral dating, and magnetostratigraphy in the Atlantic Coastal Plain of the southeastern United States: Quaternary Research, v. 18, p. 337–359.
- McCartan, L., Lemon, E.M., Jr., and Weems, R.E., 1984, Geologic map of the area between Charleston and Orangeburg, South Carolina: U.S. Geological Survey Miscellaneous Investigations Map I–1472, scale 1:250,000.
- McFadden, L.D., and Weldon, R.J., II, 1987, Rates and processes of soil development in Quaternary terraces of Cajon Pass, California: Geological Society of America Bulletin, v. 98, p. 280-293.
- Miller, B.J., in press, Pedology, *in* Autin, W.J., ed., Quaternary geology of the lower Mississippi Valley, *in* Morrison, R.B., ed., Quaternary non-glacial geology of the conterminous United States: Boulder, Colo., Geological Society of America, Decade of North American Geology, v. K-2, ch. 13, p. 42-56.
- Miller, F.P., 1974, Soil temperatures in Maryland: University of Maryland Department of Agronomy Soil Survey Series 6, 14 p.
- Mixon, R.B., 1985, Stratigraphic and geomorphic framework of uppermost Cenozoic deposits in the southern Delmarva Peninsula, Virginia and Maryland: U.S. Geological Survey Professional Paper 1067–G, 53 p.
- Mixon, R.B., Szabo, B.J., and Owens, J.P., 1982, Evaluation of uranium-series dating of mollusks and corals and age of Pleistocene deposits, Chesapeake Bay area, Virginia and Maryland: U.S. Geological Survey Professional Paper 1067-E, 18 p.
- Mixon, R.B., Berquist, C.R., Jr., Newell, W.L., and Johnson, G.H., 1989, Geologic map of the Coastal Plain and adjacent parts of the Piedmont, Virginia, with generalized geologic cross sections by R.B. Mixon, D.S. Powars, J.S. Schindler, and E.K. Rader: U.S. Geological Survey Miscellaneous Investigations Map I-2033, 2 pls., scale 1:250,000.
- Muhs, D.R., 1982, A soil chronosequence on Quaternary marine terraces, San Clemente Island, California: Geoderma, v. 28, p. 257–283.
- Nahon, D., and Trompette, R., 1982, Origin of siltstones: Glacial grinding vs. weathering: Sedimentology, v. 29, p. 25–35.
- Nichols, J.D., Wilding, L.P., and Pettry, D.E., 1985, Low activity clay soils of the United States, *in* Eswaren, H., ed., Properties, classification and management of low activity Ultisols and Alfisols: Soil Management Support Services Technical Monograph 14, p. 31–36.

- Nikiforoff, C.C., 1949, Weathering and soil evolution: Soil Science, v. 67, p. 219–230.
- Owens, J.P., 1989, Geology of Cape Fear area, Florence 2° and northern half of Georgetown 2° quadrangles, North and South Carolina: U.S. Geological Survey Miscellaneous Field Studies Map MF–1498–A, scale 1:250,000.
- Owens, J.P., and Denny, C.S., 1979, Upper Cenozoic deposits of the central Delmarva peninsula, Maryland and Delaware: U.S. Geological Survey Professional Paper 1067–A, 28 p.
- Owens, J.P., and Minard, J.P., 1979, Upper Cenozoic sediments of the lower Delaware valley and the northern Delmarva Peninsula, New Jersey, Pennsylvania, Delaware, and Maryland: U.S. Geological Survey Professional Paper 1067–D, 47 p.
- Owens, J.P., Hess, M.M., Denny, C.S., and Dwornik, E.J., 1983, Postdepositional alteration of surface and near-surface minerals in selected Coastal Plain formations of the Middle Atlantic States: U.S. Geological Survey Professional Paper 1067–F, 45 p.
- Pavich, M.J., Newell, W.L., Mausbach, M.J., and Paulk, H., 1981, Geomorphology and soils of the inner Coastal Plain margin near Augusta, Georgia: A guidebook for the Soil Science Society of America Meeting, December 3–5, 1981: Madison, Wis., Soil Science Society of America, 61 p.
- Pickering, S.M., and Jones, R.C., 1974, Morphology of aeolian parabolic sand features along streams in southeast Georgia [abs.]: Geological Society of America Abstracts with Programs, v. 6, p. 387–388.
- Prowell, D.C., 1988, Cretaceous and Cenozoic tectonism on the Atlantic coastal margin, *in* Grow, J.A., ed., Decade of North American Geology Atlantic Continental Margin Volume: Boulder, Colo., Geological Society of America, p. 557–564.
- Pye, K., 1983, Formation of quartz silt during humid tropical weathering of dune sands: Sedimentary Geology, v. 34, p. 267-282.
- Reheis, M.C., 1987, Soils in granitic alluvium in humid and semiarid climates along Rock Creek, Carbon County, Montana: U.S. Geological Survey Bulletin 1590–D, 71 p.
- Ruffner, J.A., and Bair, F.E., eds., 1977, The weather almanac, 2d ed.: Detroit, Mich., Gale Research Company, 728 p.
- Schnitzer, M., 1977, Recent findings on the characterization of humic substances extracted for soils from widely differing climatic zones, *in* Soil organic matter studies: Vienna, Atomic Energy Agency, v. II, p. 117–132.
- Soil Management Support Services, 1986, Designations for master horizons and layers in soils: Ithaca, N.Y., Cornell University, Department of Agronomy, 16 p.

- Soil Science Society of America, 1986, Proceedings of a symposium on low-activity clay (LAC) soils: Soil Management Support Services Technical Monograph 14, 131 p.
- Soil Survey Staff, 1962, Soil survey manual: Washington, D.C., U.S. Department of Agriculture Handbook 18, 503 p.
- Soller, D.R., 1988, Geology and tectonic history of the lower Cape Fear River valley, southeastern North Carolina: U.S. Geological Survey Professional Paper 1466–A, 60 p.
- Sudom, M.D., and Arnaud, R.J., 1971, Use of quartz, zirconium, and titanium as indices in pedological studies: Canadian Journal of Soil Science, v. 51, p. 385–396.
- Swanson, V.E., and Palacas, J.G., 1965, Humate in coastal sands of northwest Florida: U.S. Geological Survey Bulletin 1214–B, 24 p.
- Switzer, P.S., Harden, J.W., and Mark, R.K., 1988, A statistical method for estimating rates of soil development and ages of geologic deposits: A design for soil chronosequence studies: Mathematical Geology, v. 20, no. 1, p. 49–61.
- Thames, B., 1982, Origin of sand ridges along streams in southeastern Georgia: Atlanta, Ga., Emory University, unpublished M.Sci. thesis, 113 p.
- Thom, B.G., 1967a, Coastal and fluvial landforms, Horry and Marion Counties, South Carolina: Louisiana State University Studies, Coastal Studies Series, no. 19, 75 p.
- Torrent, J., 1976, Soil development in a sequence of river terraces in northern Spain: Catena, v. 3, p. 137–151.
- U.S. Geological Survey, 1970, The national atlas of the United States of America: Washington, D.C., 417 p.
- Veatch, O., and Stephenson, L.W., 1911, Preliminary report on the geology of the Coastal Plain of Georgia: Georgia Geological Survey Bulletin 26, 466 p.
- Vita-Finzi, C., and Smalley, I.J., 1970, Origin of quartz silt: Comments on a note by P. H. Kuen: Journal of Sedimentary Petrology, v. 40, p. 1367–1369.
- Watson, J.P., 1962, Formation of gibbsite as a primary weathering product of acid igneous rocks: Nature, v. 196, p. 1123–1124.
- Weaver, R.M., 1975, Quartz presence in relationship to gibbsite stability in some highly weathered soils of Brazil: Clays and Clay Minerals, v. 23, p. 431–436.
- White, A.F., and Claassen, H.C., 1979, Dissolution kinetics of silicate rocks—Application to solute modeling: American Chemical Society Symposium Series, v. 93, p. 447–473.

APPENDIX

•

Field and Laboratory Data Used to Construct Figures 3 through 10

# Site A-1. Eastern Neck Island, Delmarva Peninsula (28 ka)

[Data from Markewich and others (1987a)]

Depth (cm)	Horizon <sup>1</sup>	Moist color <sup>2</sup>	Texture <sup>3</sup>	Clay (<2 μm) (percent)
0–13	A1	10YR5/1	sl	5.8
13–31	A2	10YR5/1	sl	5.3
31–43	B21	10YR6/4	sil	4.4
43–69	<b>B</b> 22	10YR5/6	sl	6.0
69–92	B3	10YR6/4	s	1.6
92+	С	10YR5/6	s	10.5

<sup>1</sup>Horizon designations from Soil Survey Staff (1962).

<sup>2</sup>Munsell notation.

<sup>3</sup>sl, sandy loam; sil, silty loam; s, sand.

# Site A-2. Joynes Neck, Delmarva Peninsula (60-125 ka)]

Data from Markewich and others (1987a). -, no data]

Depth			Bulk density <sup>3</sup>		Clay (<2 μm)	$\frac{Fe_2O_3 + Al_2O_3}{SiO_2}$
(cm)	Horizon <sup>1</sup>	Moist color <sup>2</sup>	(g/cm <sup>3</sup> )	Texture <sup>4</sup>	(percent)	(percent)
0–28	Ар	10YR4/3	1.65	fsl	8.6	8.3
28–45	B21t	7.5YR4/4	1.62	sl	15.9	12.9
45–67	B22t	7.5YR4/4	1.48	1	17.1	14.5
67–86	B23t	7.5YR5/6	1.61	1	17.5	14.0
86–106	B24t	7.5YR6/5	1.72	1	16.3	13.7
106–122	B25t	7.5YR5/6	1.67	sl	12.1	9.9
122–146	Cl	7.5YR5/8	1.50	ls	6.4	5.9
146–188	C2	10YR5/6	<sup>5</sup> 1.60	S	2.4	3.3
188–202	B'h	10YR6/6	<sup>5</sup> 1.70	ls	2.0	4.5
202–235	IIC3	10YR5/4	<sup>5</sup> 1.70	ls	.4	4.0
235–245	IIC4	10 <b>YR</b> 5/4	<sup>5</sup> 1.70	S	_	2.3

<sup>1</sup>Horizon designations from Soil Survey Staff (1962).

<sup>2</sup>Munsell notation.

<sup>3</sup>1/3 bar.

<sup>4</sup>fsl, fine sandy loam; sl, sandy loam; l, loam; ls, loamy sand; s, sand.

# Site A-3. Oyster, Delmarva Peninsula (60-125 ka)

[Data from Markewich and others (1987a)]

Depth (cm)	Horizon <sup>1</sup>	Moist color <sup>2</sup>	Bulk density <sup>3</sup> (g/cm <sup>3</sup> )	Texture <sup>4</sup>	Clay (<2 µm) (percent)	$\frac{\text{Fe}_2\text{O}_3 + \text{Al}_2\text{O}_3}{\text{SiO}_2}$ (percent)
0–27	Ap	10YR4/3	1.83	sl	5.3	4.9
27–50	B21t	7.5YR5/6	1.79	1	17.1	12.2
50–70	B22t	7.5YR5/6	1.57	1	22.1	18.1
70–117	B23t	7.5YR5/6	1.67	1	18.8	12.4
117–132	IIB24t	7.5YR5/8	<sup>5</sup> 1.80	sl	7.3	6.6
132–147	IIB25t	7.5YR5/8	1.81	sl	5.2	7.5
147–175	IIB3	10YR5/6	<sup>5</sup> 1.80	ls	1.6	3.5
175–215	IIC	10YR8/3	<sup>5</sup> 1.80	S	.8	4.7

<sup>1</sup>Horizon designations from Soil Survey Staff (1962).

<sup>2</sup>Munsell notation.

 $^{3}1/3$  bar.

<sup>4</sup>sl, sandy loam; l, loam; ls, loamy sand; s, sand.

<sup>5</sup>Estimated.

# Site A-4. Nelsonia, Delmarva Peninsula (140-220 ka)

[Data from Markewich and others (1987a)]

					Clay (<2 μm)	$Fe_2O_3 + AI_2O_3$
Depth		Bulk density <sup>3</sup>				SiO <sub>2</sub>
(cm)	Horizon <sup>1</sup>	Moist color <sup>2</sup>	(g/cm <sup>3</sup> )	Texture <sup>4</sup>	(percent)	(percent)
0–12	Ap	10YR4/3	<sup>5</sup> 1.60	fsl	6.8	6.1
12–22	A12	10YR4/3	<sup>5</sup> 1.60	fsl	8.2	7.7
22–40	B21t	7.5YR4/4	<sup>5</sup> 1.50	1	22.9	16.3
40-63	B22t	7.5YR4/4	1.53	1	23.4	18.7
63–79	B23t	7.5YR5/6	<sup>5</sup> 1.50	sl	13.4	10.3
79–95	<b>B</b> 31	7.5YR5/6	1.56	sl	6.4	4.7
95–121	B32A'2	10 <b>YR5</b> /6	<sup>5</sup> 1.60	lfs	3.6	2.5
121–130	B'21hir	10 <b>YR5</b> /6	1.60	lfs	3.3	5.0
130–150	B'22hir	7.5YR4/4	1.55	s	.8	3.9
150–159	B'23h	7.5YR4/4	1.60	ls	.8	1.9
159–169	B'24h	5YR3/2	1.60	1s	.4	1.8

<sup>1</sup>Horizon designations from Soil Survey Staff (1962).

<sup>2</sup>Munsell notation.

<sup>3</sup>1/3 bar.

<sup>4</sup>fsl, fine sandy loam; l, loam; sl, sandy loam; lfs, loamy fine sand; s, sand; ls, loamy sand.

# Site A-5. Persimmon Point, Delmarva Peninsula (200 ka)

[Data from Markewich and others (1987a). -, no data]

Depth (cm)	Horizon <sup>1</sup>	Moist color <sup>2</sup>	Bulk density <sup>3</sup> (g/cm <sup>3</sup> )	Texture <sup>4</sup>	Clay (<2 μm) (percent)	$\frac{\text{Fe}_2\text{O}_3 + \text{Al}_2\text{O}_3}{\text{SiO}_2}$ (percent)
0–24	Ap	10YR4/3	1.69	fsl	8.2	10.4
24–44	B21t	7.5YR5/6	1.69	scl	21.7	16.6
44–65	B22t	7.5YR5/6	1.51	scl	22.1	_
65–84	B23t	7.5YR5/6	<sup>5</sup> 1.50	scl	17.1	15.5
84–99	B24t	7.5YR5/6	1.51	fsl	15.1	11.7
99–122	IIB25ir	2.5YR3/6	1.87	s	2.4	9.1
122–150	IIB31	2.5YR3/6	<sup>5</sup> 1.80	s	1.6	3.2
150–173	IIB32	7.5YR5/8	<sup>5</sup> 1.80	s	_	1.0
173–200	IIB33	7.5YR5/6	<sup>5</sup> 1.80	S	.4	_
200–232	IIC	2.5YR7/6	<sup>5</sup> 1.80	s	_	13.6

<sup>1</sup>Horizon designations from Soil Survey Staff (1962).

<sup>2</sup>Munsell notation.

<sup>3</sup>1/3 bar.

<sup>4</sup>fsl, fine sandy loam; scl, sandy clay loam; s, sand.

<sup>5</sup>Estimated.

## Site B-1. Norris Bridge, Rappahannock River Valley (200 ka)

[Data from Markewich and others (1987a)]

Depth (cm)	Horizon <sup>1</sup>	Moist color <sup>2</sup>	Bulk density <sup>3</sup> (g/cm <sup>3</sup> )	Texture <sup>4</sup>	Clay (<2 μm) (percent)	$\frac{\text{Fe}_2\text{O}_3 + \text{Al}_2\text{O}_3}{\text{SiO}_2}$ (percent)
0–25	Ap	10YR4/3	1.71	ls	6.9	4.4
25–34	A2	10YR4/6	1.81	sl	8.9	6.5
3448	B21t	7.5YR5/6	1.71	sl	15.3	9.4
48–70	B22t	5YR5/6	1.63	scl	17.8	10.3
70–96	B23t	5YR5/6	1.63	ls	10.5	6.5
96–138	B31	7.5YR5/6	1.58	S	7.2	4.8
138–170	B32	7.5YR5/6	<sup>5</sup> 1.70	S	5.6	5.2
170–200	C1	10YR5/8	<sup>5</sup> 1.70	S	4.3	1.9
200–230	IIC2	10YR5/8	<sup>5</sup> 1.70	S	2.7	3.1

<sup>1</sup>Horizon designations from Soil Survey Staff (1962).

<sup>2</sup>Munsell notation.

<sup>3</sup>1/3 bar.

<sup>4</sup>ls, loamy sand; sl, sandy loam; scl, sandy clay loam; s, sand.

# Site B-2. 23-m terrace, Rappahannock River Valley (600 ka)

[Data from Markewich and others (1987a)]

Depth (cm)	Horizon <sup>1</sup>	Moist color <sup>2</sup>	Bulk density <sup>3</sup> (g/cm <sup>3</sup> )	Texture <sup>4</sup>	Clay (<2 μm) (percent)	$\frac{\text{Fe}_2\text{O}_3 + \text{Al}_2\text{O}_3}{\text{SiO}_2}$ (percent)
0–23	Ар	10YR4/3	1.44	sil	16.0	16.5
23–30	B1	10YR4/3	1.61	sil	18.8	17.7
30–44	B21t	7.5YR4/4	1.57	sil	26.6	22.2
4467	B22t	10YR5/6	1.50	sicl	34.5	28.6
67–94	B23t	5YR4/6	1.54	sicl	35.3	30.1
94–124	B24t	5YR5/6	1.58	sicl	34.8	33.5
124–148	B25t	5YR5/6	1.47	sicl	34.5	37.3
148–162	B26t	5YR5/6	1.46	sicl	32.4	35.9

<sup>1</sup>Horizon designations from Soil Survey Staff (1962).

<sup>2</sup>Munsell notation.

<sup>3</sup>1/3 bar.

<sup>4</sup>sil, silty loam; sicl, silty clay loam.

# Site B-3. 45-m terrace, Rappahannock River Valley (1 Ma)

[Data from Markewich and others (1987a)]

Depth (cm)	Horizon <sup>1</sup>	Moist color <sup>2</sup>	Bulk density <sup>3</sup> (g/cm <sup>3</sup> )	Texture <sup>4</sup>	Clay (<2 μm) (percent)	$\frac{\text{Fe}_2\text{O}_3 + \text{AI}_2\text{O}_3}{\text{SiO}_2}$ (percent)
0–12	Ap	10YR4/2	1.18	1	19.8	13.9
12–28	A2	10YR4/3	1.67	1	23.2	14.0
28–43	<b>B21</b> t	10 <b>YR</b> 4/3	1.55	1	29.4	21.2
43–60	B22t	5YR4/6	1.52	cl	33.6	22.4
60–84	B23t	2.5YR4/6	1.49	с	37.4	24.5
84–112	B24t	2.5YR4/6	1.53	с	44.0	28.4
112–146	B25t	2.5YR4/6	<sup>5</sup> 1.50	с	42.3	27.4
146-175	B26t	2.5YR4/6	1.48	с	47.8	29.3
175–213	B27t	2.5YR4/6	<sup>5</sup> 1.50	cl	46.4	31.5
213–250	B28t	2.5YR4/6	1.53	cl	43.5	27.3

<sup>1</sup>Horizon designations from Soil Survey Staff (1962).

<sup>2</sup>Munsell notation.

<sup>3</sup>1/3 bar.

<sup>4</sup>l, loam; cl, clay loam; c, clay.

## Site C-1. 39-m terrace, Cape Fear Valley, North Carolina (200 ka)

[Data from H.W. Markewich, M.J. Pavich, and M.J. Mausbach (unpublished data, 1982)]

Depth (cm)	Horizon <sup>1</sup>	Moist color <sup>2</sup>	Bulk density <sup>3</sup> (g/cm <sup>3</sup> )	Texture <sup>4</sup>	Clay (<2 μm) (percent)
0–22	Ар	10 <b>YR4</b> /1	0.70	ls	2.4
22–34	A2	1 <b>0YR7/4</b>	1.76	ls	8.4
34-46	B21t	10 <b>YR6/6</b>	1.71	scl	16.5
46–66	B22t	10YR6/6	1.76	scl	18.6
66–90	B23t	10YR6/6	1.75	scl	25.1
90–130	<b>B</b> 3	1 <b>0YR6</b> /1	1.70	cl	32.8
130–160	<b>C</b> 1	1 <b>0YR6</b> /1	1.65	с	32.4
160–180	C2	10 <b>YR6</b> /1	1.62	с	32.0

<sup>1</sup>Horizon designations from Soil Survey Staff (1962).

<sup>2</sup>Munsell notation.

<sup>3</sup>1/3 bar.

<sup>4</sup>ls, loamy sand; scl, sandy clay loam; cl, clay loam; c, clay.

#### Site C-2. 30-m terrace, Cape Fear Valley, North Carolina (60 ka)

[Data from H.W. Markewich, M.J. Pavich, and M.J. Mausbach (unpublished data, 1982)]

Depth (cm)	Horizon <sup>1</sup>	Moist color <sup>2</sup>	Bulk density <sup>3</sup> (g/cm <sup>3</sup> )	,		
0–11	Ap	10YR6/4	1.37	fsl	7.4	
11–26	<b>B</b> 1	10YR4/4	1.59	fsl	10.9	
26–53	B21t	7.5YR5/6	1.56	scl	21.0	
53–77	B22t	7.5YR5/6	1.56	sicl	22.7	
77–114	B3	7.5YR5/6	1.54	sil	21.5	
114–140	<b>C</b> 1	7.5YR5/6	1.60	fsl	15.7	
140–190	C2	10YR5/6	1.65	fsl	16.9	
190–226	C3	10YR6/8	1.60	fsl	15.8	
226–276	2C4	10YR5/1	1.62	sicl	23.6	

<sup>1</sup>Horizon designations from Soil Survey Staff (1962).

<sup>2</sup>Munsell notation.

 $^{3}1/3$  bar.

<sup>4</sup>fsl, fine sandy loam; scl, sandy clay loam; sicl, silty clay loam; sil, silty loam.

## Site C-3. 30-m terrace, Cape Fear Valley, North Carolina (60 ka)

[Data from H.W. Markewich, M.J. Pavich, and M.J. Mausbach (unpublished data, 1982)]

Depth (cm)	Horizon <sup>1</sup>	Moist color <sup>2</sup>	Bulk density <sup>3</sup> (g/cm <sup>3</sup> )	Texture <sup>4</sup>	Clay (<2 μm) (percent)
0–11	<b>A</b> 1	10YR4/1	1.11	fsl	22.0
11–29	A2	10YR7/2	1.52	fsl	13.0
29–43	B21t	10YR5/4	1.71	cl	21.2
43-65	B22t	10YR5/6	1.66	с	30.1
65–93	B23t	10YR7/2	1.60	с	28.5
93–147	B3	10YR6/2	1.63	cl	22.8
147–199	C1	10YR5/6	1.66	ls	12.9
199–250	C2	10 <b>YR6</b> /4	1.60	fs	6.0

<sup>1</sup>Horizon designations from Soil Survey Staff (1962).

<sup>2</sup>Munsell notation.

 $^{3}1/3$  bar.

<sup>4</sup>fsl, fine sandy loam; cl, clay loam; c, clay; ls, loamy sand; fs, fine sand.

Site	C-4. 45	m terrace,	Cape Fear	Valley,	North	Carolina	(200 k	(a)
------	---------	------------	-----------	---------	-------	----------	--------	-----

[Data from H.W. Markewich, M.J. Pavich, and M.J. Mausbach (unpublished data, 1982)]

Depth (cm)	Horizon <sup>1</sup>	Moist color <sup>2</sup>	Bulk density <sup>3</sup> (g/cm <sup>3</sup> )	Texture <sup>4</sup>	Clay (<2 μm) (percent)
0–18	Ар	10YR4/2	1.78	ls	2.4
18–48	B21t	10YR5/6	1.75	scl	20.2
48–64	B22t	10YR5/6	1.66	scl	22.2
64–84	B23t	10YR5/6	1.74	scl	28.7
84–104	B24t	10YR5/6	1.69	scl	30.7
104–124	B25t	10YR5/4	1.75	scl	27.8
124–158	B26t	10YR6/1	1.79	scl	26.2
158–210	2C	10YR6/1	1.66	с	34.7

<sup>1</sup>Horizon designations from Soil Survey Staff (1962).

<sup>2</sup>Munsell notation.

<sup>3</sup>1/3 bar.

<sup>4</sup>ls, loamy sand; scl, sandy clay loam; c, clay.

# Site F-1. Augusta, Ga. (10 Ma)

[Data from Pavich and others (1981). -, no data]

					Clay	$Fe_2O_3 + Al_2O_3$
Depth			Bulk density <sup>3</sup>		(<2 μm)	SiO <sub>2</sub>
(cm)	Horizon <sup>1</sup>	Moist color <sup>2</sup>	(g/cm <sup>3</sup> )	Texture <sup>4</sup>	(percent)	(percent)
0–15	A1	10YR5/4	1.40	ls	5.7	_
15-48	A21	10YR6/4	1.60	s	2.4	—
48–73	A22	10YR6/4	1.70	S	4.0	_
73–100	A23	10YR6/6	1.70	S	6.8	_
100–126	A/B	10YR6/6	1.74	ls	9.6	_
126–139	B/A	10 <b>YR6</b> /4	1.70	sl	20.2	_
139–157	B21	7.5YR5/6	1.68	sl	33.7	3
157–182	B22	7.5YR5/6	1.70	sl	35.7	11
182–322	B23t	10 <b>R</b> 4/8	1.78	sl	37.1	38
322–352	2B24tb	10 <b>R</b> 4/8	1.70	fsl	56.0	31
352-418	3B25tb	10 <b>R</b> 4/8	1.67	fsl	49.4	31
418–480	3B26tb	10 <b>R</b> 4/8	1.70	sl	46.8	26
480–519	3B27tb	10 <b>R</b> 4/8	1.70	sl	46.3	_
519–625	3B31b	10 <b>R</b> 4/9	1.75	fsl	40.5	
625–707	3B32b	2.5YR4/8	1.70	lfs	23.6	_
707–763	Cb	2.5YR4/8	1.74	ls	16.7	29

<sup>1</sup>Horizon designations from Soil Survey Staff (1962).

<sup>2</sup>Munsell notation. <sup>3</sup>1/3 bar.

<sup>4</sup>ls, loamy sand; s, sand; sl, sandy loam; fsl, fine sandy loam; lfs, loamy fine sand.

## Site F-2. Augusta, Ga. (2.5 Ma)

[Data from Pavich and others (1981). -, no data]

					Clay	Fe <sub>2</sub> O <sub>3</sub> +Al <sub>2</sub> O <sub>3</sub>
Depth (cm)	Horizon <sup>1</sup>	Moist color <sup>2</sup>	Bulk density <sup>3</sup> (g/cm <sup>3</sup> )	Texture⁴	(<2 μm) (percent)	SiO <sub>2</sub> (percent)
0-33	Al	10YR5/1	1.50	S	2.9	
33–112	A21	10 <b>YR6</b> /6	1.60	s	2.4	3
112–157	A22	10 <b>YR6</b> /6	1.60	S	2.8	14
157–196	<b>B</b> 1	7.5YR5/6	1.70	S	9.3	16
196–222	B21t	7.5YR5/6	1.85	sl	19.7	_
222–271	B22t	2.5YR5/6	1.86	scl	22.1	
271–323	B23t	2.5YR4/6	1.80	scl	27.0	_
323-356	B24t	2.5YR4/6	1.80	scl	33.5	11
356-400	B25t	2.5YR4/8	1.80	scl	22.9	_
400-467	B26t	2.5YR4/8	1.81	scl	30.6	_
467–492	<b>B</b> 31	5YR5/6	1.80	scl	18.9	_
492–558	B32	5YR5/6	1.80	sl	14.5	_
558-636	C1	10YR6/8	1.80	scl	22.5	_
636690	C2	10YR5/6	1.79	scl	24.1	_
690–738	2B21tb	5YR5/6	1.89	scl	16.9	_
738–797	2B22tb	7.5YR5/6	1.90	sl	15.7	_
797–828	2B3b	7.5YR5/6	1.87	sl	20.5	_
828–860	3B2b	2.5YR4/6	1.82	scl	30.2	_
860–940	3B31b	2.5YR5/8	1.84	sil	19.3	_
940–1034	3B32b	5YR5/6	1.80	sl	20.9	_
1034–1070	3B33b	5YR5/8	1.73	scl	33.4	_

<sup>1</sup>Horizon designations from Soil Survey Staff (1962).

<sup>2</sup>Munsell notation.

<sup>3</sup>1/3 bar.

<sup>4</sup>s, sand; sl, sandy loam; scl, sandy clay loam; sil, silty loam.

# Site F-3. Augusta, Ga. (100 ka)

[Data from Pavich and others (1981). -, no data]

Depth (cm)	Horizon <sup>1</sup>	Moist color <sup>2</sup>	Bulk density <sup>3</sup> (g/cm <sup>3</sup> )	Texture <sup>4</sup>	Clay (<2 μm) (percent)	$\frac{\text{Fe}_2\text{O}_3 + \text{Al}_2\text{O}_3}{\text{SiO}_2}$ (percent)
0–7	Al	5YR4/3	1.36	sl	18.0	
7–22	<b>B</b> 1	2.5YR3/2	1.60	scl	28.5	_
22–40	B21t	10 <b>R</b> 3/6	1.66	scl	41.0	_
40–64	B22t	10R3/6	1.60	scl	37.0	_
64–84	B23t	10 <b>R</b> 4/6	1.63	scl	36.2	_
84–110	B24t	10 <b>R</b> 4/6	1.60	scl	34.5	12
110–137	B25t	10 <b>R</b> 4/6	1.71	scl	35.7	_
137–171	B26t	2.5YR4/6	1.70	scl	29.6	_
171–192	<b>B</b> 31	2.5YR4/8	1.66	sl	15.7	_
192–221	B32	2.5YR4/8	1.64	lcs	6.4	_
221–263	<b>C</b> 1	2.5YR5/8	1.60	cs	4.8	2
263–290	C2	10YR8/3	1.60	cs	1.2	

<sup>1</sup>Horizon designations from Soil Survey Staff (1962).

<sup>1</sup>Munsell notation.

<sup>3</sup>1/3 bar.

<sup>3</sup>sl, sandy loam; scl, sandy clay loam; lcs, loamy coarse sand; cs, coarse sand.

# Site G-1. Alluvial fan, Pine Mountain, Georgia (5 Ma)

[Data from Markewich and others (1987b)]

Depth (cm)	Horizon <sup>1</sup>	Moist color <sup>2</sup>	Bulk density <sup>3</sup> (g/cm <sup>3</sup> )	Texture <sup>4</sup>	Clay (<2 μm) (percent)
0–18	AP	10YR4/3	1.38	sl	9.0
18–45	AB	10YR5/6	1.50	sl	5.0
45–69	BA	7.5YR5/6	1.60	sl	10.5
69–97	Bt1	7.5YR5/8	1.64	scl	23.0
97–146	Bt2	7.5YR5/8	1.71	scl	30.3
146–175	Bx1	2.5YR5/8-10YR5/8	1.70	scl	26.5
175–205	Bx2	2.5YR4/8-10YR5/8	2.16	gscl	28.3

<sup>1</sup>Horizon designations from Soil Management Support Services (1986).

<sup>2</sup>Munsell notation.

<sup>3</sup>1/3 bar.

<sup>4</sup>sl, sandy loam; sci, sandy clay loam; gscl, gravelly sandy clay loam.

# Site G-2. Alluvial fan, Pine Mountain, Georgia (5 Ma)

[Data from Markewich and others (1987b)]

Depth (cm)	Horizon <sup>1</sup>	Moist color <sup>2</sup>	Bulk density <sup>3</sup> (g/cm <sup>3</sup> )	Texture <sup>4</sup>	Clay (<2 μm) (percent)
0–15	Ap	10YR5/3	1.54	sl	8.8
15–44	Bt1	2.5YR4/8	1.43	cl	51.7
44–66	Bt2	2.5YR4/8	1.30	cl	44.7
66–98	Bt2	2.5YR4/8	1.39	scl	48.0
98–130	2Bx1	2.5YR4/8	1.68	scl	40.2
130–164	2Bx2	2.5YR4/8	1.71	scl	30.0
164–195	2Bx3	2.5YR4/8-7.5YR5/6	1.80	sl	28.7
195–235	2Bx4	2.5YR4/8-10YR5/8	1.75	S	30.2
235–250	2Bx5	2.5YR4/8-10YR5/8	1.73	sl	32.6

<sup>1</sup>Horizon designations from Soil Management Support Services (1986).

<sup>2</sup>Munsell notation.

<sup>3</sup>1/3 bar.

<sup>4</sup>sl, sandy loam; cl, clay loam; scl, sandy clay loam; s, sand.

# Site H-1. Uphapee Creek, Alabama (7.5 ka)

[Data from Markewich and others (1988)]

Depth (cm)	Horizon <sup>1</sup>	Moist color <sup>2</sup>	Bulk density <sup>3</sup> (g/cm <sup>3</sup> )	Texture <sup>4</sup>	Clay (<2 μm) (percent)
0–26	Ар	10YR4/3	1.46	fsl	7.4
26–47	Bw1	10YR5/3	1.36	fsl	12.2
47–73	Bw2	10YR5/4	1.43	fsl	11.7
73–97	Bw3	7.5YR4/4	1.42	cl	27.1
97–115	Bw4	10YR5/6	1.48	vfsl	22.5
115-130	BC	10YR5/6	1.53	fsl	16.7
130–170	<b>C</b> 1	10YR6/6	1.46	lfs	8.5
170–200	C2	10YR7/2	1.51	fs	1.2

<sup>1</sup>Horizon designations from Soil Management Support Services (1986).

<sup>2</sup>Munsell notation.

<sup>3</sup>1/3 bar.

<sup>4</sup>fsl, fine sandy loam; cl, clay loam; vfsl, very fine sandy loam; lfs, loamy fine sand; fs, fine sand.

# Site H-2. Uphapee Creek, Alabama (6.5 ka)

[Data from Markewich and others (1988). -, no data]

Depth (cm)	Horizon <sup>1</sup>	Moist color <sup>2</sup>	Bulk density <sup>3</sup> (g/cm <sup>3</sup> )	Texture⁴	Clay (<2 μm) (percent)
0–20	А	10YR3/2	1.44	fsl	7.8
20–36	Е	10YR5/3	1.63	fsl	7.3
36–58	Bw	5YR4/4	1.51	cl	36.1
58–78	Bwg1	10YR6/2	1.47	с	50.1
78–112	Bwg2	10YR6/1	1.53	с	40.8
112–146	Btg1	10 <b>YR6</b> /1	1.50	с	40.1
146–176	Btg2	10 <b>YR6</b> /1	1.61	sc	26.6
206–230	<b>C</b> 1		—	g	_

<sup>1</sup>Horizon designations from Soil Management Support Services (1986).

<sup>2</sup>Munsell notation.

 $^{3}1/3$  bar.

<sup>4</sup>fsl, fine sandy loam; cl, clay loam; c, clay; sc, sandy clay; g, gravel.

# Site H-3. Tallapoosa River, Alabama (6.5 ka)

Depth (cm)	Horizon <sup>1</sup>	Moist color <sup>2</sup>	Bulk density <sup>3</sup> (g/cm <sup>3</sup> )	Texture <sup>4</sup>	Clay (<2 μm) (percent)
0–22	Ар	10YR4/3	1.43	sil	14.8
22-47	Bw	7.5YR4/4	1.45	sic	46.6
4766	Bt1	7.5YR4/4	1.50	sic	43.1
66–89	Bt2	10YR5/6	1.56	sic	40.2
89–123	Bt3	10YR5/8	1.60	sicl	25.3
123–161	Bt3	10YR5/8	1.56	sicl	26.4
161–190	BC	7.5YR4/4	1.60	1	12.9
190–215	С		1.60	8	3.2

<sup>1</sup>Horizon designations from Soil Management Support Services (1986).

<sup>1</sup>Munsell notation.

 $^{3}1/3$  bar.

<sup>4</sup>sil, silty loam; sic, silty clay; sicl, silty clay loam; l, loam; s, sand.

# Site H-4. Tallapoosa River, Alabama (5.5 ka)

[Data from Markewich and others (1988)]

Depth (cm)	Horizon <sup>1</sup>	Moist color <sup>2</sup>	Bulk density <sup>3</sup> (g/cm <sup>3</sup> )	Texture <sup>4</sup>	Clay (<2 μm) (percent)
0–8	А	10YR3/3	1.40	sil	20.7
8–30	Bw1	7.5YR5/6	1.41	sicl	38.1
30–54	Bw2	7.5YR5/6	1.50	sicl	37.1
54–94	Bw3	10YR5/6	1.44	sicl	33.8
94–130	Bw4	7.5YR5/6	1.50	sicl	30.4
130–64	BC	7.5YR5/6	1.52	sil	22.4
164–190	С	10 <b>YR6</b> /1	1.50	1	18.3

<sup>1</sup>Horizon designations from Soil Management Support Services (1986).

<sup>2</sup>Munsell notation.

 $^{3}1/3$  bar.

<sup>4</sup>sil, silty loam; sicl, silty clay loam; l, loam.

# SELECTED SERIES OF U.S. GEOLOGICAL SURVEY PUBLICATIONS

#### Periodicals

Earthquakes & Volcanoes (issued bimonthly). Preliminary Determination of Epicenters (issued monthly).

#### **Technical Books and Reports**

Professional Papers are mainly comprehensive scientific reports of wide and lasting interest and importance to professional scientists and engineers. Included are reports on the results of resource studies and of topographic, hydrologic, and geologic investigations. They also include collections of related papers addressing different aspects of a single scientific topic.

Bulletins contain significant data and interpretations that are of lasting scientific interest but are generally more limited in scope or geographic coverage than Professional Papers. They include the results of resource studies and of geologic and topographic investigations; as well as collections of short papers related to a specific topic.

Water-Supply Papers are comprehensive reports that present significant interpretive results of hydrologic investigations of wide interest to professional geologists, hydrologists, and engineers. The series covers investigations in all phases of hydrology, including hydrogeology, availability of water, quality of water, and use of water.

Circulars present administrative information or important scientific information of wide popular interest in a format designed for distribution at no cost to the public. Information is usually of short-term interest.

Water-Resources Investigations Reports are papers of an interpretive nature made available to the public outside the formal USGS publications series. Copies are reproduced on request unlike formal USGS publications, and they are also available for public inspection at depositories indicated in USGS catalogs.

**Open-File Reports** include unpublished manuscript reports, maps, and other material that are made available for public consultation at depositories. They are a nonpermanent form of publication that may be cited in other publications as sources of information.

#### Maps

Geologic Quadrangle Maps are multicolor geologic maps on topographic bases in 7 1/2- or 15-minute quadrangle formats (scales mainly 1:24,000 or 1:62,500) showing bedrock, surficial, or engineering geology. Maps generally include brief texts; some maps include structure and columnar sections only.

Geophysical Investigations Maps are on topographic or planimetric bases at various scales; they show results of surveys using geophysical techniques, such as gravity, magnetic, seismic, or radioactivity, which reflect subsurface structures that are of economic or geologic significance. Many maps include correlations with the geology.

Miscellaneous Investigations Series Maps are on planimetric or topographic bases of regular and irregular areas at various scales; they present a wide variety of format and subject matter. The series also includes 7 1/2-minute quadrangle photogeologic maps on planimetric bases which show geology as interpreted from aerial photographs. Series also includes maps of Mars and the Moon. Coal Investigations Maps are geologic maps on topographic or planimetric bases at various scales showing bedrock or surficial geology, stratigraphy, and structural relations in certain coal-resource areas.

Oll and Gas Investigations Charts show stratigraphic information for certain oil and gas fields and other areas having petroleum potential.

Miscellaneous Field Studies Maps are multicolor or black-andwhite maps on topographic or planimetric bases on quadrangle or irregular areas at various scales. Pre-1971 maps show bedrock geology in relation to specific mining or mineral-deposit problems; post-1971 maps are primarily black-and-white maps on various subjects such as environmental studies or wilderness mineral investigations.

Hydrologic Investigations Atlases are multicolored or black-andwhite maps on topographic or planimetric bases presenting a wide range of geohydrologic data of both regular and irregular areas; principal scale is 1:24,000 and regional studies are at 1:250,000 scale or smaller.

## Catalogs

Permanent catalogs, as well as some others, giving comprehensive listings of U.S. Geological Survey publications are available under the conditions indicated below from the U.S. Geological Survey, Books and Open-File Reports Section, Federal Center, Box 25425, Denver, CO 80225. (See latest Price and Availability List.)

"Publications of the Geological Survey, 1879-1961" may be purchased by mail and over the counter in paperback book form and as a set of microfiche.

"Publications of the Geological Survey, 1962-1970" may be purchased by mail and over the counter in paperback book form and as a set of microfiche.

"Publications of the U.S. Geological Survey, 1971- 1981" may be purchased by mail and over the counter in paperback book form (two volumes, publications listing and index) and as a set of microfiche.

Supplements for 1982, 1983, 1984, 1985, 1986, and for subsequent years since the last permanent catalog may be purchased by mail and over the counter in paperback book form.

State catalogs, "List of U.S. Geological Survey Geologic and Water-Supply Reports and Maps For (State)," may be purchased by mail and over the counter in paperback booklet form only.

"Price and Availability List of U.S. Geological Survey Publications," issued annually, is available free of charge in paperback booklet form only.

Selected copies of a monthly catalog "New Publications of the U.S. Geological Survey" available free of charge by mail or may be obtained over the counter in paperback booklet form only. Those wishing a free subscription to the monthly catalog "New Publications of the U.S. Geological Survey" should write to the U.S. Geological Survey, 582 National Center, Reston, VA 22092.

Note.--Prices of Government publications listed in older catalogs, announcements, and publications may be incorrect. Therefore, the prices charged may differ from the prices in catalogs, announcements, and publications.

