LIBRARY

BUREAU OF MINES LIBRARY SPUHANE, WASH

DEPARTMENT OF THE INTERIOR

FRANKLIN K. LANE, Secretary

UNITED STATES GEOLOGICAL SURVEY GEORGE OTIS SMITH, Director

Professional Paper 100—B

JUN - 2 1971

PLEASE RETURN TO LIBRARY

THE COAL FIELDS OF THE UNITED STATES

THE COAL FIELDS OF OHIO

BY

J. A. BOWNOCKER

STATE GEOLOGIST

WITH A COMPUTATION OF THE

ORIGINAL COAL CONTENT OF THE FIELDS

BҮ

F. R. CLARK

Professional Paper 100, pages 35-96 Published October 29, 1917



WASHINGTON GOVERNMENT PRINTING OFFICE 1917

LIBRARY

BUREAU OF MINES LIBRARY SPUKANE, NASH.

JUN - 2 1971 PLEASE RETORN

0[.]n 72 3656 309

CONTENTS.

	Page.
Introduction	
Acknowledgments.	35
Location, extent, and production	
Topography and accessibility	35
Geologic structure	· 36
The coal beds	37
General features	37
Coal beds in the Pottsville formation	37
General features	
Sharon (No. 1) coal bed	37
Quakertown (No. 2) coal bed	39
Mercer (Nos. 3 and 3a) coal beds	40
Tionesta (No. 3b) coal bed	42
Coal beds in the Allegheny formation	42
General features	42
Brookville (No. 4) coal bed	
Clarion (No. 4a) coal bed	45
Lower Kittanning (No. 5) coal bed	47
Middle Kittanning (No. 6) coal bed	
Lower Freeport (No. 6a) coal bed	
Upper Freeport (No. 7) coal bed.	57
Coal beds in the Conemaugh formation	60
Coal beds in the Monongahela formation	62
General features	62
Pittsburgh (No. 8) coal bed	62
General features	
Belmont field	
Area between Belmont and Federal Creek fields	68
Federal Creek field	
Swan Creek field	
Pomeroy (No. 8a) coal bed	
Meigs Creek (No. 9) coal bed.	72
Uniontown and Waynesburg coal beds	80
Coal beds of the Dunkard group	81
Composition of Ohio coals.	
Uses of Ohio coals	85
Range of the coals	. 85
Coke	86
Raw coal for furnace use.	86
Domestic use	86
Gas making	
Steam raising	
Bibliography.	88
Original coal content of the fields, by Frank R. Clark.	. 88
Introduction.	
Data on which estimates are based.	
Methods of computation.	
The estimates	
Index	v

ш

ILLUSTRATIONS.

`

PLATE II. Map of Ohio showing outcrop of Upper Freeport (No. 7) and Pittsburgh (No. 8) coal beds or	Page.
horizons In po	cket. \
III. Map of the Hocking Valley coal field (Middle Kittanning or No. 6 coal bed), southeastern Ohio	52
IV. A, Upper Freeport coal bed in creek bank, Salineville, Columbiana County, Ohio; B, Shaft mine	
on Pittsburgh coal bed at Lafferty, Belmont County, Ohio	56
V. Map of the Cambridge coal field (Upper Freeport coal bed), eastern Ohio	58
VI. A, Quarry in Mahoning sandstone member near Corning, Perry County, Ohio; B, Brush Creek	
limestone member of the Conemaugh formation near Dexter, Meigs County, Ohio	60
VII. Map of the Belmont coal field (Pittsburgh or No. 8 coal bed), eastern Ohio	64
VIII. A, Stripping Pittsburgh coal in Jefferson County, Ohio, with a steam shovel; B, Same strip pit as	
shown in A after overbúrden has been removed	66
IX. Map of the Pomeroy coal field (Pomeroy or No. 8a coal bed), southeastern Ohio	- 72
FIGURE 4. Sections of Sharon (No. 1) coal bed, in Lawrence township, Stark County, northwest of Massillon, Ohio	38
5. Section of Sharon (No. 1) coal bed, Jackson, Jackson County, Ohio	39
6. Sections of Quakertown (No. 2) coal bed, in Jackson County, Ohio	40
7. Sections of Lower Mercer (No. 3) coal bed, in Ohio	41
8. Sections of Upper Mercer (No. 3a) coal bed, in Ohio	41
9. Sections of Brookville (No. 4) coal bed, in Stark County, Ohio	43
 Sections of Brookville (No. 4) coal bed, in Ohio Sections of Clarion (No. 4a) coal bed, in Lawrence County, Ohio 	• 44
12. Sections of Clarion (No. 4a) coal bed, in Chawtence County, Onto	46
13. Sections of Lower Kittanning (No. 5) coal bed, in Ohio	46
14. Sections of Lower Kittanning (No. 5) coal bed, in Ohio	47
15. Sections of Lower Kittanning (No. 5) coal bed, in Ohio	48 48
16. Sections of Lower Kittanning (No. 5) coal bed, in Lawrence County, Ohio.	40 49
17. Sections of Middle Kittanning (No. 6) coal bed, in Ohio	-19 50
18. Sections of Middle Kittanning (No. 6) coal bed, in Tuscarawas County, Ohio	50
19. Sections of Middle Kittanning (No. 6) coal bed, in Tuscarawas County, Ohio	50
20. Sections of Middle Kittanning (No. 6) coal bed, in Coshocton County, Ohio	51
21. Sections of Middle Kittanning (No. 6) coal bed, in Coshocton County, Ohio	51
.22. Sections of Middle Kittanning (No. 6) coal bed, in Muskingum County, Ohio	52
23. Sections of Middle Kittanning (No. 6) coal bed, in Perry County, Ohio	52
24. Sections of Middle Kittanning (No. 6) coal bed, in Athens County, Ohio	53
25. Sections of Middle Kittanning (No. 6) coal bed, in Athens County, Ohio	53
26. Sections of Middle Kittanning (No. 6) coal bed, in Ohio	54
27. Sections of Middle Kittanning (No. 6) coal bed, in Gallia and Lawrence counties, Ohio	55
28. Sections of Lower Freeport (No. 6a) coal bed, in Jefferson County, Ohio	.56
29. Sections of Upper Freeport (No. 7) coal bed, in Columbiana County, Ohio	. 57
30. Sections of Upper Freeport (No. 7) coal bed, in Guernsey County, Ohio	58
31. Sections of Upper Freeport (No. 7) coal bed, in Ohio	59
32. Sections of Upper Freeport (No. 7) coal bed, in Lawrence County, Ohio	60
33. Sections of Pittsburgh (No. 8) coal bed, in Belmont County, Ohio	64
34. Sections of Pittsburgh (No. 8) coal bed, in Belmont County, Ohio	64
35. Sections of Pittsburgh (No. 8) coal bed, in Belmont County, Ohio	65
36. Sections of Pittsburgh (No. 8) coal bed, in Jefferson County, Ohio	66
37. Sections of Pittsburgh (No. 8) coal bed, in Ohio	67
38. Sections of Pittsburgh (No. 8) coal bed, in Ohio	69
39. Sections of Pittsburgh (No. 8) coal bed, in Gallia County, Ohio	70
40. Sections of Pittsburgh (No. 8) coal bed, in Gallia County, Ohio	71
41. Sections of Pomeroy (No. 8a) coal bed, in Meigs County, Ohio	· 71
42. Sections of Pomeroy (No. 8a) coal bed, in Gallia and Meigs counties, Ohio	71
43. Sections of Pomeroy (No. 8a) coal bed	72
44. Sections of Meigs Creek (No. 9) coal bed, in Belmont County, Ohio	73
45. Sections of Meigs Creek (No. 9) coal bed, in Belmont County, Ohio	74
46. Sections of Meigs Creek (No. 9) coal bed, in Ohio	74
47. Sections of Meigs Creek (No. 9) coal bed, in Noble County, Ohio	76
48. Sections of Meigs Creek (No. 9) coal bed, in Morgan County, Ohio	77
49. Sections of Meigs Creek (No. 9) coal bed, in Ohio	- 78

By J. A. BOWNOCKER.

INTRODUCTION.

ACKNOWLEDGMENTS.

In preparing this paper the writer made free use of previous publications on the coal and the coal fields of Ohio. Many acknowledgments are made in the text, but the contributions of Dr. Edward Orton and the chemical work of Profs. N. W. Lord and E. E. Somermeier deserve special mention. Prof. F. A. Ray has prepared the map of the Hocking Valley field, which shows for the first time in print the "great fault." He has also prepared a map of the Cambridge field showing its possible extensions to the northeast and a map showing the eastward extension of the Pomeroy field. Dr. C. R. Stauffer has placed at the writer's disposal a section of the Dunkard group, with notes, and Mr. Wilbur Stout has supplied data bearing on the lower coal beds of southern Ohio. Many analyses of coals have been taken from bulletins of the United States Geological Survey and the Bureau of Mines and still others from Bulletin 9 of the Ohio Geological Survey.

LOCATION, EXTENT, AND PRODUCTION.

The coal fields of Ohio lie in the eastern part of the State, extending from near the shore of Lake Erie in Geauga and Lake counties southwestward to Scioto and Lawrence counties, on Ohio River. An area of about 12,600 square miles, nearly one-third of the State, is underlain by coal-bearing rocks. These fields form the western rim of the great Appalachian trough, which extends for 850 miles southwestward from northern Pennsylvania to central Alabama and has a width of about 180 miles in its widest part.

The Ohio fields contain 11 coal beds that are regularly mined for railroad shipment. These beds, named and numbered from the feet. During the glacial epoch a great sheet bottom up, are the Sharon (No. 1), Quaker- of ice invaded the northern end of the coal

town (No. 2), Upper Mercer (No. 3a), Clarion (No. 4a), Lower Kittanning (No. 5), Middle Kittanning (No. 6), Upper Freeport (No. 7), Mahoning (No. 7a), Pittsburgh (No. 8), Pomeroy (No. 8a), and Meigs Creek (No. 9). Two other beds, the Brookville (No. 4) and Lower Freeport (No. 6a), are regularly mined at some places to supply local demand, and eight others are occasionally mined at favorable places.

The Ohio fields are favored by good shipping facilities, both by rail and river, and lie within easy hauling distance of Lake Erie and of large manufacturing cities. Further, the area is not far from the center of population of the United States. These facts have made Ohio one of the large coal-producing States. In 1915 it ranked fourth in coal mined, and its output was over 6 per cent of the total for the United States. The following figures show the growth and magnitude of the coal-mining industry in Ohio:

Coal mined in Ohio in certain years.

		. Short tons.
	1838	119,952
	1850	640,000
	1860	1,265,600
	1870	2,527,285
	1880	6, 008, 595
	1890	11, 494, 506
	1900	18, 988, 150
	1913	36, 200, 527
	1914	18, 843, 115
•	1915	22, 434, 691

The total coal produced in the State up to the end of 1915 is 723,956,352 short tons, or 6.64 per cent of the total quantity of coal mined to that date in the United States.

TOPOGRAPHY AND ACCESSIBILITY.

The coal-bearing area of Ohio is generally hilly and is most so in the counties that border Ohio River, where hills in places rise 500

fields, planing down the hills and filling the part of this trough is in West Virginia along a valleys and completely modifying the surface. The ice extended as far south as middle Columbiana, southern Stark, and northern Holmes counties. Consequently the counties of Portage, Mahoning, Columbiana, Stark, Summit, and Medina, lying north of this border, are in places rolling and in places nearly flat.

Numerous streams trench the coal-bearing rocks and along their western border have cut through them and are now at work on the underlying Mississippian formations. The Cuyahoga, Mohican, Walhonding, and Hocking are examples of such streams. Other streams that deeply trench but do not cut through the coal-bearing rocks are Ohio, Tuscarawas, Muskingum, Little Muskingum, and lower Hocking rivers.

The coal outcrops not only at its proper place along the western margin of the coal fields but also in many places in valleys miles east of the margin. The eastward dip of the strata is slight and carries the coal below drainage gradually, so that deep shafting is at present necessary in only a few places. It follows, therefore, that the coal is accessible to an unusual degree in comparison with that of many States.

The coal fields of Ohio are well supplied with railroads, being crossed by several of the large east-west systems and by other roads, which lead directly to the Great Lakes. These main lines, together with their many branches, make accessible almost all parts of this large region. Ohio River, which has trenched its way through the coal fields from Pittsburgh to a point below Ironton, should be one of the great highways for the movement of heavy freight, such as coal, but the shallowness of its water during the summer has prevented the development of such a trade. The Government is, however, engaged in building locks and dams to produce slack water deep enough for navigation, and when all these are completed it is supposed that much of the freight originating in this inland region will reach the coast by Ohio and Mississippi rivers.

GEOLOGIC STRUCTURE.

The coal-bearing rocks of Ohio are part of the great structural trough of the Appalachians. (See Pl. II, in pocket.) The deepest in counties to the southwest.

line running almost direct from Pittsburgh, Pa., to Huntington, W. Va. Toward this deepest part the rocks dip on both sides, those in Ohio dipping generally southeastward from the outermost limit of the coal fields.

Although the coal-bearing rocks dip generally southeastward at a gentle rate they show many local exceptions, the most prominent of which are due to low folds or anticlines. Orton says:

There are some points, and especially in eastern Ohio, where the dip rises to 1°, which gives an inclination of 1 foot in 57 feet, or, in other words, about 93 feet to the mile, but the usual limits are between 20 and 40 feet to the mile. Throughout a considerable part of the Hocking Valley, for example, the dip is quite steady at an average of 27 feet to the mile, its direction here being about 65° east of south.

Some of the most marked variations from the monotonous southeastern dip are found in Washington County, especially along Cow and Newell runs. On the bank of Ohio River, a short distance above the mouth of Newell Run, the Cambridge limestone is above drainage level and its vertical displacement, due to the arching of the rocks, is about 600 feet. On Cow Run the rocks form a dome, from whose center the coal dips away in all directions. This arch has raised both the Pittsburgh and Meigs Creek coal beds above drainage over a small area. The Cambridge anticline is one of the most prominent in eastern Ohio and causes the coal beds west of Cambridge to rise instead of dip eastward, as they normally would. Another departure from the normal is found in the southeastern corner of Belmont County, where for several miles a fold lifts the Pittsburgh coal above the beds of Captina Creek. Between Wellsville and East Liverpool is another low arch, but the coal in this locality is thin and the effect of the arch, so far as coal is concerned, is unimportant. The most notable upturning of rocks in the coal measures is near Mineral City, in Tuscarawas County, where the strata at one place are nearly vertical and the effects on the mining of the coal great. Small arches occur in the eastern part of Harrison County (where the Pittsburgh coal occurs), in central Belmont County, and in a few places

THE COAL BEDS.

GENERAL FEATURES.

The coal-bearing rocks of Ohio are all of Carboniferous age and are limited to the upper part of this system. The Carboniferous system, as recognized by the United States Geological Survey, consists of three series, named from above downward, the Permian, Pennsylvanian, and Mississippian. The coalbearing rocks belong to the Pennsylvanian series and to such part of the Permian series as is present.

The Permian and Pennsylvanian coal-bearing strata of Ohio, like those farther east, are divided into several formations,¹ the Dunkard group ("Upper Barren Coal Measures"), including Greene and Washington formations; the Monongahela formation ("Upper Productive Coal Measures"); the Conemaugh formation ("Lower Barren Coal Measures"); the Allegheny formation ("Lower Productive Coal Measures"); and the Pottsville formation ("Conglomerate group").

Most of these formations, to which Orton assigned an aggregate maximum thickness of 1,700 feet, possess individuality; but the Pottsville and Allegheny grade into each other and the line of their separation is drawn somewhat arbitrarily. The Conemaugh contains a few thin coal beds, only one of which is now worked for railroad shipment and that at a single place. Shale predominates in this formation, but sandstone is common, and several thin beds of fossiliferous limestone occur, notably the Brush Creek, Cambridge, and Ames members, of marine origin. Theformation is limited below by the top of the Upper Freeport (No. 7) coal and above by the base of the Pittsburgh (No. 8) coal bed. No formation in the Pennsylvanian is more definitely bounded.

The Monongahela formation has for its basal member the noted Pittsburgh coal bed, which in many places is very prominent on account of its thickness, and in other places is thin and inconspicuous. The upper limit of the formation is marked by the horizon of the Waynesburg coal, the coal itself being generally thin or wanting. The Dunkard group, which includes the highest formations in the geologic column in Ohio, forms the summit of the hills

¹ Prosser, C. S., Ohio Geol. Survey, 4th ser., Bull. 7, p. 4, 1905.

in the southeastern part of the State and is without workable coal beds—workable in this report being applied to beds which are either being mined at the present time or are of a thickness about equal to such beds. In general, the limit of workability at the present time in Ohio is about 2 feet.

COAL BEDS IN THE POTTSVILLE FORMATION.

GENERAL FEATURES.

The Pottsville formation, formerly known as the "Conglomerate group," which according to Orton is 250 feet thick, extends irregularly from Trumbull County southwestward to Scioto County. It is broadest in northern Ohio, where it has a maximum width of approximately 40 miles, and it narrows southwestward to perhaps less than 16 miles. Its basal member is the "Pottsville" or Sharon conglomerate, and its summit is formed by the Homewood sandstone member. Overlying the Homewood is the Brookville coal, which constitutes the basal member of the Alleghenv formation. It must be confessed, however, that the upper limit of the Pottsville formation is not sharply marked and that, so far as Ohio is concerned, no very good reason exists for separating it from the overlying Allegheny formation. However, the Ohio geologists have always accepted the classification of Pennsylvania workers, who divided the lower coal measures into two formations, and it seems best to continue that division. The following table shows the sequence of coals and interbedded rocks as given by Orton:

General section of the Pottsville formation in Ohio.

Homewood sandstone. Tionesta (No. 3b) coal. Upper Mercer group:

Ore.

Limestone.

Upper Mercer (No. 3a) coal.

Lower Mercer group: Ore.

Limestone.

Lower Mercer (No. 3) coal. Upper Massillon sandstone.

Quakertown (No. 2) coal.

Lower Massillon sandstone. Sharon (No. 1) coal.

SHARON (NO. 1) COAL BED.

The Sharon is the lowest of Ohio coal beds and is workable in only the extreme parts of the coal fields of the State—Massillon and vicinity in Stark County and Jackson and vicinity in Some pyrite is present, especially along the borders of the basins or where horsebacks occur.

Massillon field.—The Massillon field is by far the larger producer; in fact, were it not for that field the coal would scarcely be noticed in these pages. The area of the Massillon field is, however, small, though it includes parts of four counties. At present the coal is mined for railroad shipment in parts of Lawrence and Tuscarawas townships, Stark County; part of Sugar Creek Township, Wayne County; a small area near Nimisila, a hamlet in Franklin Township, Summit County; and near Deerfield station in the extreme southeast corner of Portage County. However, Lawrence and Tuscarawas townships of Stark County have always been considered the "heart of the bed," and the best of the coal is still found within their borders. East of Tuscarawas River the Sharon coal is nowhere present in the vicinity of Massillon but is found to the north in Summit County. The coal is known in the market as the Massillon coal. In 'July, 1915, 14 mines had railroad connection. The annual production of the field 15 years ago was about 1,000,000 tons; in 1915 it was about 500,000 tons, and it will continue to decrease year by year until the bed is exhausted. A little prospecting with the drill is occasionally done, but the life of the field will probably not extend much beyond 10 years.

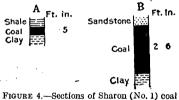
'The Geological Survey of Ohio has never mapped this coal for the reason that it does not form or even resemble a continuous bed but consists of a series of basins or pockets whose limits can be determined only by drilling or The largest basin or pocket is said to mining. have had an area of about 300 acres; and at present mines for railroad shipment are opened in basins having no greater area than 10 acres. Many of the basins contain masses of rock, known as horsebacks, whose area may vary from 1 to 5 acres. Commonly the coal bed thins and its quality deteriorates toward the margins of the basins, but in places it ends abruptly. Slope mining is possible in places where the streams have cut through the coal bed, and such mines are easy to drain, but at present nearly all the mining is done through shafts, most of which are less than 200 feet deep.

The coal bed differs from other coal beds of worked Ohio in being without persistent partings. places.

borders of the basins or where horsebacks occur. Nevertheless the coal is unusually free from impurities, greatly enhancing the esteem in which it has always been held. The bed, in greatest thickness, measures $4\frac{1}{2}$ to 5 feet, but it changes sharply and may pinch out in a short distance. Two feet is generally the minimum thickness now mined. A variation in thickness from 5 inches to 2 feet 6 inches is shown in figure 4, which represents two sections in Lawrence Township, Stark County. The changes are due to unevenness in both roof and floor, but perhaps more commonly to those in the roof. In places the floor is notably uneven, and the coal may lie on a low swell instead of a flat surface. Shale commonly forms the roof and clay the floor, but in places sandstone forms one or both.

The coal is open burning (that is, it does not fuse during combustion), lustrous, produces a good proportion of lump, and stands trans-

portation well. Films of calcium carbonateknown as "white-cap" are common on the surface of the coal and give it a spotted appearance. The coal



loure 4.—Sections of Sharon (No. 1) coal bed in Lawrence Township, Stark County, northwest of Massillon, Ohio.

along the western margin of the field, although good, is not quite up to the highest standard of the bed. The great use of the coal has always been for domestic purposes. It is clean, ignites easily, makes a hot fire, and produces little ash. It contains an average of about $53\frac{1}{2}$ per cent of fixed carbon, 37 per cent of volatile matter, $5\frac{1}{2}$ per cent of moisture, and 4 per cent of ash. Fifteen samples gave an average of 4.2 per cent of ash, two of these showing less than 2 per cent and the highest 6.6 per cent. Cleveland has always been the principal market for the coal.

Formerly there was, in the Mahoning Valley, a small area of the Sharon coal which bore a fine reputation. It was known as the Mahoning block coal and was used raw in blast furnaces and for domestic purposes. This coal is at present shipped from the Mahoning Valley from only one mine near Lowellville, but it is worked in a small way for local use at other places.

Jackson County.—The other field of Sharon coal lies in Jackson County, in the southern part of the State, but it is smaller and of much less importance than the Massillon field. It is locally known as the Jackson Shaft coal. The coal is at its best in both thickness and quality under the town of Jackson, where it measures 3 to 4 feet. (See fig. 5.) It was discovered in 1863 and is nearly worked out. It is found in scattered hills and ridges west of Jackson, especially in Liberty Township, and is mined for railroad shipment and for use among farmers. Two furnace companies mine the coal for their own use. Wilber Stout estimates that the area of Sharon coal of workable thickness in Jackson County is about 25 square miles but "due to wants, thin places, shaly conditions,

A Shale Coat 3 6

and weathered outcrop, not to exceed 50 per cent of this is workable area."

Clay ES FIGURE 5.—Section of Sharon (No. 1) coal bed, Jackson, Jackson County, Ohio.

A sample of Sharon coal from Decatur mine No. 1, 5 miles west of Jackson, shows on analysis moisture 13.6, volatile matter 31.8, fixed carbon 50.4, ash 4.2, and sulphur 0.86 per cent. Its heat value is 11,680 B. t. u.¹ Other samples from the same

general locality show a greater heating capacity, the highest being 14,220 B. t. u.

The coal bed commonly has an uneven floor and hence varies greatly in thickness. It is hard, dry burning,² low in ash,very low in sulphur, and is still used raw in the blast furnaces for making pig iron. It is excellent for domestic purposes.

QUAKERTOWN (NO. 2) COAL BED.

The Quakertown (No. 2) coal, known also as the Wellston or Jackson Hill bed, is the second coal in importance in the Pottsville formation. The position of this bed with reference to the Sharon is well shown by the following section, measured by Wilber Stout:

Section in sec. 18, Lick Township, Jackson County, Ohio.

	Ft.	ín,	l
Shale	. 10	0	l
Coal, Quakertown, reported thickness	. 2	6	

Covered	24	0
· · · · · · · · · · · · · · · · · · ·		
1. A Duttick the second white (D. A) is the supertite of boot now	sined	+0

¹ A British thermal unit (B. t. u.) is the quantity of heat required to raise the temperature of 1 pound of water 1° F. at or near 39.1° F., the temperature of maximum density. British thermal units may be reduced to pound calories by multiplying by 0.5556 and to French calories by multiplying by 0.252.

² The term dry burning is applied to a coal that does not fuse during combustion and that burns slowly.

	Ft.	in.	
Sandstone, massive	. 33	0	
Covered	. 5	0	
Shale, part covered	. 22	0	
Coal, Sharon, reported thickness	. 2	8	
Covered			
Conglomerate, Sharon			
	141	2	

The one known important area of Quakertown coal is in Jackson County (Coal, Washington, and Milton townships), where, according to Orton, it was originally 9 miles long and had a maximum width of 4 miles. The coal was discovered by H. S. Bundy in 1872 in sinking a shaft for the Sharon or Jackson Shaft coal for furnace use. The coal soon proved its value for steam and domestic purposes, and its output grew rapidly, making Jackson County for a time first in coal production in the State. Although coal is obtained from other beds in the county, that derived from the Quakertown is by far the largest, and the variations in output are due largely to the conditions of mining in that bed.

Production in short tons of coal in Jackson County, Ohio.

1885	791, 608
1890	836, 449
1902	2, 412, 509
1910	878,656
1913	587,044
1914	532, 831
1915	565, 309


The maximum output was in 1902 and since that year production has declined notably and will doubtless continue to do so unless other beds in the county are much more extensively worked than they are at present.

Stout says that "The best of the entire field was in the vicinity of Wellston, where the bed had a regular thickness close to 4 feet [see fig. 6] and the coal was of excellent quality." The coal in this area is now exhausted, except for small blocks left in the old mines where the cover is thin or the dip such as to cause trouble from water. Eastward from Wellston the coal bed gradually thins, but no drill records defining this border of the field have been obtained. The largest body of minable Wellston coal at present lies in this area.

The coal is found in workable quantity along the southern border of Washington Township, but farther north, except in secs. 10 and 15, it is of such poor quality as to be worthless or is cut out entirely by sandstone.

Coal Township contained the largest area of respects first class for domestic purposes. the Quakertown coal, nearly its entire surface being underlain by it. Moreover, the thickness reached 4 feet and the quality rivaled the best in the field. However, the coal is practically exhausted.

The coal bed should lie above drainage in southern Lick, eastern Scioto, western Frank-



Sections of Quakertown (No. 2) coal bed in Jackson County, Ohio. A, FIGURE 6. Jackson; B, Wellston; C, Glen Roy; D, Washington Township.

either wanting or is represented by only a few inches of coal or bony shale. For 25 years efforts have been made with the drill to discover minable coal on the east border of the county and farther east in Vinton County and thus extend the producing territory, but only small areas of good coal, most of the beds thin, have been discovered. The coal usually has an even floor, but in places it forms knolls, over which the bed is thin. The roof is of shale and of good strength.

The Wellston coal is fairly tender and does not stand mining and transportation well. It is bright and free from shale or clay except near the roof and floor. Sulphur and ash are low. The coal is open burning. As a domestic coal it is excellent, and it is to be regretted that its use could not have been restricted to that purpose. According to an analysis made by E. E. Somermeier of a sample taken in the Wainwright mine, in sec. 4, Milton Township, the coal shows moisture 9.3, volatile matter 33.0, fixed carbon 54.2, ash 3.5, sulphur 1.25, and nitrogen 1.39 per cent. Its heat value is 12,530 B. t. u.

Within the past few years a pocket of Quakertown coal has been located and mined in Elk Township, Vinton County, a few miles north of McArthur. The coal, where mined, usually ranges from 2 feet 6 inches to 4 feet in thickness. It has a shale roof, clay floor, and is free from impurities. The coal in places has a few inches of cannel and seems to be in all tance in Stark County.

Another small pocket of this coal has been reported in the western part of Hocking County.

MERCER (NOS. 3 AND 3a) COAL BEDS.

General features.—The Lower Mercer (No. 3) and Upper Mercer (No. 3a) coal beds may be lin, and eastern Hamilton townships, but it is | easily followed across the State because of the

limestones of the same names under which they lie. However, they are not of great value. The Lower Mercer, although mined in a few places for local use, is nowhere worked on a basis for railroad shipment. The Upper Mercer is mined in a larger way in Coshocton County.

Holmes, Mahoning, Tuscarawas, and Stark counties.—The relations of the Mercer to both the overlying and the underlying coals are shown in the following general section for Holmes County by A. A. Wright:

General section of the Mercer coals and the adjacent strata, Holmes County, Ohio.

Coal, Brookville (No. 4).	Feet.
Sandstone and shale	. 20
Coal, Tionesta (No. 3b).	
Sandstone, shaly	20
Limestone, Upper Mercer, thin.	
Coal, Upper Mercer (No. 3a).	
Shale	30
Limestone, Lower Mercer, thin.	
Coal, Lower Mercer.	
Shale	22
Coal (No. 2a).	
Sandstone, Upper Massillon	38
Coal, Quakertown (No. 2).	
Sandstone, Lower Massillon	40
Coal, Sharon (No. 1).	
	170-
	110-

The Mercer coals and associated limestones are found in Mahoning County, and both coal beds are in places mined by farmers. The lower bed was once worked in a small way for railroad shipment in this county, and the upper bed has long been a local source of fuel near the village of Canfield. Both coal beds have been mined by farmers in Holmes and Tuscarawas counties, but both are much broken by partings in Holmes County and of little or no impor-(See fig. 7.)

Coshocton County.—Western Coshocton | mined in this county. In Richland Township County contains the best-known field of Mercer coal in Ohio. The Upper Mercer (No. 3a) coal, here known as the Bedford cannel coal, is workable, according to Orton, over about 1,500 acres. It lies in the northern part of Bedford Township and the adjacent part of Jefferson. The coal has a maximum thickness of 9 feet, not all of which, however, is cannel.

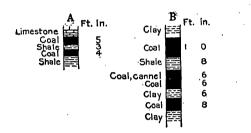


FIGURE 7.-Sections of Lower Mercer (No. 3) coal bed in Ohio. Hardy Township, Holmes County; B, Washington Township, Hocking County.

Sections show a bed of bituminous coal above the cannel, but its quality is usually not good. (See fig. 8.)

Section of Upper Mercer coal bed in old Mourie mine, Jefferson Township, Coshocton County, Ohio.

	rect.	
Limestone and flint, Upper Mercer	2	
Coal, bituminous, upper part pyritiferous,	1	
lower part soft	3	
Coal, cannel	5	
Clay.		
• •	10	

The cannel is strong and tough and does not disintegrate when exposed to the weather or to transportation.

Muskingum and Licking counties.-Muskingum County has both Mercer coal beds, but here the lower is the more important. It has been mined in a very small way in Hopewell Township in the western part of the county, and just over the line in Licking County it constitutes the well-known Flint Ridge cannel. The coal here is 3 to 4 feet thick and was formerly used for distilling illuminating oil. It contains some layers of shale, which makes it high in ash. Its area is small, and it is worked only for local needs.

Perry, Hocking, and Vinton counties.—Perry and Hocking counties have both coal beds, but it is rare that either attains a thickness of 2 feet. Vinton County makes a little better showing. Near Zaleski the Lower Mercer coal has a good thickness, but it is dirty and can not compete in the market with other coal

it is 28 inches thick and is worked by farmers. The Upper Mercer coal has long been mined for local use in the vicinity of McArthur, where it is known as the Newland coal. At its best the bed measures 5 feet, part of which is cannel coal.

Jackson County.-The Lower Mercer coal has been mined by farmers in Hamilton and northern Washington townships, Jackson County, where it measures 24 to 30 inches and is of good quality. The Upper Mercer coal is also found in Jackson County with a thickness of 18 to 30 inches. Jefferson, Lick, and Bloomfield townships have the best beds, but even they are too thin to be of much value.

Scioto County.-In Scioto County the Lower Mercer coal is found in the eastern row of townships, but it does not exceed 24 inches in thickness. The Upper Mercer coal has long been mined for local use in the vicinity of South Webster, Bloom Township, where it is known as the Webster block coal. The bed usually is in two benches separated by a thin layer of clay or shale. The upper bench averages 16

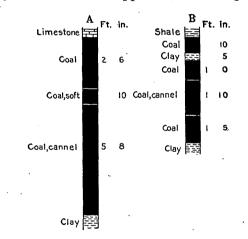


FIGURE 8.-Sections of Upper Mercer (No. 3a) coal bed in Ohio. A. Bedford Township, Licking County; B, Elk Township, Vinton County.

inches in thickness and the lower bench, where present, 6 to 8 inches.

Section of Upper Mercer coal bed on land of John Grant, in sec. 22, Bloom Township, Scioto County, Ohio.

Sandstone, shaly.	Ft. i	in.
Coal	1	3
Clay, plastic	2	0
Coal		8
Clay, plastic	4	0
· · · · · · · · · · · · · · · · · · ·		
	77	7.1

In mining, the undercutting is made in the clay below the coal, so that none of the fuel is lost. The coal burns with a long flame, owing to its large content of volatile matter, is nonclinkering, and is low in sulphur. It has an excellent reputation for domestic purposes. Near Bloom Junction the coal is a cannel, about 2 feet thick. This is the best-known and bestdeveloped field of the Upper Mercer coal in southern Ohio.

Lawrence County.—Both coal beds are in Lawrence County, but neither is of much value. The Lower Mercer bed attains a thickness of 2 feet in Elizabeth Township and is occasionally mined by farmers. The Upper Mercer coal is mined in Hamilton, Upper, and Elizabeth townships. The section of the coal bed in these townships is similar to that at South Webster (p. 41); the upper bench has a maximum thickness of 2 feet and is of very good quality. The lower bench is about half as thick.

TIONESTA (NO. 3b) COAL BED.

The Tionesta (No. 3b) is the highest coal bed in the Pottsville formation and has the least value. It lies 20 to 30 feet above the Upper Mercer limestone and is rarely of workable thickness even for local use.

Perhaps the best-known field of this coal is in Lawrence Township, Tuscarawas County, where the bed has been mined, off and on, for many years. It is known in that territory as the Bolivar coal. A section, measured by Orton, is as follows:

Section of Tionesta coal bed at Bolivar, Ohio.

Shale, dark.	Feet.
Coal, slaty	
Clay and coal streaks	
Coal	
Clay.	· · · · ·
	5

Near Jackson School, sec. 34, Richland Township, Vinton County, the Tionesta coal bed has a maximum thickness of 5 feet, but the coal is bony and high in ash. Shale overlying this coal in Vinton, Jackson, and Scioto counties is usually highly fossiliferous. At Monroe Furnace, Jackson County, the coal is mined for railroad shipment. The bed is about 4 feet thick and consists of two benches separated by an inch of shale. The area underlain by it, however, is small. The coal is mined for local use on Clinton Ridge in Vernon Township,

In mining, the undercutting is made in the ay below the coal, so that none of the fuel is st. The coal burns with a long flame, owing bits large content of volatile matter, is non-

COAL BEDS IN THE ALLEGHENY FORMATION.

GENERAL FEATURES.

The Allegheny formation, formerly known as the "Lower Productive Coal Measures," contains the most extensive and valuable coal beds of Ohio. It extends in outcrop from Mahoning to Lawrence County and, as reported by Orton, has a thickness of 250 feet. The Brookville (No. 4) coal is the lowest member of the formation and the Upper Freeport (No. 7) coal is the highest. The formation contains five coal beds that are now mined in a large way, and one of these is of workable thickness above drainage in every county where it is due.

Section of the Allegheny formation at Magnolia in	n southern
Stark County, Ohio.	

(By Edward Orton.)

Iby Edward Orion.		
	Ft.	in.
Coal, Upper Freeport (No. 7)	2	0
Clay, shale, sandstone, and concealed	45	0`
Sandstone, Lower Freeport, 1 and conglomerate	30	0
Concealed	55	0
Coal, Middle Kittanning (No. 6)	3	0
Clay	3	0
Shale	15	Ö
Coal	1	6
Shale	1	10
Coal, Lower Kittanning (No. 5)	3	6
Clay	3	´ 0
Shale and sandstone	5	2
Limestone, Putnam Hill	1	8
Coal, Brookville (No. 4)	5	0
	174	8

The Lower Freeport (No. 6a) coal does not appear in the section. It probably lies in the "concealed" mass above the Freeport sandstone member.

Generalized section of the Allegheny formation in Lawrence County, Ohio.

[By Wilber Stout.]

	Ft.	in
Coal, Upper Freeport (No. 7)	3	0
Shale and sandstone	42	0
Coal, Lower Freeport (No. 6a)	1	0.
Shale and sandstone	37	0
Coal, Middle Kittanning (No. 6)	1	4
Shale and sandstone	27	0
Iron ore, Red Kidney		4
Shale and sandstone	3	8
Clay, Oak Hill	3	0-

¹ This is the Freeport sandstone member of United States Geological Survey reports.

Ŀ

· · · · · ·	Ft.	in
Shale	5	0
Coal, Lower Kittanning (No. 5):		
Coal	2	4
Clay		3
Coal		(
Clay	· 6	(
Shale and sandstone	6	(
Coal		(
Clay, shale, and sandstone	12	(
Iron ore, "Ferriferous"		(
Limestone, Vanport ("Ferriferous")	6	(
Shale, dark	1	· (
Coal, Clarion (No. 4a):		
Coal	1	:
Clay shale		
Coal	1	4
Clay with pyrite		
Coal	. 1	(
Sandstone	18	(
Coal, Brookville (No. 4)	2	(
	183	-

BROOKVILLE (NO. 4) COAL BED.

The Brookville (No. 4) coal bed is the basal member of the Allegheny formation. It lies immediately below the Putnam Hill limestone member and for that reason is easily identified. It can readily be traced across the State, but at present it is not an important source of fuel.

Stark County.—The best-known area of the Brookville coal is in Stark County. It is not mined for railroad shipment, though it is used in large quantity for burning lime, for fuel at Canton, and for domestic use in several villages and among the farmers. It is mined a mile southwest of the hamlet of Greentown, in Lake Township, and near New Berlin, where it is used in burning lime. The coal is reported to. be 18 inches thick at Middlebranch. It extends practically across the county from north to south, but its width of outcrop is less definitely established. Orton mentions 4 miles, but near the southern border of the county there are workable areas 12 miles apart in an east-west direction. The largest mines are only a mile or two north of Canton, and that city furnishes an excellent market.

Section of Brookville coal bed in n	nine of Edgefield Coal Co.,
2 miles north of Ca	nton, Ohio.

[See fig. 9, A.]		- 1
Shale.	Ft.	in.
Limestone, Putnam Hill	. 3	- 5
Coal, bony, not mined	•.	5
Coal, "top"	. 2	5
Clay		3.
Coal, "bottom"		0
Coal, bony, not mined		11
/ /		
Total section	. 8	5
Total coal	4	9

A few hundred feet from this section the "top" and "bottom" coal conjointly measure 4 feet 8 inches, but the company counts on only 3 feet 6 inches of good coal. Thin shale or clay partings are not common, but there is considerable pyrite. The coal is reached by a slope, but it lies so near the surface in the surrounding country that much of it has been removed by streams.

South of Canton the Brookville coal is mined in the vicinity of North Industry and Howenstein, and it has been worked in the vicinity of East Sparta. It is used for burning lime, and little or none of it is shipped by rail.

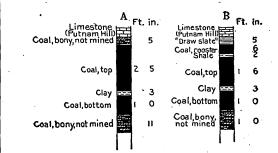


FIGURE 9.-Sections of Brookville (No. 4) coal bed in Stark County, Ohio. A, 2 miles north of Canton; B, 1 mile south of North Industry.

Section of Brookville coal bed in Agricultural & Commercial Lime Co.'s mine, 1 mile south of North Industry, Ohio.

[See fig. 9, B.]		
	Ft.	in.
imestone, Putnam Hill	4	0
Draw slate"		5
Coal, Brookville:		
Coal, "Rooster," mined		6
Shale		2
Coal, "top"	. 1	6
Clay		3
Coal, "bottom"	L	0
Coal, bony, not mined		0
-	. 8	

The quantity of the coal in this part of Stark County appears to be large, and though its quality is not first class it does very well for ordinary uses.

Section one-half mile east of Justus, southwest corner of Stark County.

[By Evan Lewis, deputy State mine inspector.]			
	Ft.	in.	
Mantle rock	15	0	
Shale, dark	15	0	
Coal, Middle Kittanning (No. 6)	2	6	
Clay	3.	0	
Shale, gray	25	0	
Coal, Lower Kittanning (No. 5):			
Coal, bony		6	
Clay		4	

	Ft.	in.
Coal	2	0
Shale		- 1
Coal		8
Clay	5	0
Shale, gray	30	0
Limestone	3	0
Coal, Brookville (No. 4) (fig. 10, A):		
Coal		2
Shale		1
Coal	2	3
Clay	-	6
Coal	. 2	0
Shale	1	4
Clay	5	0
Shale, grav	15	0
Coal, Upper Mercer (No. 3a):	10	U
Coal, bony		10
	•	
Coal	2	2
Clay	4	0
	135	5

The Lower Kittanning and Brookville coals are mined at this place, and plans are being made to work the Upper Mercer at an early date.

Tuscarawas and Coshocton counties.—The Brookville coal is commonly thin and unimportant in Tuscarawas County. In western Coshocton County it thickens and is an important source of fuel among the farmers in Jefferson, Bedford, and Newcastle townships, where it reaches a maximum thickness of 4 feet. The following section is reported by Orton:

Section of Brookville coal bed in Moore's mine, Jefferson Township, Coshocton County, Ohio.

Limestone, Putnam Hill. Shale, false roof	Ft.	in. 2
Coal		8
Shale		1
Coal	2	0
Shale		3
Coal	•	8
Clay.		
	3	10

The coal is at least of fair quality and by some is preferred to the cannel coal of the vicinity.

Muskingum, Perry, and Hocking counties.— The Brookville coal is found in the western portion of Muskingum County, but here it is less than 3 feet thick and hence is of little importance. Years ago a small mine was opened in this bed at Zanesville. The coal is found in Perry and Hocking counties, but it is thin and not mined.

Vinton County.—The Brookville coal attains workable thickness in Vinton County, where it has long been mined in Elk, Swan, Madison, and Clinton townships under the name Winter's coal or "Flint vein," the latter name being given because of the presence in places of a bed of flint between the two benches of coal. This coal varies considerably in thickness in this vicinity, as is shown by the following section and also by figure 10, B.

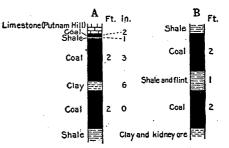


FIGURE 10.—Sections of Brookville (No. 4) coal bed in Ohio. A, Justus, Stark County; B, McArthur, Vinton County.

Section of Brookville coal bed at McArthur, Ohio.

Shale.	•	Ft.	in.
Coal	· · · · · · · · · · · · · · · · · · ·	$\dots 2$	0
Shale			3
Coal		2	0
Clay and kidney ore.			
		4	3

The coal was formerly worked at Zaleski for railroad shipment, but the mine was abandoned years ago. The coal varies considerably from place to place but is of fair quality for steam and domestic purposes.

Jackson County.—The Brookville coal is mined in a small way for railroad shipment in Milton Township, Jackson County.

Section of Brookville coal bed in mine of Minglewood Coal Co., sec. 24, Milton Township, Jackson County, Ohio.

	Ft.	in.
Coal	2	0
Clay	••	1
Coal		8
Shale, gray	1	4
Iron ore		2
Shale, gray	••	3
Coal		6
) · · · · ·		
	5	0

An analysis of the top layer of this coal shows 6.1 per cent of ash, 2 per cent of sulphur, and a heating value of 12,560 B. t. u.

Farther south in Jackson County the coal bed thins and has little or no value. Lawrence County.—The coal is found in Lawrence County, but it is thin and has never been worked except in the smallest way.

CLARION (NO. 4a) COAL BED.

General features.—The Clarion (No. 4a) coal bed is easily recognized by its position under the Vanport or "Ferriferous" limestone, and for that reason it is often known as the "limestone coal." The coal is open burning, moderately hard, and in northern Ohio it is in places a cannel. It contains shale or clay impurities, and hence is high in ash; sulphur content also is large. However, the coal is suitable for steam and domestic purposes, and the day is not far distant when it will be eagerly sought. The coal bed in southern Ohio is nearly always divided into three benches by shale or clay partings whose thickness ranges from less than 1 inch to a foot. In northern Ohio it is a solid bed without definite partings.

Although the coal can be easily traced across the State, it is not of value except in the two opposite parts, northeastern Ohio and the extreme southern part of the State.

Columbiana County.—In Columbiana County the coal is mined in places. In the valley of North Fork of Little Beaver Creek, about a mile below Lisbon, the coal ranges from 2 feet 8 inches to 3 feet 4 inches in thickness, and contains some layers of shale or pyrite. It is used for domestic and steaming purposes. A dark brittle limestone, which lies 5 to 7 feet above the coal has been designated the "Ferriferous." The following is Orton's section, slightly changed, of the strata in the vicinity of Lisbon:

Section of the strata in the vicinity of Lisbon, Ohio.

-	Ft.	in.
Coal, Upper Freeport (No. 7)	3	4
Clay		0
Limestone, Upper Freeport		0
Unseen	23	0
Sandstone	20	0
Coal, Lower Freeport (No. 6a)	1	0
Shale		0
Limestone, Lower Freeport	5	0
Sandstone, Freeport, and shale		0
Coal, Middle Kittanning (No. 6)		8
Sandstone	12	0
Coal, Lower Kittanning (No. 5)	1	4
Shale	37	0
Limestone, Vanport ("Ferriferous")	3	0
Coal, Clarion.	3	0
Clay		6
Coal	· 1	6

The Clarion coal is mined in the northern part of Columbiana County and is shipped from the Delmore mine, $1\frac{1}{2}$ miles west of Leetonia. The following section was measured in this mine:

Section of Clarion coal bed in Delmore mine, 1¹/₂ miles west of Leetonia, Ohio.

Shale.	5	<i>.</i> .	·	Ft.	in.
Coal				3	1
Shale, hard				1	3
Coal Shale, hard Coal					9
Clay				12	0
				17	1

The coal has no regular partings, but shale and pyrite bands are not uncommon. The product of the mine is used largely for locomotives. The bench below the hard shale is not mined. It is reported to range from 6 to 12 inches in thickness but in places to be wanting. The Lower Kittanning or No. 5 coal was formerly mined in this vicinity.

The Clarion coal has long been mined in the vicinity of Canfield, Mahoning County, where it is a cannel and was formerly distilled for illuminating oil. Newberry says:

It is a very variable seam so far as regards thickness and character but is almost always present in one or another of its phases at the horizon where it belongs. In some localities it is 6 feet in thickness, all cannel coal of good quality; in others it is a remarkably pure bituminous coal $2\frac{1}{2}$ to 3 feet thick, while more generally it is found to have a thickness of about 3 feet, of which 6 to 10 inches of the upper part is cannel.

This coal bed has never been mapped in Columbiana and Mahoning counties, but it appears to occupy a large area and may be looked on as a reserve that will be eagerly sought when the thicker coal beds are a thing of the past.

The Clarion coal can be followed in outcrop from Columbiana County southwest to Vinton, where it again attains workable thickness. Between these distant counties the coal rarely if ever measures 2 feet in thickness and generally is represented by only a streak.

demand.

The coal is above drainage in the western half of Lawrence County and is exposed in numerous places, especially in the northern part. The Vanport ("Ferriferous") limestone is well developed there, and by its aid the identification of the coal is easy.

Section of Clarion coal bed from mine of J. R. Edwards, sec. 23, Washington Township, Lawrence County, Ohio. (See for 11 B)

[566 ng. 11, D.]		
Limestone, Vanport ("Ferriferous").	Ft.	in.
Coal, upper bench	. 1	0
Shale		5
Coal, middle bench	. 1	6
Shale		2
Coal, lower bench		6
Clay.		
	3	7

The section shows only 3 feet of coal, but others in the county (see fig. 11, A) show as much as 4 feet 4 inches.

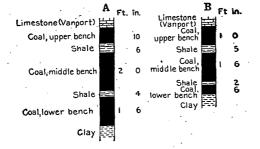


FIGURE 11.-Sections of Clarion (No. 4a) coal bed in Lawrence County, Ohio. A, Decatur Township; B, Washington Township.

The proximate analysis of a sample from this mine gives moisture 6.0, volatile matter 39.1, fixed carbon 43.0, and ash 11.9 per cent. The ultimate analysis gives carbon 63.32, hydrogen 5.26, oxygen 13.24, nitrogen 1.22, sulphur 5.10, and ash 11.86 per cent. The heating value is 11,730 B. t. u.

Scioto County .-- In Scioto County the Clarion coal is limited to Bloom Township and is worked for railroad shipment in a single mine. The coal is similar in all respects to that in Lawrence County.

Jackson County.-Jackson County contains a large area of Clarion coal in its eastern tier of townships, Madison, Bloomfield, and Milton, and in each of these the coal is mined for railroad shipment as well as for use by farmers.

better coal the Clarion will be more and more in Section of Clarion coal bed in Pittinger mine, Wellston, Jackson County, Ohio.

[See fig. 12, A.]	Ft.	in.
Coal, upper bench.		$11\frac{1}{2}$
Shale.		9
Coal, middle bench	1	4
Shale.		14
Coal, lower bench	. 1	2
Clay.		
	4	4

The proximate analysis of a sample from this mine shows moisture 5.3, volatile matter 41.0, fixed carbon 45.3, and ash 8.4 per cent. An

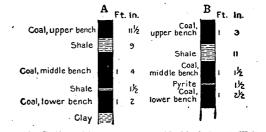


FIGURE 12 .- Sections of Clarion (No. 4a) coal bed in Ohio. A, Wellston, Jackson County; B, Wilkesville, Vinton County.

ultimate analysis of the same sample gave carbon 66.52, hydrogen 5.50, oxygen 14.58, nitrogen-1.28, sulphur 3.72, and ash 8.40 per cent. The heating value is 12,290 B. t. u.

Vinton County.—Vinton County is the third source of Clarion coal, but the known workable areas are restricted to Wilkesville and Vinton townships, where it is mined and shipped on the Hocking Valley Railway. The limestone and coal are well exposed along Raccoon Creek, but east of this stream the coal in a short distance dips below drainage level.

Section of Clarion coal bed in Lawler mine, Minerton, Vinton County, Ohio.

	Ft.	in.
Coal, upper bench	1	$6\frac{1}{2}$
Shale		$6\frac{1}{2}$
Coal, middle bench	1	2
Shale		11
Coal, lower bench, including a pyrite band	l	
near bottom	1	1
Clay.		
	4	51

The proximate analysis of a sample from this mine shows moisture 4.5, volatile matter 40.1, fixed carbon 46.5, and ash 8.9 per cent; the ultimate analysis shows carbon 67.17, hydrogen 5.44, oxygen 13.03, nitrogen 1.28, sulphur 4.23,

and ash 8.85 per cent. The heating value is 12,430 B. t. u. The character of the coal bed at Wilkesville is shown by figure 12, B.

LOWER KITTANNING (NO. 5) COAL BED.


General features .- The Lower Kittanning (No. 5) coal bed may readily be traced across the State from Columbiana County to Lawrence County. However, it is not everywhere of minable thickness according to present standards, and in fact is not now one of the largest sources of coal in Ohio. The general group of beds of which it is a part is one of great value, for a short distance below it lies the Vanport or "Ferriferous" limestone and ore, the former used in making Portland cement and the latter a source of iron for blast furnaces years ago. More important by far, however, than these is the great bed of clay that directly underlies the coal and that is so extensively used in the clay industries of eastern Ohio. About 25 feet above the Lower Kittanning coal lies the Middle Kittanning bed, and this is one of the two most important coals in Ohio, its only rival being the Pittsburgh bed. Between the two Kittanning coal beds there is found in places a bed of clay or shale that is suitable for the manufacture of clay wares. The sequence of these beds is as follows:

General sequence of the Middle and Lower Kittanning coal beds and underlying strata in Ohio.

Middle Kittanning (No. 6) coal. Middle Kittanning clay. Shale or sandstone. Lower Kittanning (No. 5) coal. Lower Kittanning clay. "Ferriferous" iron ore. Vanport ("Ferriferous") limestone.

Columbiana County.—The Lower Kittanning coal was formerly mined in a large way at Leetonia, Columbiana County, and was used for making coke for local blast furnaces. The following is Orton's section and comment on the coal at this place:

Section of Lower Kittanning coal bed at Leetonia, Ohio.



12

73210-17-2

The coal is found in two benches, the lower of which is much the purer. The upper bench often becomes slaty and cannel-like, and must then be rejected. The bottom coal, which is also called the Smith coal, is a cementing coal of pronounced character, but the upper bench never has this quality. * * * The bottom coal is also an exceptionally good fuel for rolling mill use. It burns with a bright blaze and gives out its heat quickly.

The area of the Leetonia field is small and the coal has not been mined for years except locally for domestic purposes. When the field was visited in 1915 not a mine was in operation, though one was being opened for local use near Washingtonville, where the section given in figure 13, A, was measured.

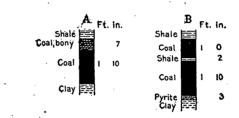


FIGURE 13.—Sections of Lower Kittanning (No. 5) coal bed in Ohio. A, Washingtonville, Columbiana County; B, Pike Township, Stark County.

Carroll, Stark, and Tuscarawas counties.— From Columbiana County the Lower Kittanning coal can be followed southwest through Stark and Carroll counties into the adjacent corner of Tuscarawas County. In Pike Township, Stark County, it has the thickness and character shown in figure 13, B. It is worked along Big Sandy Creek in the northwest corner of Carroll County, and it constitutes the well-known Mineral City bed in Tuscarawas County.

Section of Lower Kittanning coal bed from Huff Run mine No. 1, Mineral City, Ohio.

See fig. 1-	4. A.I

Shale, dark.		0.	,	 ·							Ft.	
Coal	 	١.		 	 							
Coal, bony	 			 	 		 •					
Coal												
"Soot"	 ÷.,			 	 							
Coal	 			 • • •	 		 ۰.				3	
Pyrite												
Coal												
"Soot"												
Coal	 			 • • •	 		 •	• •				
Coal, bony	 		• •	 	 		 •		-			
Coal	 	:.	• •	 • •	 	••	 •			•••		
Clay:					•						· ·	
											3	

 $\frac{6}{10+}$ The proximate analysis of a sample from $\frac{10+}{10+}$ this mine gave moisture 5.3, volatile matter

38.7, fixed carbon 48.3, and ash 7.7 per cent; Zanesville and Newton Township. The Zanesthe ultimate analysis gave carbon 69.75, hydrogen 5.46, oxygen 12.65, nitrogen 1.18, sulphur 3.25, and ash 7.71 per cent. The heating value is 12,900 B. t. u.

The rocks in the vicinity of Mineral City have been disturbed by crustal movements and form a prominent syncline, which of course has its effect on mining. Orton says: "There is no known portion of the coal field of Ohio where there has been a tithe of the disturbance that occurs in the vicinity of Mineral Point [Mineral City]."

The coal is mined by stripping for railroad shipment on the Hagg farm in Sandy Township, $2\frac{1}{2}$ miles east of Sandyville, where the thickness ranges from 4 to 5 feet and the structure of the bed is similar to that recorded in the preceding section. The coal in this part of Tuscarawas County manifestly contains some impurity, but its heating value is good, and it ranks well as a steam producer. It is extensively used in burning clay wares. From Sandy Township the Lower Kittanning coal can be followed southwest across the county. It has been mined in both large and small ways between Mineral City and Canal Dover, but southwest from Canal Dover it is thin and has little value. The coal is of little or no importance in Holmes and Coshocton counties.

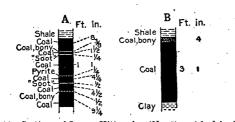


FIGURE 14.-Sections of Lower Kittanning (No. 5) coal bed in Ohio A, Mineral City, Tuscarawas County; B, Toronto, Jefferson County.

The lower Kittanning coal is also mined in a small way in the bluffs of Ohio River in Jefferson County. A section of the bed at Toronto is represented in figure 14, B.

Guernsey County.—In Guernsey County the Lower Kittanning coal is found in the valley of Wills Creek for several miles south of Kimbolton and is reported to have a thickness as great as 4 feet 9 inches.

Muskingum County.-The Lower Kittanning coal is not of great importance in Muskingum County and as far as now known is of workable thickness in only two areas, the vicinity of

ville area is small and the coal is known as the "4-foot bed." It has long been used at Zanesville for domestic and other purposes and is rated as a good fuel.

Section of Lower Kittanning coal bed in old Harper mine near Zanesville, Ohio.

·	Ft. :	in.
Coal	1	0
Parting		
Coal	$^{\prime}2$	0
Shale		1
Coal		
	4	9

Newton Township forms the southwestern corner of Muskingum County, and the Lower Kittanning coal is there of importance.

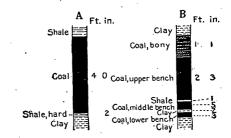


FIGURE 15 .- Sections of Lower Kittanning (No. 5) coal bed in Ohio. A, Redfield, Perry County; B, Milton Township, Jackson County.

Perry County.—The coal extends from Muskingum into northeastern Perry County, where it is mined at Redfield (fig. 15, A) and a mile or two east of New Lexington for railroad shipment and for local use, and is locally known as the Lower New Lexington or 4-foot bed. The coal in places is without partings and may be free from dirt, but the floor rises and falls, causing the thickness of the bed to vary.

Section of Lower Kittanning coal bed in Copelin mine, sec. 2, Pike Township, Perry County, Ohio.

,		/	0			
Shale.					Ft.	in.
Coal, upper h	ench			. 		6 [·]
Coal, horn ¹ .						1
Coal, middle						0
Parting						12
Coal, lower b	ench				1	9
Clay.						
					3	$4\frac{1}{2}$

The proximate analysis of a sample from this mine gave moisture 6.8, volatile matter 35.2, fixed carbon 47.8, and ash 10.2 per cent; ultimate analysis gave carbon 64.78, an

¹ The term "horn coal" here means an impure cannel but is used by some to designate any lean, impure coal or bone.

hydrogen 5.26, oxygen 13.86, nitrogen 1.22, sulphur 4.72, and ash 10.16 per cent. The heating value is 11,860 B. t. u.

The coal underlies the southern townships of the county and has been mined for local use at several places. Perry County contains a large acreage of the Lower Kittanning coal of suitable thickness and quality for mining in a large way, but its development has been retarded by the presence of the Middle Kittanning bed, which is thicker and generally more desirable.

Hocking, Vinton, and Jackson counties.— The Lower Kittanning coal is thinner and of smaller value in Hocking County and still less so in Vinton County, but it thickens in eastern Jackson County, where it is mined in a small

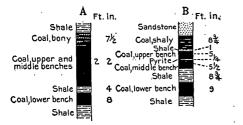


FIGURE 16.—Sections of Lower Kittanning (No. 5) coal bed in Lawrence County, Ohio. A, Etna, Elizabeth Township; B, Coalgrove, Perry Township.

way for railroad shipment. The bed is irregular but ranges from 3 to 4 feet in thickness over hundreds, perhaps thousands of acres. A section of the coal bed in Milton Township is represented in figure 15, B.

Lawrence County.—The coal is still more valuable in Lawrence County, across which it can be readily traced to Ohio River, in whose bluff it is mined at Coalgrove. A section of the coal bed at this place is shown in figure 16, B. It is worked in Washington, Decatur, Elizabeth, Upper, and Perry townships. It is rated at its best in Elizabeth Township.

Section of Lower Kittanning coal in Hocking Coal Co.'s mine No. 2, Etna station, Elizabeth Township, Lawrence County, Ohio.

[See fig. 16, A.]		
Shale.	Ft.	in.
Coal, bony		$7\frac{1}{2}$
Coal, upper and middle benches		2
Shale, gray		4
Coal, lower bench		8
Shale.		

3 91

The proximate analysis of a sample from this mine shows moisture 8.1, volatile matter 34.5, fixed carbon 47.7, and ash 9.7 per cent; an ultimate analysis gives carbon 65.54, hydrogen 5.44, oxygen 15.95, nitrogen 1.23, sulphur 2.13, and ash 9.71 per cent. The heat value is 11,930 B. t. u.

The coal is open burning, rather soft, moderate in ash and sulphur. It makes a fair coke but is not used for that purpose. It is well adapted for steam and domestic uses and is the main reliance of the city of Ironton. The field is the most valuable one of this bed in Ohio, and the coal is extensively mined for railroad shipment.

MIDDLE KITTANNING (NO. 6) COAL BED.

The Middle Kittanning (No. 6) coal, on account of its quantity and quality, is the most valuable in Ohio. It is found along the State line in Columbiana County and can not only be followed with ease across the State to Lawrence County on Ohio River but it is workable in every county where it should appear above drainage and in most of them on a large scale. The bed lies 20 to 35 feet above the Lower Kittanning coal and is generally easily identified.

Columbiana County.—The Middle Kittanning cóal underlies much of the eastern and southern parts of Columbiana County, and its relations to lower beds are well shown in the following section measured by Orton:

Section at Robbinsville, Ohio.

Sandstone, Freeport ("Lower Freeport") 20 0 Coal, Middle Kittanning (No. 6) 8 Sandstone and shale 15 0 Coal, Lower Kittanning (No. 5) 1 4 Shale and ore nodules 40 0 "Draw slate" 1 0 Coal, Clarion (No. 4a) 3 0 Clay 4 0 Coal 1 8 86 8 86	•	Ft. 1	ın.
Sandstone and shale	Sandstone, Freeport ("Lower Freeport")	20	0
Sandstone and shale	Coal, Middle Kittanning (No. 6)		8
Shale and ore nodules			
"Draw slate"	Coal, Lower Kittanning (No. 5)	1	4
Coal, Clarion (No. 4a)	Shale and ore nodules	40	0
Clay	"Draw slate"	1	0
Clay	Coal, Clarion (No. 4a)	- 8	0
	Coal	. 1	8
		00	0

The coal bed in Columbiana County is less than 3 feet thick and has not been worked in a large way, but it has been mined for local use in Dry Run near East Liverpool. The coal is clean, of good quality, mines with much lump, and has an excellent reputation. Section of Middle Kittanning coal bed at mouth of Dry Run, Columbiana County, Ohio.

[See fig. 17, A.] Shale. Ft. iz	n
Coal, impure.	4
Coal 1	6
	0
Shale	3
Coal, impure	4
Clay.	-

A sample taken at this place showed 4.6 per cent ash, 1.76 per cent sulphur, and has a heating value of 14,020 B. t. u., which compares favorably with that of the best coals mined in Ohio.

Along Yellow Creek in the southern part of the county the Middle Kittanning coal has also been mined and is there known as the Hammondsville strip vein. It is thin and can not compete with large beds.

Stark County.—The Middle Kittanning coal extends from Columbiana County west into

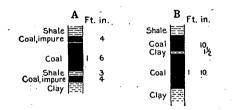


FIGURE 17.—Sections of Middle Kittanning (No. 6) coal bed in Ohio. A, East Liverpool, Columbiana County; B, Nimishillen Township, Stark County.

Stark, where it has workable thickness in the eastern and southern townships. At Waynesburg, in the southeast corner of Sandy Township, the bed has the following structure:

Section of Middle Kittanning coal bed in mine of Whitacre Fire-proofing Co., Waynesburg, Ohio.

Shale.		Ft.	in	
Coal	· · · · · · · · · · · · · · · · · · ·	 . 1	1	
Clay and pyrite		 . 1	$1\frac{1}{2}$	
Clay.		~		
	`	3	11	,

A sample taken at this place showed 8.2 per cent ash, 2.66 per cent sulphur, and a heating value of 12,560 B. t. u. The coal is mined for railroad shipment in Osnaburg Township and was formerly worked on this scale in the Nimishillen Valley, south of Canton, where the bed ranges from 2 to 3 feet in thickness and is divided into two benches by a clay or shale parting about 2 inches thick, as shown in figure 17, B, which is a section of this bed measured in Nimishillen Township. The area of Middle

Kittanning coal in Stark County is large, and in the not distant future the coal will be extensively mined.

Carroll County.—In Carroll County, which lies south of Columbiana and Stark counties, the Middle Kittanning coal is above drainage in Rose and Brown townships, where it has long been mined in a small way but does not appear to be of great value.

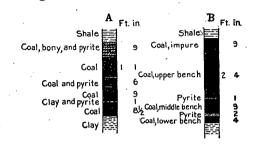


FIGURE 18.—Sections of Middle Kittanning (No. 6) coal bed in Tuscarawas County, Ohio. A, Somerdale, Fairfield Township; B, Gnadenhutten, Clay Township.

Tuscarawas County.—Tuscarawas County, one of the large coal-producing counties of Ohio, derives probably 90 per cent of its fuel from the Middle Kittanning bed. The mines, which are not evenly distributed, are grouped in four districts—Valley Junction, east of New Philadelphia, south of New Philadelphia, and Uhrichsville. However, the Middle Kittanning coal bed is not restricted to these districts, but is found in every township in the county and has

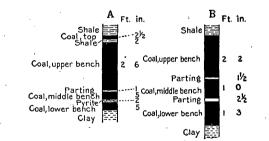


FIGURE 19.—Sections of Middle Kittanning (No. 6) coal bed in Tuscarawas County, Ohio. A, Auburn Township; B, Goshen Township.

been mined in all except Perry. In the northwestern part of the county, however, it lies so near the hilltops that its area is small. Moreover, it is thin in that region, generally not exceeding 3 feet; whereas in those parts where it is most extensively mined it is 3 feet 6 inches to 5 feet thick, and, according to Orton, is of superior quality. The coal, which in Stark County consists of two benches, consists of three in most places in Tuscarawas County. The character of the Middle Kittanning coal bed in this county is represented by figures 18 and 19. Section of Middle Kittanning coal from Medville & Goshen Coal Co.'s mine, Warwick Township, Tuscarawas County, Ohio

Shale.	Ft.	in.
Coal, bony		9
Coal, upper bench	1	9
Parting		12
Coal, middle bench		7
Parting		$2\frac{1}{2}$
Coal. lower bench	1	8
Clay		
	5	0

A sample obtained in this mine, upon analysis, shows moisture 4.1, volatile matter 41.6, fixed carbon 49.1, and ash 5.2 per cent. Its ultimate analysis shows carbon 72.45, hydrogen 5.57, oxygen 12.10, nitrogen 1.42, sulphur 3.25, and ash 5.21 per cent. The heat value is 13,200 B. t. u. An average of 16 samples from various parts of the county shows thickness 3 feet 7 inches, ash 7.3, moisture 4.3, sulphur 3.85 per cent, and heat value 12,800 B. t. u.

The Middle Kittanning coal in Tuscarawas County has moderate strength and is suitable for domestic use, but its great market is for steam production. The quantity of the coal is large, and the county will be an important source of fuel for many years.

Coshocton County.—Coshocton County, which lies southwest of Tuscarawas, contains a large

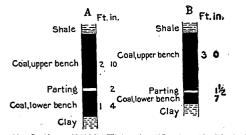


FIGURE 20.—Sections of Middle Kittanning (No. 6) coal bed in Coshocton County, Ohio. A, Franklin Township, B, Virginia Township.

area of the Middle Kittanning coal in the southeastern part. The coal is extensively worked for railroad shipment near Muskingum River below Coshocton and southeast of that town in Lafayette Township. The coal in the southern part of the county consists generally of two benches with a parting near the bottom ranging from 1 inch to 2 inches in thickness, as shown in figure 20, A and B, and figure 21, A. In the northern part of the county it is in places free from partings, as shown in figure 21, B

An average of 11 samples from various parts of the county shows thickness 3 feet 2 inches, ash 6.8, moisture 5.5, sulphur 3.82, and heat value 12,560 B. t. u. These figures show that the coal is similar to that of the same bed in Tuscarawas County. Incidentally, the coal is used for the same purposes.

Guernsey County.—The coal is mined for railroad shipment in the northwest corner of

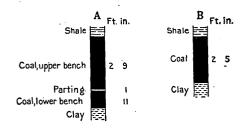


FIGURE 21.—Sections of Middle Kittanning (No. 6) coal bed in Coshocton County, Ohio. A, Jackson Township; B, Clark Township.

Guernsey County and also a short distance north of the county seat, Cambridge.

Muskingum County.—The Middle Kittanning coal underlies nearly the whole of Muskingum County east of Muskingum River and parts of Harrison, Brush Creek, Newton, and Perry townships west of the river. Its area is therefore large. However, it passes below drainage in Rich Hill, Union, and southern Highland townships, and very little is known of it in that territory. It is mined for local use in every township where it should appear above drainage and for railroad shipment on the west side of Muskingum River.

Orton says:

The seam falls short of 3 feet in parts of the field, and it nowhere yields fully 4 feet of coal, but it holds, with surprising steadiness, a measure ranging from 30 to 42 inches of coal. Its structure, too, is maintained with great regularity over large areas.

The coal bed, as shown by the following section, consists of two benches separated by a thin layer of shale or clay:

Section of Middle Kittanning coal bed in Birkhimer mine, Madison Township, northern Muskingum County, Ohio.

[See fig. 22, A.]		
Shale.	Ft.	in.
Coal, upper bench	2	1
Parting		15
Coal, lower bench		7
Clay.		
	2	<u>9</u> 날

Section of Middle Kittanning coal bed in Walnut Hill Coal | Perry County; parts of Ward, Green, and Starr Co.'s mine, sec. 13, Brush Creek Township, Muskingum County, Ohio.

	Ft.	in.
Shale	 · 20	0
Coal, upper bench	 . 1	7
Parting		12
Coal, lower bench	 . 2	0
Clay.	 	
	23	73

A sample obtained in this mine gave, in proximate analysis, moisture 5.1, volatile matter 39.7, fixed carbon 45.4, and ash 9.8 per cent;

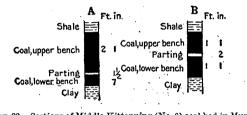


FIGURE 22.-Sections of Middle Kittanning (No. 6) coal bed in Muskin gum County, Ohio. A, Madison Township; B, Harrison Township. and in ultimate analysis carbon 65.74, hydrogen 5.32, oxygen 12.49, nitrogen 1.14, sulphur 5.54, and ash 9.77 per cent. The heat value is 12,240 B. t. u. Figure 22, B, shows the character of the bed in Harrison Township.

Perry County.—The Middle Kittanning coal is found wherever due in the eastern half of Perry County, and in normal structure and thickness except in the southern tier of townships, where it thickens and forms part of the Hocking Valley coal field. The structure and thickness of the bed in the northern part of the county are shown in figure 23, A, and in the central part in figure 23, B. North of these southern townships its area is large and its thickness, structure, and quality are similar to those prevailing in Muskingum County. Throughout this area the coal is extensively mined for railroad shipment as well as for local use.

The thickness and quality of the coal between Muskingum River and the Hocking Valley field are well shown in the following average of 10 measurements and samples: Thickness 3 feet 4 inches, ash 8.4, moisture 5.9, sulphur 3.72 per cent, and heat value 12,310 B. t. u.

Hocking Valley field.-The Hocking Valley coal field, as outlined by Orton, consisted of those parts of Perry, Hocking, and Athens counties where the Middle Kittanning bed is 5

townships, Hocking County; and parts of Trimble, Dover, York, Waterloo, Athens, and Canaan townships, Athens County. Orton computed the area of the field at about 94,000 acres. Recent drilling by F. A. Ray has brought to light much additional information regarding this coal bed and has materially changed Orton's southern limit, which is now placed approximately 2 miles south of Athens and 1 mile south of New Marshfield and Mineral, and his western limit, which is now placed near the outcrop of the coal. It must not be understood, however, that within these boundaries the coal everywhere equals or approaches 5 feet in thickness, for in many places it is less and in large areas it is cut out entirely. The greatest change is along the eastern border, which is marked by the "faulted" or barren area that in the main lies just east of the valley of Sunday Creek. The map (Pl. III) by F. A. Ray shows for the first time the Jumbo "fault," which is not a fault at all in the technical sense but an area where the coal is cut out by sandstone or other rock. The cutting appears to have been the work of streams whose current

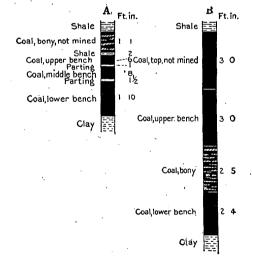
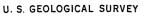


FIGURE 23.-Sections of Middle Kittanning (No. 6) coal bed in Perry County, Ohio. A, Harrison Township; B, Pike Township.

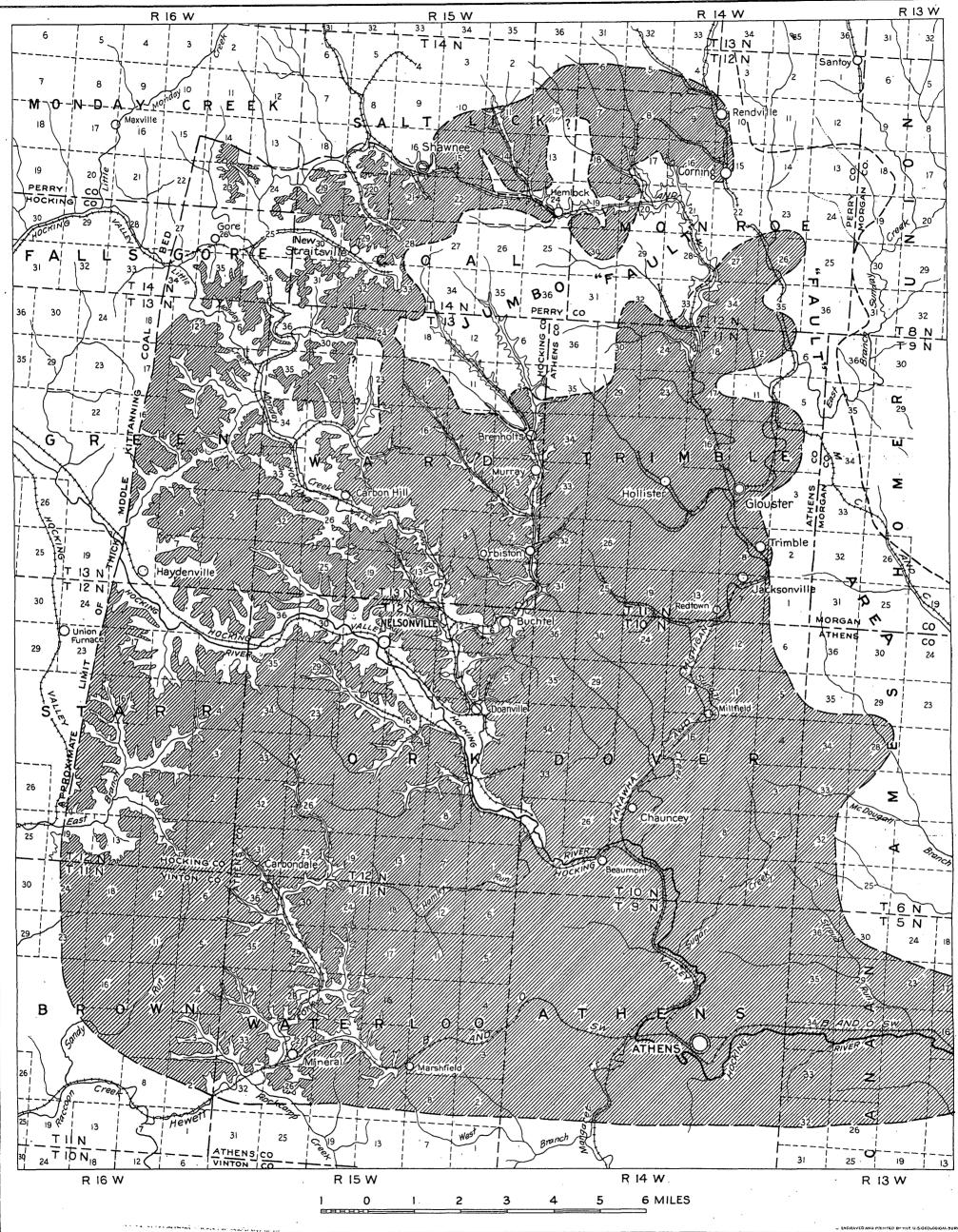
swept away the accumulated vegetal material and deposited in its place sand or mud. Lack of definite knowledge as to the location and extent of this "fault" has caused heavy financial losses to mining companies.

The coal comes in again just east of the fault in Homer, Union, and Marion townships, but feet or more in thickness. This includes parts it is thin in this area, which is not generally of Coal, Salt Lick, and Monroe townships, regarded as a part of the Hocking Valley field.

52



PROFESSIONAL PAPER 100 PLATE III



MAP OF THE HOCKING VALLEY COAL FIELD (MIDDLE KITTANNING OR NO. 6 COAL BED), SOUTHEASTERN OHIO By F. A. Ray Broken line in Homer, Union, and Monroe townships marks eastern limit of "faulted" area; coal bed east

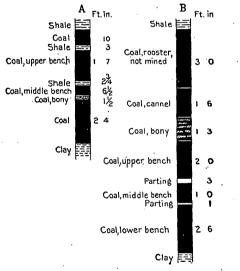
of that line is thin and not generally regarded as a part of the Hocking Valley field

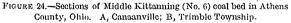
Section showing relations of Middle Kittanning coal to strata above and below, in Hocking Valley coal field, Ohio.

, , , , , , , , , , , , , , , , , , ,	Feet.
Limestone, Cambridge	. 1
Shale	
Brush Creek shale member:	
Limestone	. 2
Shale	. 16
Limestone	. 1
Sandstone, shaly	
Coal, Mahoning, thin.	
Clay and shale	. 4
Sandstone, Mahoning	
Coal, Upper Freeport	. 3
· Clay, Upper Freeport	
Limestone (Upper Freeport), ore; sandstone, and shale	45
Coal, Lower Freeport	. 2
Clay, limestone (Lower Freeport), and sandstone (Free	!-
port)	
Coal, Middle Kittanning	. 5
Clay, shale, and ore	. 30
Coal, Lower Kittanning	
Clay and shale	
Limestone, Vanport ("Ferriferous").	
	250

Concerning the structure of the coal bed in this field Orton says:

In structure, the Hocking Valley coal always has the three benches of the normal Middle Kittanning seam, with





some addition of its own. In other words, the Great vein consists of the normal, three-bench seam of Middle Kittanning age, covered and reinforced by a Hocking Valley supplementary seam, the latter consisting of one or two or more benches. The supplementary seam is separated from the original seam by a thin shale parting, which is often disregarded in mining, but which is for the most part distinctly recognizable when looked for.

This "supplementary seam" is known among engineers and miners as the roof or "Rooster" coal. Early efforts in the northern part of the field to market it were failures but later trials were more successful. The coal is very high in ash, but is said to have good heating value and to be easily ignited. Moreover it stands transportation unusually well, and this and its

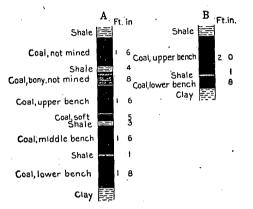


FIGURE 25.—Sections of Middle Kittanning (No. 6) coal bed in Athens County, Ohio. A, Dover Township; B, Waterloo Township.

ease of ignition has secured for it a market for domestic purposes in the Northwest. However, this part of the bed has never been successfully mined except in the vicinity of Corning, Rendville, Congo, Shawnee, and New Straitsville, all in the northern part of the Hocking Valley field. Farther south the "supplementary seam" has more shale and can not be marketed. The coal bed as a whole is thickest in southern Perry County, where it measures locally as much as 15 feet.

The character and thickness of the Middle Kittanning coal bed in Athens County is shown in figures 24 and 25 and by the following sections. The first is from the Sunday Creek Valley and the second from the western side of the field.

ļ	Section of Ma	iddle	Kitt	tanning co	oal bed in mi	ne of Con	ntinental
	Coal Co.,	sec.	8,	Trimble	Township,	Athens	County,
ļ	Ohio.				- /		

Shale.	Ft.	in.
Coal, supplementary bench, rejected	4	6
Coal, bony	1	3
Coal, upper bench	2	0
Shale parting		3
Coal, middle bench		0
Shale parting		1
Coal, lower bench	2	6
Clay.	<u></u>	

The proximate analysis of a sample from this mine shows moisture 7.3, volatile matter 32.4, fixed carbon 53.6, and ash 6.7 per cent; the ultimate analysis shows carbon 69.46, hydrogen 5.45, oxygen 16.16, nitrogen 1.34, sulphur 0.86, and ash 6.73 per cent. The heat value is 12,410 B. t. u.

Section of Middle Kittanning coal bed in mine of Continental Coal Co., sec. 4 or 5, Ward Township, Hocking County, Ohio.

Shale:	Ft.	in.	
Coal, supplementary bench, rejected	2	0	
Parting		3	
Coal, top bench	3	0	
Parting		5	
Coal, middle bench	. 1	5	
Parting		1	4
Coal, lower bench	2	1	
Clay.			
	9	3	

A proximate analysis of a sample from this mine shows moisture 7.6, volatile matter 34.0, fixed carbon 52.6, and ash 5.8 per cent; and an ultimate analysis shows carbon 70.05, hydrogen 5.52, oxygen 16.39, nitrogen 1.42, sulphur 0.77, and ash 5.85 per cent. The heat value is 12,510 B. t. u. The character of the coal bed in Hocking County is shown in figure 26, A.

The composition of the coal is shown by the following average of 8 analyses of samples from various parts of the Hocking Valley field to be ash 6.2, moisture 7.3, and sulphur 1.22 per cent. The heating value is 12,500 B. t. u.

These figures show but little difference in composition from that of the coal in Coshocton, Tuscarawas, Muskingum, and northern Perry counties, and in fact regularity in composition is one of the characteristics of the bed. The coal of the Hocking Valley field is open burning, low in sulphur, and moderate in ash. It was formerly used in the raw state in making pig iron, but that practice was long ago discontinued. The fuel has had a large sale for domestic purposes, but the great demand has always been for steam production. The coal is fairly hard and tough and so stands transportation relatively well. This quality has won for it a good market in the Northwest.

In early days coal was shipped north from this field by canal, but the quantity was relatively small. In 1869 the Hocking Valley Railway was completed to Columbus and in mined for railroad shipment in the triangle

These lines gave a good outlet to Columbus, where connections were made with other roads. When, a few years later, these lines were extended to Toledo the market was greatly expanded and the Hocking Valley field became one of the largest producers in this country. The figures below show the production of Perry, Hocking, and Athens counties, and that of the Hocking Valley field would not be notably smaller.

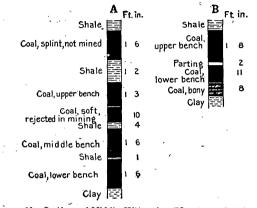


FIGURE 26 .- Sections of Middle Kittanning (No. 6) coal bed in Ohio. A, Ward Township, Hocking County; B, Swan Township, Vinton County.

Coal production for certain years of Perry, Hocking, and Athens counties, in short tons.

1883	· · · · · · · · · · · · · · · · · · ·	3, 439, 873
1890		4, 446, 299
1900		7, 166, 916
1913		8, 824, 820
1914		5, 716, 203
1915		4, 921, 493

The zenith of the field's prosperity has been passed, though it will be a large producer for perhaps another half century. Within the last 15 years extensive efforts with the drill have been made to find new areas of coal under cover to the east and south, but the results have not been wholly successful. The best area discovered by this work is at Canaanville, 6 miles east of Athens, where the coal, found at a depth of 412 feet, is about 5 feet thick and has the normal structure and composition of the bed in the Hocking Valley field. It appears to be a lens-shaped block of coal and not a continuous bed, and other areas that have been discovered thus far also seem to lack continuity.

The Middle Kittanning coal extends southwest from the Hocking Valley field and is 1880 the Toledo & Ohio Central Railway. formed by Hocking River on the north, the Baltimore & Ohio Railroad on the south, and the western boundary of Athens County. In places in the northern part of this area the coal bed has the same thickness and structure that it has in the Hocking Valley field, but elsewhere it is thinner and has only two or three benches. In other words, the "supplementary" bench is not present.

Vinton County.—The Middle Kittanning coal underlies a large part of the eastern half of Vinton County and has been mined for railroad shipment at widely different points, Moonville near the Athens County line, Zaleski, and north of McArthur. The thickness and structure of the bed in this county are well shown in the following sections:

Section of Middle Kittanning coal bed at Moonville, Ohio.

Coal, bony.	Ft.	in.
Clay		4
Coal	. 2	4
Shale or clay		2
Shale or clay Coal	•	5
	3	3

Section of Middle Kittanning coal bed in Cherry mine, sec. 3, Swan Township, Vinton County, Ohio.

[See fig. 26, B.]

Shale.	Ft.	in.
Coal, upper bench	. 1.	8
Parting		2
Coal, lower bench		11
Coal, bony		8

A proximate analysis of a sample of coal from this mine shows moisture 4.9, volatile matter 39.2, fixed carbon 45.8, and ash 10.1 per cent; an ultimate analysis shows carbon 66.26, hydrogen 5.40, oxygen 12.71, nitrogen 1.23, sulphur 4.25, and ash 10.15 per cent. The heat value is 12,320 B. t. u. Although the heat value of this coal is fairly good, its percentages of ash and sulphur are high.

Section of Middle Kittanning coal bed on the Baltimore & Ohio Railroad at Zaleski, Ohio.

Shale.		Ft.	in.
Coal, top bench	 	1	5
Parting	•		4
Coal, middle bench	 	1	8
Parting	 • •		1
Coal, lower bench			
· · · · ·	-		

The coal is thin in the southern part of Vinton County and is not mined for shipment, but near Hamden it is worked for burning brick.

Jackson, Gallia, and Lawrence counties.—The Middle Kittanning coal is found well up in the hills in the eastern tier of townships in Jackson County, where it usually ranges from 18 to 24 inches in thickness. It crosses Greenfield Township of Gallia County, where it has the character shown in figure 27, A. It can be readily traced across Lawrence County, though it is too thin to be of much value. It outcrops along Symmes Creek and its western tributaries, but it exceeds 2 feet 6 inches in thickness in few places. It has long been mined for local use at Sheridan on Ohio River, where it measures 2 feet 10 inches to 4 feet and is without partings. A section of the coal bed in this locality is shown in figure 27, B. Above this bed, forming the roof, are a few inches of shale

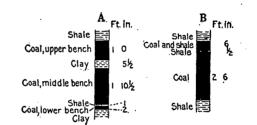


FIGURE 27.—Sections of Middle Kittanning (No. 6) coal bed in Gallia and Lawrence counties, Ohio. A, Greenfield Township; B, Perry Township.

and coal. An analysis of a sample from this place shows 10.9 per cent ash, 3.32 per cent sulphur, and a heating value of 11,930 B. t. u.

LOWER FREEPORT (NO. 6a) COAL BED.

The Lower Freeport (No. 6a) coal is of little value in Ohio and is worked in a fairly large way only at Steubenville. The coal as a rule lies 30 to 60 feet above the Middle Kittanning bed, whose prominence makes identification easy.

The Lower Freeport bed was once mined near Lisbon and was known locally as the Whan coal. Its thickness was as much as 5 feet, but its area was small. Southeast, toward East Liverpool, the coal is thinner, being 2 feet or less, and in places is represented by shalé only. It has been mined in a small way along Yellow Creek, where it is known as the Roger coal, and has in places a thickness in excess of 3 feet. South of the mouth of Yellow Creek the Lower Freeport coal has been opened at many places in the hills facing the Ohio Valley, where its thickness is 30 inches or more.

The Lower Freeport coal is mined in the | Core-drill and well-record data show a large vicinity of Steubenville under the name Steubenville Shaft coal. The first shaft was sunk in 1855, and the coal was reached at a depth of about 187 feet. Since that time mining has been in progress, but coal is no longer shipped.

Section of Lower Freeport coal bed under Steubenville, Ohio.

[See fig. 28, A.]	
Shale. Ft.	in.
Coal 3	0
Parting	7
Coal	10
Clay.	
	10월

Although the bed in places attains a thickness of 5 feet, its usual measurement is about 4 feet. The coal is clean, has a bright luster, mines in small pieces, and cokes. It was formerly used rather extensively for coking, but it could not compete with the famous product from Connellsville, Pa., and most of the ovens fell into decay; only a few are now in use. The coal has had a large use in rolling mills, and the La Belle Iron Works operates a mine for its own supply. It is a good steam fuel and has long had a market in Steubenville for domestic purposes.

The limits of the Steubenville field are not known, but the coal has been reached by shafts as far south as Rush Run, 10 miles below the courthouse. At Brilliant 5 feet of coal were found and at Rush Run 7 feet, but the upper and lower foot is of poor quality and for that reason was left in the mine. The coal bed is irregular in thickness, being in places absent and in other places too thin to work. No mining has been done from this shaft for many years. West of Steubenville the coal is under thick cover and no data at hand as to its thickness or quality. It probably extends north and northwest to Yellow Creek and in that event underlies a large area. The field is worthy of exploration and may prove valuable when better and more available supplies have been exhausted.

The Lower Freeport coal is the basis of an important mining industry in the vicinity of Amsterdam, Jefferson County, and north to Bergholz, being worked by four or five railroad shipping mines. In those at Amsterdam shafts are necessary, but about $3\frac{1}{2}$ miles farther northeast the coal rises to the surface along the valley of Yellow Creek. It is undoubtedly the same as the Roger coal of the Ohio Valley. | farmers. Much the same conditions prevail

area of workable coal in the vicinity of Amsterdam and also eastward and southwestward for miles. There are, however, barren areas. and careful testing will be necessary to prove the extent of the coal.

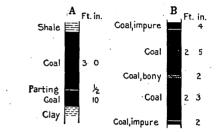


FIGURE 28.-Sections of Lower Freeport (No. 6a) coal bed in Jefferson County, Ohio. A, Steubenville; B, Amsterdam.

The character of the bed in this vicinity is illustrated in figure 28, B, and also by the following sections:

Section	of	Lower	Freeport	coal	bed	in	Amsterdam	mine,
		a mi	le south of	`Ams	terda	im,	Ohio.	

		Ft.	in.
Coal, bony		1	2
Coal		1	61
Coal, bony			3
Coal		1	11
Coal, impure			5
Shale.	-		
2		5	34

Section of Lower Freeport coal bed in Elizabeth mine, 2 miles

east of Amsterdam, Ohio.	
	Ft.
Coal, bony	
Coal	
Coal, bony	
Coal	1
Coal, bony	
Coal	1
le.	
• <i>•</i>	4

The average of the two samples from this mine gave, in proximate analysis, moisture, 3.4, volatile matter 38.0, fixed carbon 51.6, and ash 7.0 per cent, and in ultimate analysis carbon 73.31, hydrogen 5.40, oxygen 10.15, nitrogen 1.46, sulphur 2.71, and ash 6.97 per cent. The heat value is 13,390 B. t. u.

The Lower Freeport coal can be followed southwest from Columbiana and Jefferson counties to the Hocking Valley, but it attains a thickness of 3 feet in few places and hence is of no value at present. In sec. 9, Clayton Township, Perry County, the bed is 3 feet 3 inches thick and has been mined locally by

U. S. GEOLOGICAL SURVEY

PROFESSIONAL PAPER 100 PLATE IV



A. UPPER FREEPORT COAL BED IN CREEK BANK, SALINEVILLE, COLUMBIANA COUNTY, OHIO.



B. SHAFT MINE ON PITTSBURGH COAL BED AT LAFERTY, BELMONT COUNTY, OHIO.

in Pike Township, but it is thicker in the vicinity of Moxahala, Pleasant Township, where it measures as much as 5 feet. However, the bed is irregular in thickness and the coal is high in sulphur. It has been mined at this place and was once used for making pig iron.

The coal attains workable thickness in Vinton County and has been mined in the vicinity of Hamden Furnace, where it measures 3 feet 8 inches. At present, however, it is not mined in either Vinton or Jackson counties except by stripping along streams. The thickness of the bed in these two counties rarely exceeds 20 inches. The coal is found in Lawrence County, where it is known as the Hatcher bed, but it rarely attains 2 feet 6 inches in thickness. At present it is mined in a very small way along Little Ice Creek in the southern part of the county.

UPPER FREEPORT (NO. 7) COAL BED.

General features.—The Upper Freeport (No. 7) is the third most important coal bed in Ohio, the more valuable ones being the Middle Kittanning (No. 6) and the Pittsburgh (No. 8). The relation of this bed to underlying ones is shown in the sections on page 42. The Upper Freeport coal, like the Middle Kittanning, extends across the State from Columbiana County to Lawrence, but it lacks the persistence and regularity of the Middle Kittanning. In places it is well developed and worked on a large scale, but throughout more extensive areas it is thin and of little value. In places the Mahoning sandstone forms the roof, and in some of these it dips down and cuts out the coal in whole or in part. The coal is usually tender and hence does not bear transportation well. Moreover, it weathers rapidly. Nevertheless it is well adapted for steam purposes and has a large market.

Columbiana County.—In Columbiana County the Upper Freeport coal has long been mined at East Palestine, near the Pennsylvania line, where Orton measured the following section:

Section of Upper Freeport coal bed at East Palestine, Ohio.

	[See	fla	20	A 1	
•	1566	пg.	Z9.	Λ.	

Sandstone, Mahoning.	Ft.	in.
Shale, black	24	0
Coal	2	0
Parting		2
Coal	11	6
Clay	· 2	0
· ·	29	8

The coal bed measures 5 feet in thickness and is mined on a large scale at West Point, about halfway between East Palestine and Salineville. It has the same general structure as that at East Palestine and Salineville, but in places the bench below the parting is high in sulphur and therefore is not worked. At Salineville, another important center of development, the Upper Freeport coal, here known as the "Big vein," has been mined for railroad shipment for more than 50 years. (See Pl. IV, A.)

Section of coal in bank of Yellow Creek at Salineville, Ohio.

Shale. Coal	Ft.	in.
Shale		-
Coal		-
Coal		
Clay.	5	71

The upper parting in this section appears to be uncommon, for Orton says that the coal in

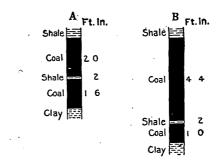


FIGURE 29.—Sections of Upper Freeport (No. 7) coal bed in Columbiana County, Ohio. A, East Palestine; B, Salineville.

the vicinity of Salineville has only one parting and that near the bottom. Orton's section is shown in figure 29, B. From this locality the outcrop of the Upper Freeport coal runs northeast and perhaps connects with that at West Point. About a mile west of Salineville the coal becomes so shaly that it can not be marketed, and it thins rapidly to the east and south.

Many years ago, when slack coal was simply waste, an unsuccessful effort was made to use the slack at this place for the manufacture of coke. Two grades were produced—a soft coke, which yielded 12.1 per cent of ash and 2.73 per cent of sulphur, for domestic purposes, and a harder variety, which gave 17.5 per cent of ash and 3.66 per cent of sulphur.

 $\begin{array}{c|c} 6 \\ \hline 0 \\ \hline 8 \\ \hline 8 \\ \hline \end{array} \begin{array}{c} Carroll \ County. \\ \hline \\ - \\ Toward \ the \ southwest \ lies \\ the \ Dellroy \ or \ Sherrodsville \ field \ in \ the \ south- \\ \hline \\ 8 \\ \hline \\ \end{array} \begin{array}{c} control \\ \hline \\ rot \\ rot$

extends into Monroe Township on the north, nearly to Bowerston on the south, nearly as far as Carrollton on the east, and into Tuscarawas County on the west. A number of mines for railroad shipment have been worked, but all have been abandoned, and the best of the bed is reported to have been worked out. Sherrodsville is said to have had, when mining was at its height, a population of 1,450, but now it has only 350. The coal at its best was 6 feet thick, but it was inconstant, and miners could not count on any definite thickness. The following section by Orton is as representative as a single section can be of an irregular coal bed.

Section of Upper Freeport coal bed at Sherrodsville, Ohio.

Shale, black.	Ft.	in.
Coal	. 2	10
Parting		2
Coal	. 1	2
Clay.		
	4	2

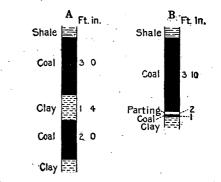
The coal is still mined at a number of places for the use of farmers, and the supply is adequate for that purpose for generations.

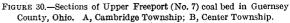
Tuscarawas County.—The Upper Freeport coal is of some importance in Tuscarawas County. It is now mined for railroad shipment near Midvale and Stillwater, but its area near the latter place is reported to be small.

Guernsey County.—Guernsey County, which lies south of Tuscarawas, forms part of one of the largest coal fields of Ohio. Plate V shows four areas in this county in which the Upper Freeport coal bed is of minable thickness. In the northern part of the county the Upper Freeport coal does not appear to have great value, but it is mined in places by farmers. The principal area of workable coal lies south of Cambridge, as shown on Plate V. In this field the coal bed thickens greatly in a short distance south of Cambridge, and it extends southward to the vicinity of Caldwell, Noble County. Cambridge has always been considered headquarters for this field, and the fuel is known in the market as the Cambridge coal. The western boundary of the field, considering it to be limited to territory in which the coal is 4 feet or more thick, is in the longitude of Cambridge and its eastern boundary in that of Lore City. (See Pl. V.) However, to the east the coal is below drainage, and its

limits can be determined only by the drill. The field is drained by Wills and Leatherwood creeks and most of the mines are on those streams. The coal dips below Leatherwood Creek near the eastern boundary of Cambridge Township and below Wills Creek about one-half mile north of Byesville.

The structure of the bed, as shown by figure 30, is similar to that already reported from Columbiana and Carroll counties. It consists of two benches, with a parting near the bottom. The maximum thickness is 7 feet, but the Mahoning sandstone in places cuts out the





coal in whole or in part, greatly handicapping the field.

	Ft.	in
ione pe	r-	
	. 4	
		:
	2	. •
	one pe	lone per- 4

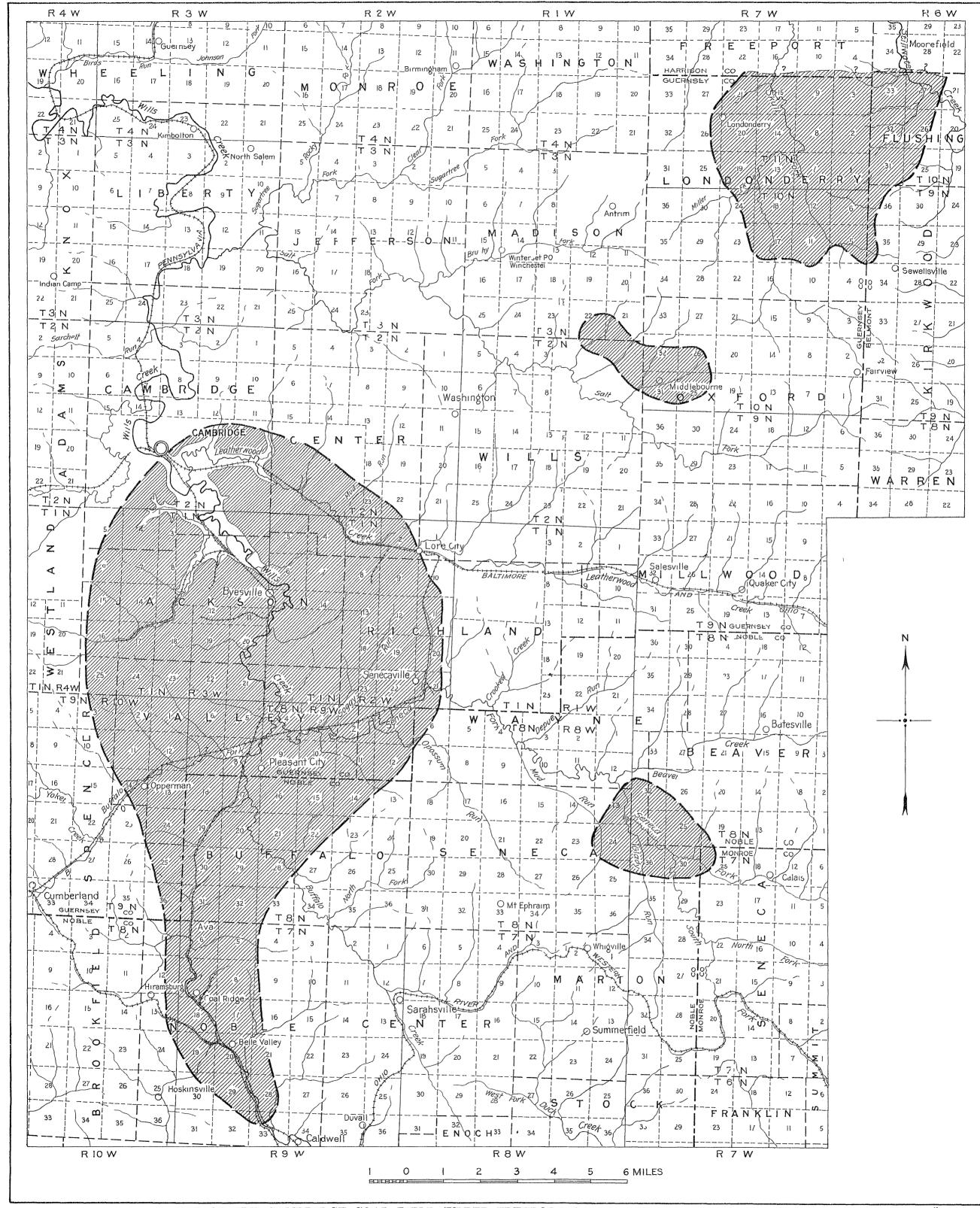
An analysis of this coal from the Forsythe mine, Danford, Guernsey County,¹ gives volatile matter 38.2, fixed carbon 54.0, ash 7.8, and sulphur 3.79 per cent. The heat value is 13,550 B. t. u.

Although the bed has only one regular parting, it has many thin discontinuous ones in places, and these increase the percentage of ash and sulphur. The coal is tender and does not bear transportation well. Its largest use is in steam production, but it has also a fair market for household use. Under normal industrial conditions about 25 mines

¹ As this analysis is of theoretically dry coal, it should not be compared with other analyses given in this paper.



PROFESSIONAL PAPER 100 PLATE V



MAP OF THE CAMBRIDGE COAL FIELD (UPPER FREEPORT OR NO 7 COAL BED), EASTERN OHIO

Heavy broken lines limit areas of minable coal

By F A Ray

are in operation. The field has been worked in a large way for 40 years and has apparently reached, if not passed, its zenith. Extensions during the past few years have been largely to the south, in which direction much prospecting with the drill has been done.

The following figures indicate the production of the Cambridge field in short tons, nearly all of which came from the Upper Freeport bed.

Coal production, in short tons, of the Cambridge field, Guernsey County, Ohio.

1883	244, 650
1890	
1900	1, 941, 373
1913	5, 109, 133

Muskingum County.-The Upper Freeport coal is found in every township east of the river in Muskingum County, but under much of this large area the bed is thin and of little value. It has been worked by farmers at several places, notably in the vicinity of Sonora and Zanesville, where it attains a maximum thickness of 5 feet 6 inches. A section of the bed in Wayne Township, a few miles south of Zanesville, in represented in figure 31, A. It is now mined for railroad shipment on the narrow-gage railroad 5 miles east of Zanesville. Near Blue Rock, on the river in the southern part of the county, the coal was long mined for local trade. The bed is normally 4 feet thick in this field, and the coal is very bright and high in volatile matter.

However, the most valuable area of the Upper Freeport coal in Muskingum County lies in the southwestern part and includes a large part of Brush Creek Township, about one-third of Clay Township, and nearly three sections in Newton Township. It has long been mined by farmers. It has a generally constant thickness of about 4 feet, containing few shale or clay partings.

Section of Upper Freeport coal bed in Maynard Bros. mine, Brush Creek Township, Muskingum County, Ohio.

Shale.	Ft.	in.
Coal, upper bench	. 1	4
Pyrite and shale		14
Coal, lower bench		
Clay.		

A proximate analysis of a sample from this mine gives moisture 4.7, volatile matter 43.5,

fixed carbon 44.2, and ash 7.6 per cent; and an ultimate analysis gives carbon 68.27, hydrogen 5.55, oxygen 12.30, nitrogen 1.32, sulphur 5, and ash 7.56 per cent. The heat value is 12,680 B. t. u.

Perry County.—From Muskingum County the Upper Freeport coal can be followed southwest into Perry County, where it has long been worked by farmers and is now mined for railroad shipment at Burr Oak, in the southern part of Monroe Township. The coal is at its best, so far as thickness is concerned, in this township, where it has a maximum of 6 feet, with the usual character of the bed and quality of the coal. It is locally known in parts of Perry County as the Norris coal.

Athens County.—South of Monroe Township it is thick in Trimble and Dover townships, Athens County, and has long been mined

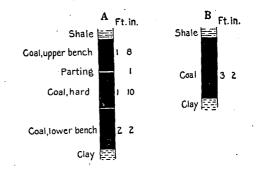


FIGURE 31.—Sections of Upper Freeport (No. 7) coal bed in Ohio. A, Wayne Township, Muskingum County; B, Symmes Township, Lawrence County.

for railroad shipment along the Sunday Creek valley. It is now worked in the large way at Palos, Jacksonville, between Jacksonville and Millfield, and near Millfield.

Section of Upper Freeport coal bed at Jacksonville, in southern Trimble Township, Athens County, Ohio.

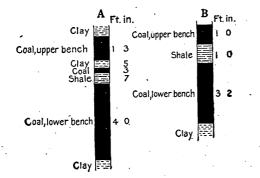
Shale.		Ft.	in.
Coal, upper bench		2	2 2
Shale			2
Coal, lower bench			2 2
Clay.	•		
•		4	£ 6

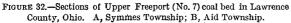
The coal was formerly coked on a small scale near the western border of Dover Township. Only the slack seems to have been used, and it was dirty and high in sulphur. The coke could not be used in high-grade foundry work.

York Township, which lies west of Dover, contains an important area of the Upper Freeport coal, which is mined for railroad shipment At its best the bed is 6 feet thick but is somewhat dirty, owing to thin shale or clay partings. An analysis shows 8.3 per cent ash. The coal has been mined in a small way in Waterloo and Athens townships in the same county; its area is large, but the coal in Athens Township is reported to be irregular in thickness.

Vinton County.—The Upper Freeport coal is of very little value in Vinton County, the only known workable areas being in Wilkesville Township, where in a very small area in sec. 22 it has a maximum thickness of 6 feet.

Jackson and Lawrence counties.-The Upper Freeport coal is found in the hills along the eastern border of Jackson County, but it is thin and nowhere mined. The bed has long been worked for local use near Rockcamp in the southern part





of Lawrence County, where it has a maximum thickness of 3 feet. It attains importance in Symmes Valley in the eastern part of the county, where it is known as the Waterloo bed. Its thickness there is very irregular and may reach 6 feet, but in places the coal is wanting. The two benches found elsewhere are generally present in this field, but the parting is in many places expanded and may measure a foot or even more. The character of the coal bed in this valley is shown in figure 31, B, and in figure 32, A and B.

COAL BEDS IN THE CONEMAUGH FORMATION.

The Conemaugh formation, formerly known as the "Lower Barren Coal Measures," lies between the Upper Freeport (No. 7) and the Pittsburgh (No. 8) coal beds. The formation outcrops in a broad band 5 to 28 miles in minor variations.

at Buchtel, Doanville, and near Nelsonville. | width stretching from Columbiana County southwestward to Lawrence County at the extreme southern point of the State. It ranges in thickness from 355 feet in southern Ohio to 500 feet in the eastern part of the State.

Generalized section of the Conemaugh formation in Noble and adjoining counties.

[By D. D. Condit.]


Coal, Pittsburgh, basal member of the Mononga- hela formation.	
Limestone and clay	'eet }
	2
Sandstone or sandy shale.	Ζ.
Limestone in several layers, generally with a lumpy	Ĺ
brecciated or pebbly surface; buff color common	Ę
Shale, with alternating beds of sandstone and clay,	
	120
Shale, sandy, or locally sandstone (Morgantown mem-	_
ber)	30
Limestone, Ames or "Crinoidal" member	2
Shale	11
Coal, Harlem, usually thin, workable at Harlem	
Springs, Carroll County.	
Shale or red clay, locally replaced by sandstone	
(Saltsburg member)	20
Limestone, nodular or in continuous layers	3
Shale, sandy, with local lentils of massive sandstone	
(First Cow Run sand of oil drillers)	60
Coal, Anderson (Bakerstown of Pennsylvania and	
West Virginia); 18 inches to 2 feet thick near	
Lore City and Pleasant City, Guernsey County,	
and locally of similar thicknesses to the south	
and southwest in Noble and Morgan counties.	
The roof shale is black and contains marine	
fossils.	
Clay, with nodular limestone	13
Limestone, Cambridge member, dark gray, fossilifer-	
ous; varying from nodular to a single continuous	
layer; well suited for use as road material	
Shale, locally replaced by a bed of massive sandstone	
(Buffalo member), especially prominent along Still-	
water Creek, in Tuscarawas County	3
Shale, dark, with marine fossils and one or more thin	0.
coal beds (Brush Creek member)	20
Sandstone, shaly to massive	20 20
Clay and shale, with one or more limestone layers	
Sandstone, shaly	-10 -4
Sandstone, snaly Shale and clay, with locally a thin coal (Mahoning	4
member).	10
Sandstone, shaly to massive (Mahoning member)	-3
Upper Freeport or Cambridge coal, top member	
of Allegheny formation.	
¢	

In southern Ohio, according to Condit, the general section is similar to that just given, though the formation is thinner and presents


471

U. S. GEOLOGICAL SURVEY

PROFESSIONAL PAPER 100 PLATE VI



A. QUARRY IN MAHONING SANDSTONE MEMBER NEAR CORNING, PERRY COUNTY, OHIO.



B. BRUSH CREEK LIMESTONE MEMBER OF THE CONEMAUGH FORMATION NEAR DEXTER, MEIGS COUNTY, OHIO.

351 2

General section of the Conemaugh formation in Meigs County,

. Ohio.		
Limestone, nodular or in layers, interlain with clay	Ft. 4	in
Shale, sandy	45	(
Sandstone (Connellsville member), massive to		
shaly	30	(
Coal, "blossom."		
Limestone, nodular		1
Shale, sandy, with red beds	38	(
Clay, red, with concretions of hematite	28	(
Shale, sandy	12	(
Limestone (Ames or "Crinoidal" member), im-	•	
pure and sandy in many localities	1	(
Shale, sandy	10	(
Clay shale, red, with nodular limestone ("Round		
Knob horizon"; "Pittsburgh reds")	34	(
Coal, Anderson (Bakerstown), thin.		
Shale, sandy	33	(
Limestone (Cambridge member), dense, dark gray,		
fossiliferous; missing in many localities	1	(
Shale, sandy	20	(
Limestone (Brush Creek member), shale, and		
sandstone, all fossiliferous	30	(
Shale, sandy	5	(
Coal, Mason		(
Sandstone, shaly to massive	22	(
Coal, Mahoning, thin.		
Clay, with ferruginous limestone at top	3	(
Sandstone (Mahoning member), massive	33	(
Coal, Upper Freeport (No. 7); top member of		
the Allegheny formation.		
-		

The rocks of the Conemaugh formation have been described by Condit to consist

mostly of sandstone, sandy shale, and clay, much of which has a reddish-brown color. Coal beds and limestones are few and thin. All of the beds are characterized by lack of persistence, and vary greatly from place to place as to thickness and appearance. Local erosion planes and unconformities of small magnitude are abundant and occur at all horizons. These hiatuses are shown by conglomerates and truncated strata. Frequently the material of the conglomerates can be traced to some near-by fossiliferous limestone or coal bed. [See Pl. VI, A.]

The lower half of the Conemaugh formation is largely of marine origin and includes a number of fossiliferous beds, the highest of which, lying a little above the middle, marks the final invasion of the sea into the Appalachian Basin. All overlying strata lack forms of undoubted marine origin, their fossils being mostly plant remains and certain minute fossils, such as *Spirorbis*, ostracods, and gastropods, generally regarded as fresh-water, with some fish, amphibian, and reptilian bones. Some insect remains are well preserved in the shale. The marine limestones of the lower half of the for-

mation are the most persistent and lithologically uniform (see Pl. VI, B), but even these have suffered contemporaneous erosion and are locally missing, owing to unfavorable conditions of deposition, such as the presence of shoals in the sea and continuous sedimentation from rivers.¹

The coal beds of the Conemaugh formation are thin and unimportant, though they are worked at places by farmers and at one place for railroad shipment. The Mahoning bed is the lowest of these coals and is rated by Condit as the most important. It is known by several local names, such as Groff in the upper Ohio Valley, Strip at Salineville, and Finley along Island Creek in northern Jefferson County. Its most valuable areas are in Columbiana, Jefferson, and Carroll counties, throughout large parts of which the bed ranges from 2 to 3 feet in thickness. Condit states that this coal is at its best in the vicinity of Salineville, where it measures as much as 38 inches, has a shale parting about 10 inches above the base, and lies only 32 feet above the Upper Freeport or "Big vein." About 2 miles west of Salineville, in the eastern part of Carroll County, this coal is worked for railroad shipment by two companies, and it is the only place in Ohio where a coal in the Conemaugh formation is mined for such shipment. Along Island Creek in northern Jefferson County the Mahoning coal bed is from 3 feet to 4 feet 6 inches in thickness and has long been mined for local use. From what has been said it is apparent that the Mahoning coal is at least of marked local value.

The Mason coal, although persistent, is of little value except in eastern Ohio, where it lies about 75 feet above the Upper Freeport coal. Condit states that it is mined at several places along the Youngstown & Ohio River Railroad in Madison Township, Columbiana County, and is from 3 feet to 3 feet 6 inches thick, but these dimensions do not appear to persist throughout wide areas.

The Wilgus coal bed is 18 to 36 inches thick in parts of Gallia and Lawrence counties in the southern part of the State and is worked for a local supply on many farms, especially in the valley of Symmes Creek. The Cambridge limestone forms its roof.

¹ Condit, D. D., Ohio Geol. Survey, 4th ser., Bull. 17, p. 15, 1912.

The Anderson coal, according to Condit, is workable over much of Muskingum and Morgan counties and in places in Guernsey, Noble, and Harrison counties. In Muskingum County it is reported at its best in Union, Salt Creek, and Blue Rock townships, where its thickness is 2 to 3 feet and its quality is very good. In southwest Harrison County it is 1 foot 6 inches to 3 feet thick, though the 3-foot thickness is not common. It is mined on a few farms. On the property of the Noble Brick Co. at Glenwood station, Noble County, the Anderson coal is 23 inches thick, and it has been opened on many farms along Buffalo Creek in the northern part of this county.

The Barton coal bed, lying about halfway between the Ames and Cambridge limestones, is thin and of small value even locally. In southern Carroll County it is 20 to 24 inches thick and is worked in a few mines. The shale roof is strong and requires little or no timbering. The coal is of good quality.

The Harlem coal, the highest bed of workable thickness in the Conemaugh formation, is at its best in Jefferson, Carroll, and Harrison counties. Harlem Springs, in the southeast part of Carroll County, is its best-known locality and supplies coal to the farmers for miles in all directions. Although the coal does not attain a thickness of 3 feet, it reaches 2 feet 6 inches throughout a broad area.

COAL BEDS IN THE MONONGAHELA FORMATION.

GENERAL FEATURES.

The Monongahela formation, formerly known as the "Upper Productive Coal Measures," outcrops as a broad belt from Jefferson County southwest to Lawrence County and includes parts of Jefferson, Harrison, Belmont, Guernsey, Monroe, Noble, Morgan, Muskingum, Washington, Athens, Meigs, Gallia, and Lawrence counties. The formation has for its basal member the Pittsburgh (No. 8) coal and for its summit the Waynesburg bed. Orton credited the formation with a thickness of 200 feet, and Condit's section differs but little from this. The formation contains three important coal beds, the Pittsburgh, Pomeroy, and Meigs Creek, and two beds of lesser value, the Uniontown and Waynesburg. The relative positions of these are shown in the following section.

Generalized section of the Monongahela formation in Belmont and adjoining counties, Ohio.

[By D. D. Condit.]

		Feet
	Coal, Waynesburg, mined at Somerton, New- castle, and Hunter, Belmont County; high in ash; usually a solid bed with no persistent clay or bone bands.	•
	Clay and sandy shale Coal, thin.	1.8
	Clay and buff limestone	. 4
	Sandstone, varying from shaly and cross-bedded to massive; quarried west of Miltonsburg, Monroe	
l	County Coal, Uniontown; mined near Hunter, Belmont	50
	County, and along Sunfish Creek, east of Woods- field, Monroe County; high in ash and usually has several clay bands.	. •
l	Clay, with thin layers of nodular limestone	10
l	Sandstone, shaly	18
	Limestone (Benwood member), numerous beds 1 to 2 feet thick, interlayered with calcareous clay. In the lower portion is a conspicuous bed of olive-green	
	clay	72
	Coal, Meigs Creek; workable in Belmont County and also over much of Noble, Washington, and other counties to the southwest; rather high in ash but seldom has persistent bands of clay or bony coal.	
	Sandstone, varying from shaly to massive and coarse	·
	grained	35
	Coal, Lower Meigs Creek; workable in a few locali- ties near Temperanceville, Belmont County, and southward in Monroe County; contains many bands of impurities and much "sulphur."	
	Limestone	4
	Shale and clay	25
	Limestone, yellowish	· 3
	Sandstone, shaly Coal, Pomeroy; thin or wanting	30
	Limestone, laminated, black, underlain by yellowish	
	limestone layers	4
	Shale, sandy Coal, Pittsburgh; present in workable thickness throughout nearly the whole of Belmont County and parts of the surrounding counties.	20
		293

PITTSBURGH (NO. 8) COAL BED.

GENERAL FEATURES.

The Pittsburgh or No. 8 coal is one of the two most important coal beds in Ohio, its only rival being the Middle Kittanning (No. 6) bed, which is more persistent, has a larger acreage, and is of a little better quality. The Pittsburgh coal in Ohio occupies three widely separated fields the Belmont County field, the Federal Creek field of Morgan and Athens counties, and the Swan Creek field of Gallia County. Outside of these fields the coal is thin and usually worthless.

BELMONT FIELD.

General features.—The Belmont field is by far the largest of the three fields mentioned. It includes nearly the whole of Belmont County, the southern two-fifths of Jefferson County with numerous outliers farther north, the southeastern third of Harrison County, several ridges in the southeastern corner of Guernsey County, the northeastern corner of Noble County, and a somewhat undetermined area in the northern part of Monroe County. (See Pl. VII.)

Ohio River cuts through the coal as far as the southeast corner of Belmont County, where it is said to flow on top of the bed. Several western tributaries, the largest of which are Short Creek, Wheeling Creek, and McMahon Creek, also cut through the coal bed, making it accessible and providing easy routes for railroads. However, throughout a large area in central Belmont County the coal is below drainage and can be reached only by shafting. In Monroe County the coal is everywhere under cover except in the northwest corner, where it has been trenched by the headwaters of Wills Creek.

Throughout this large area the principal structural features of the bed are uniform except along the western border. In the townships fronting on Ohio River the structure is similar to that in the type locality, southwestern Pennsylvania, and is as follows:

> Type section of the Pittsburgh coal bed. Roof coal. "Draw slate" or overclay. Breast coal or main bench. Clay parting. Bearing-in coal. Clay parting. Brick coal. Clay parting, in some places absent. Bottom coal.

Along the western border of the field the breast coal thins and in places the bearing-in coal is lacking. In a mine at Temperanceville, Belmont County, the coal bed consists of two benches separated by a shale parting and has a structure similar to that in the Federal Creek and Swan Creek fields. The "draw slate" or overclay commonly ranges in thickness from a few to 18 inches. Above it is the roof coal, which rarely attains a thickness of 2 feet and

73210-17----3

is not mined. In many places it is associated with shale and forms the mine roof.

Belmont County.-No other county in Ohio is so favored with coal as Belmont. The hilltops in the southern half of the county rise to or above the horizon of the Waynesburg coal, which is a local source of fuel on some of the farms. The next lower coal bed is the Uniontown, which is worked at a score or more places in the county and may become a source of fuel of real value when the much more important beds lying below it have been worked out. The Meigs Creek coal, 3 to 4 feet thick, is 100 to 140 feet below the Uniontown and underlies the entire county except along the west border, in the northeast corner, and in narrow strips along a few streams. More important than all these beds combined, however, is the great Pittsburgh coal bed, 3 to 5 feet thick, which underlies the entire county except the northwest corner, where the headwaters of Stillwater Creek have swept the coal away; the valleys of Wheeling and McMahon creeks; a narrow strip along Ohio River; and a few hundred acres in the southwest corner of the county. Throughout this large area the thickness of the bed and quality of the coal, though subject to some variation, are remarkably uniform. The coal is at its best along the Ohio Valley, where it is thicker, a little lower in ash and moisture, and greater in heat value than elsewhere. Along the river front in the northern part of the county the coal is high in the hills, but its dip carries it to the level of the flood plain in the vicinity of Bellaire and to the bed of the river in the southern part of the county.

As it outcrops so prominently the coal must have been known from the time of settlement and was probably mined for household purposes as early as 1825. Shipment by river was started about 1835 and had become an important industry by 1845, the coal going as far as New Orleans. The Baltimore & Ohio Railroad began hauling coal about 1858 from a mine a mile west of Bellaire and from that time to 1900 the output of the field grew steadily; since 1900 the increase has been very rapid. Belmont County is now by far the largest producer in the State; in 1913, before the disastrous strike, it produced more coal than any other two counties in Ohio. The following figures indicate the growth of the industry:

Production of coal in Belmont County, Ohio, in short tons.

1890	774, 110 ·
1895	846, 643
1900	1, 345, 284
1905	3, 957, 980
1910	
1913	10, 436, 259 -
1914	2, 849, 181
1915	4, 304, 566

The shipping mines, of which there are about 50, are distributed along the river front or the

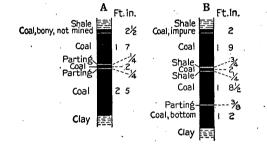


FIGURE 33.—Sections of Pittsburgh (No. 8) coal bed in Belmont County, Ohio. A, Flushing Township; B, Union Township.

Baltimore & Ohio and its branches. As yet the southern two-fifths of this county has hardly been touched and constitutes a fuel body of great value. The coal bed is nearly uniform, but a few sections of it will be given. Figure 33, A and B, shows the coal bed in the northwest corner of the county and figure 34, A and B, in the northeast corner.

Section of Pittsburgh coal bed in Wheeling Valley Coal Co.'s mine at Lafferty, Union Township, Belmont County, Ohio.

[See Pl. IV, <i>B</i> , and fig. 33, B.]	
\mathbf{Ft}	. in.
"Draw slate"	L 0
Coal, impure, rejected	2
Coal, breast	L 9
Parting	34
Coal, bearing-in	Ż
Parting	1
Coal, brick 1	81
Parting	3
Coal, bottom 1	2
	3 7

A proximate analysis of a sample from this mine shows moisture 4.5, volatile matter 36, fixed carbon 48.8, and ash 10.7 per cent; an ultimate analysis shows carbon 68.24, hydrogen 4.85, oxygen 10.60, nitrogen 1.10, sulphur 4.45, and ash 10.76 per cent. The heat value is 12,430 B. t. u. The surface plant at this mine is shown in Plate IV, B (p. 56). The character of the bed in the vicinity of Bellaire is shown by the following section:

Section of Pittsburgh coal bed in Empire Coal Mining Co.'s mine, 1 mile south of Belleire, Ohio.

	Ft.	in.
"Draw slate"	1	0
Coal, breast	2	1
Pyrite		튫
Coal, bearing-in.		3
Shale and pyrite		ł
Coal, brick, containing six very thin shale part-		2
ings	1	5
Shale and pyrite		.1
Coal, bottom		10
Shale.		
•	5	91

The proximate analysis of a sample from this mine shows moisture 3.5, volatile matter 38.6, fixed carbon 51, and ash 6.9 per cent; an ultimate analysis shows carbon 72.06, hydrogen 5.45, oxygen 10.70, nitrogen 1.17, sulphur 3.76, and ash 6.86 per cent. The heat value is 13,190 B. t. u.

This section and analyses may be considered typical of the coal in the dozen or more mines in the vicinity of Bellaire. The coal is well shown along McMahon Creek to a point near Glencoe, where it passes below drainage.

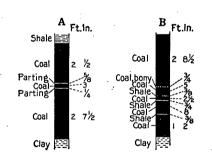


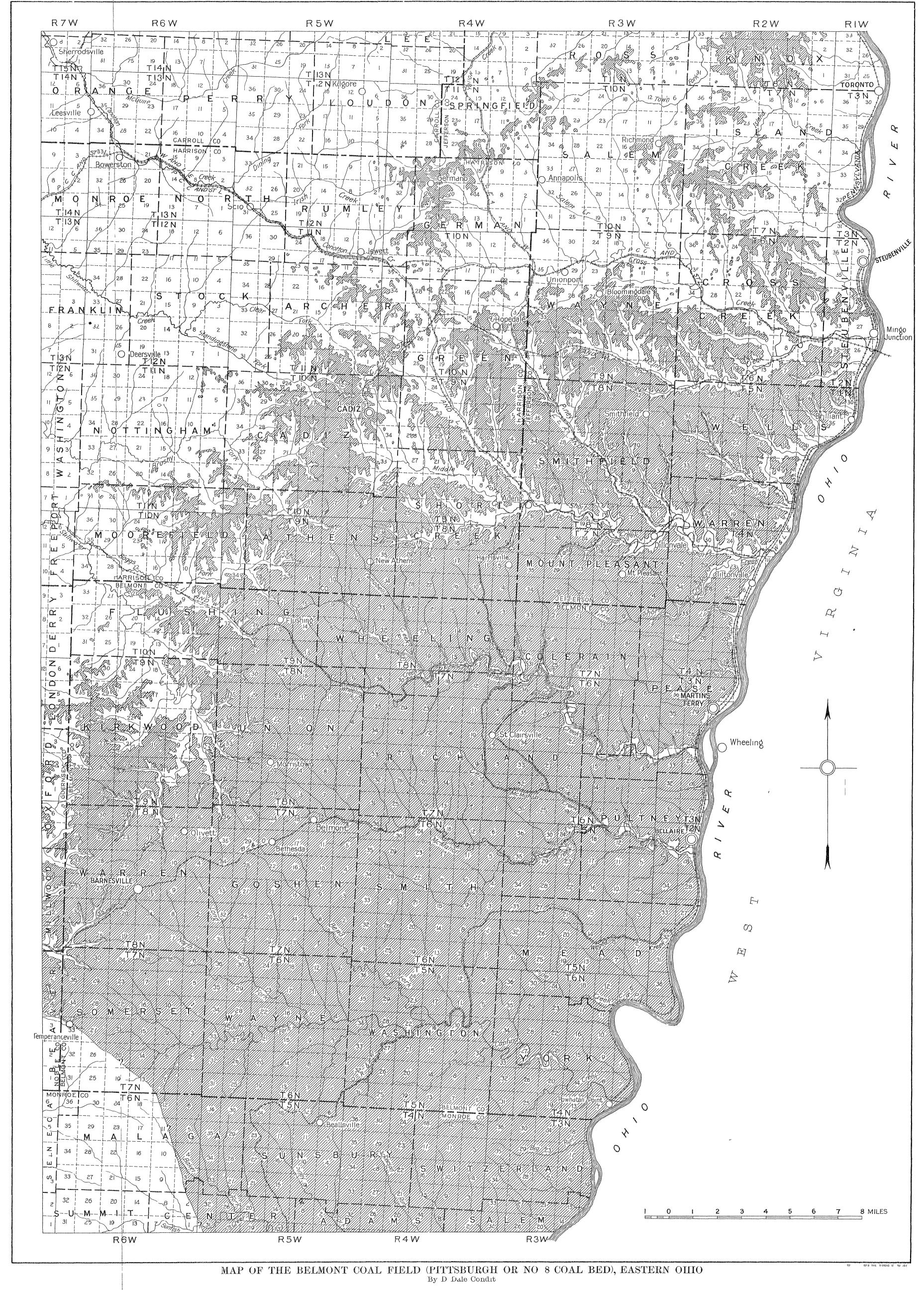
FIGURE 34.—Sections of Pittsburgh (No. 8) coal bed in Belmont County, Ohio. A, Pease Township; B, Colerain Township.

The character of the Pittsburgh coal bed in Mead Township is shown in figure 35, A, and by the following section, which includes the roof coal:

Section of Pittsburgh coal bed in Johnson Bros.' mine near mouth of Pipe Creek, Belmont County, Ohio.

7			Ft.
Coal, roof		 	
"Draw slate"		 	1
Coal, breast			
Shale			
Coal, bearing-in		 	
Shale.		 	
Coal, brick and botto	m		3

U S GEOLOGICAL SURVEY



A proximate analysis of a sample from this mine shows moisture 2.9, volatile matter 37.9, fixed carbon 51.2, and ash 8.0 per cent; an ultimate analysis shows carbon 72.95, hydrogen 5.11, oxygen 8.59, nitrogen 1.04, sulphur 4.31, and ash 8 per cent. The heat value is 13,210 B. t. u.

The "draw slate" is reported to contract in places to an inch and the breast coal to contain in places thin lenses of pyrite. Partings of "smut" not more than one-fourth inch thick were noted in the lower part of the coal bed. The coal at this place is reported to be on a level with the bed of Ohio River. Three diamonddrill tests, made in secs. 2, 8, and 14, Mead Township, disclosed thicknesses of 5 feet 1 inch,

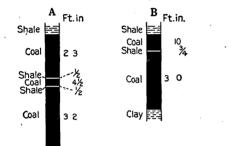


FIGURE 35.—Sections of Pittsburgh (No. 8) coal bed in Belmont County, Ohio. A, Mead Township; B, Somerset Township.

5 feet 5 inches, and 5 feet, respectively, of the Pittsburgh coal bed.

Section of Pittsburgh coal bed in Captina Coal Co.'s mine, Armstrongs Mills, Washington Township, Belmont County, Ohio.


	Ft.	in.
Coal, roof	. 1	0
Coal, bony, rejected		3
Coal, breast, with three thin partings	. 2	8
Shale		1
Coal, bearing-in		$8\frac{1}{2}$
Coal, brick, with several "smut" layers		81
Shale		$\frac{1}{2}$
Coal, bottom, with a few pyrite lenses	. 1	1
· · · · · · · · · · · · · · · · · · ·	7	$6\frac{1}{2}$

A proximate analysis of a sample from this mine shows moisture 2.8, volatile matter 37.9, fixed carbon 49.9, and ash 9.4 per cent; an ultimate analysis shows carbon 69.76, hydrogen 5.25, oxygen 9.39, nitrogen 1.09, sulphur 5.09, and ash 9.42 per cent. The heat value is 12,990 B. t. u.

This mine is located in the valley of Captina Creek. As its only outlet is a narrow-gage railroad the output is not large. The coal is below

drainage everywhere on Captina Creek except near the middle of York Township, where a low anticline brings it above the valley floor.

Section of Pittsburgh coal bed in Jefferies mine Temperanceville, Ohio.



A proximate analysis of a sample from this mine shows moisture 4.1, volatile matter 37.1, fixed carbon 48.2, and ash 10.6 per cent; an ultimate analysis shows carbon 68.77, hydrogen 4.89, oxygen 9.68, nitrogen 1.10, sulphur 4.95, and ash 10.61 per cent. The heat value is 12,480 B. t. u.

Variations in composition of the Pittsburgh coal from east to west across Belmont County are well shown below:

Variations in Pittsburgh coal in Belmont County, Ohio.

B. t. u.	Ash.	Sul- phur.	Mois- ture.
•			
13, 000	8.1	3. 74	3.6
12, 650	9. 0	3. 35	4.8
$12^{\cdot} 500$	9. 9	4. 02	4.8
	13, 000 12, 650	13,000 8.1 12,650 9.0	B. t. U. Asn. phur. 13,000 8.1 3.74 12,650 9.0 3.35

In air-dried samples the moisture is about 3 per cent.

The coal cokes, but the coke, because of its sulphur content, can not compete with that from Connellsville or West Virginia. It was formerly coked in the eastern part of Belmont County, but the practice ceased more than 20 years ago. The great use of the coal is for steam and domestic purposes.

Jefferson County.—Jefferson County, which lies north of Belmont, is the second largest producer of coal in Ohio. In 1912 it had an output of 4,858,529 short tons, nearly all of which came from the Pittsburgh bed. As this coal bed rises northward it has been more extensively eroded in Jefferson than in Belmont County, and it is largely restricted to the higher areas. Short Creek, which crosses the field from west to east, and its northwest tributaries have eroded far below the coal bed, and their

 $3\frac{1}{4}$

valleys are now utilized by railroads. The coal is abundant as far north as the Pennsylvania Railroad, but farther north it is restricted to a few hills and ridges, in only one of which it is of sufficient area to be valuable. The structure and composition of the bed is similar to that in Belmont County.

Section of Pittsburgh coal bed in Wheeling & Lake Erie Coal Mining Co.'s mine No. 2, Dillonvale, Ohio.

[See fig. 36, A.]		
Coal, roof.	Ft.	in.
Coal	•	$2\frac{1}{2}$
Shale		$1\frac{1}{2}$
Coal	. 1	6
Shale	-	3
Coal	<u>.</u> .	·14
"Draw slate"	. 1	0
Coal, breast		
Shale		튤
Coal, bearing-in:		Ū
Coal		1§
Parting		58
Coal		2 1
Shale		3
Coal, brick and bottom.		•
Clay, reported thickness		7

The proximate analysis of a sample from this mine shows moisture 3.1, volatile matter 37.9, fixed carbon 49.5, and ash 9.5 per cent; an ultimate analysis shows carbon 69.56, hydrogen 5.22, oxygen 10.77, nitrogen 1.10, sulphur 3.83, and ash 9.52 per cent. The heat value is 12,880 B. t. u.

The mine from which this sample was taken is located in the valley of Short Creek, the most important mining district in the county, and the section given is representative of the coal in that territory. The Ames limestone, of stratigraphic value, lies in the bottom of the valley at Adena, where it is 175 feet below the Pittsburgh coal.

Section of Pittsburgh coal bed in United States Coal Co.'s mine, in extreme northwest corner of Smithfield Tourship, Jefferson County, Ohio

[See fig. 36, B.]

	Ft.	in.
"Draw slate"	•	9
Coal, breast	. 1	1Í
Parting	-	1.
Coal, bearing-in		
Parting		3
Coal, brick and bottom	. 2	2

A proximate analysis of a sample from this mine shows moisture 4.3, volatile matter 35.3, fixed carbon 52.5, and ash 7.9 per cent; an ultimate analysis shows carbon 71.34, hydrogen 5.18, oxygen 11.39, nitrogen 1.20, sulphur 3.01, and ash 7.88 per cent. The heat value is 12,860 B. t. u.

This mine is near the northern limit of the Pittsburgh coal bed in Jefferson County and

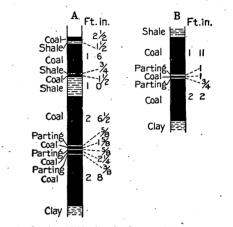


FIGURE 36.—Sections of Pittsburgh (No. 8) coal bed in Jefferson County, Ohio. A, Mount Pleasant Township; B, Smithfield Township.

shows fair thickness and good quality. Although no lenses of pyrite are indicated in the section, they are common in the mine.

Section of Pittsburgh coal bed in Dewland Cox & Sons' mine, Brilliant, Ohio.

Coal, breast:		in.
Coal	. 1	7
Parting		
Coal	. 1	·2
Parting		21
Coal, bearing-in		
Parting		3
Coal, brick and bottom		-
Clav.		
	5	61

A proximate analysis of a sample from this mine shows moisture 4.9,¹ volatile matter 33.1, fixed carbon 51.5, and ash 10.5 per cent; an ultimate analysis shows carbon 68.01, hydrogen 5.03, oxygen 11.29, nitrogen 1.12, sulphur 4.09, and ash 10.46 per cent. The heat value is 12,520 B. t. u.


The coal bed, as determined by C. N. Brown with a Y level, is 343 feet above the Wheeling & Lake Erie Railway tracks at Brilliant and

 $\frac{1}{3}$ ample was slightly wet. Moisture may possibly be 1 per cent $\frac{3}{4}$ high on this account.

PROFESSIONAL PAPER 100 PLATE VIII



A. STRIPPING PITTSBURGH COAL IN JEFFERSON COUNTY, OHIO, WITH A STEAM SHOVEL.



B. SAME STRIP PIT AS SHOWN IN A AFTER OVERBURDEN HAS BEEN REMOVED.

U. S. GEOLOGICAL SURVEY

238 feet above the Ames limestone. At Brilliant this limestone is 5 feet thick and was formerly burned for lime. It is well shown at many places along the Ohio Valley in the southern part of this county and at Portland lies $197\frac{1}{2}$ feet below the Pittsburgh coal and 75 feet above the railroad tracks.

The Pittsburgh coal is mined by stripping with a steam shovel on the ridge about 2 miles west of Rush Run. (See Pl. VIII, A, B.) On the average about 25 feet of shale overburden is removed. The coal, 5 feet thick, is then shot and loaded on cars with a smaller steam shovel. This bed is stripped at Witch Hazel also, and preparations are under way for work of this kind at two other places in the county.

Harrison County.—The Pittsburgh coal bed underlies the hills and ridges in the eastern half of Harrison County, but its larger areas are restricted to the southeastern townships—Short Creek, Green, Cadiz, and Athens. Everywhere it is high in the hills; even in the southeast corner of the county, where it is lowest, it is approximately 175 feet above the valley. Shipping mines are few and are restricted to two townships. Everywhere the coal bed has the structure characteristic of the Pittsburgh bed in the type locality, and it is everywhere of workable thickness.

Section of Pittsburgh coal bed in mine on S. P. Dunlap farm, northwest corner of Short Creek Township, Harrison County, Ohio.

[See fig. 37, B.]

	Ft.	in.
Coal, roof, reported	. 2	0
"Draw slate," reported thickness	. 1	2
Coal, breast	. 2	1
Parting		· 1/2
Coal, bearing-in		
Parting		3
Coal, brick and bottom	. 1	$10\frac{1}{2}$
•		

A proximate analysis of a sample from this mine shows moisture 6.5, volatile matter 35.5, fixed carbon 51.3, and ash 6.7 per cent; an ultimate analysis gives carbon 70.49, hydrogen 5.70, oxygen 13.66, nitrogen 1.22, sulphur 2.19, and ash 6.74 per cent. The heat value is 12,710 B. t. u.

51

A mine in the northeast part of Short Creek | ridges. The coal is worked on ser Township shows 4 feet 6 inches of coal with a | but nowhere for railroad shipment.

heat value of 12,890 B. t. u. Athens Township, which lies west of Short Creek Township, forms the divide between east-flowing and west-flowing streams, and hence has a large area of coal.

Section of Pittsburgh coal bed in mine on John	Edu	ards
farm, NE. 1 sec. 1, Athens Township, Harrison	Cou	enty.
Ohio.		
· · ·		in.
Coal, roof		10
Clay, "Draw slate"		10
Coal, breast	. 2	0
Coal, bearing-in (coal and shale)		2
Coal, brick		3
Shale	•	ł
Coal, bottom		ļ
Clay.		
	6	$1\frac{3}{4}$

A proximate analysis of a sample from this mine shows moisture 6, volatile matter 34.3,

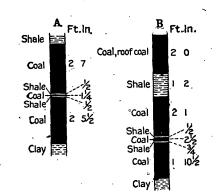


FIGURE 37.—Sections of Pittsburgh (No. 8) coal bed in Ohio. A, Warren Township, Jefferson County; B, Short Creek Township, Harrison County.

fixed carbon 53.7, and ash 6 per cent; an ultimate analysis gives carbon 72.22, hydrogen 5.44, oxygen 13.71, nitrogen 1.31, sulphur 1.35, and ash 5.97 per cent. The heat value is 12,960 B. t. u.

Although this section shows only 4 feet $3\frac{1}{2}$ inches of coal, excluding the roof, the quality is good and the township will become in the near future a large producer. The Meigs Creek coal bed, in good thickness and quality, is also present where due.

Cadiz Township lies north of Athens and has the Pittsburgh coal bed only in the hills and ridges. The coal is worked on several farms, but nowhere for railroad shipment. Section of Pittsburgh coal bed in Glover Coal Co.'s mine, Cadiz Obio

Churz, Onio.		
ale.		
Coal, breast:	Ft.	in.
Coal	·	7
Pyrite, often wanting	÷	38
Coal	1	6
Shale, very thin.		
Coal, bearing-in	•••	2
Shale, very thin.		
Coal, brick	1	3
Shale		$\frac{1}{4}$
Coal, bottom	1	1
	4	 7 §

A proximate analysis of a sample from this mine shows moisture 3.8, volatile matter 36.7, fixed carbon 48.6, and ash 10.9 per cent; an ultimate analysis gives carbon 67.70, hydrogen 5.09, oxygen 10.68, nitrogen 1.27, sulphur 4.38, and ash 10.88 per cent. The heat value is 12,360 B. t. u.

The coal bed in Green and German townships has the characteristic Pittsburgh structure and is about 4 feet thick. The outlying hills and ridges contain a supply of coal that is valuable for farmers, as railroads are in places miles distant.

Guernsey and Noble counties.—The area of Pittsburgh coal in Guernsey and Noble counties is small and is practically restricted to the two ridges north and south of Leatherwood Creek. In the ridge just north of Quaker City C. N. Brown found the coal bed 190 feet above the Ames limestone and measured the following section:

Section of Pittsburgh coal bed north of Quaker City, Ohio.

	Ft.	in.
Coal, shaly, rejected in mining		. 3 <u>1</u>
Coal, breast		10
Shale and pyrite		<u>3</u>
Coal, brick	1	8
Clay		
Coal, bottom	1	4
Clay.		
	4	- 3

It will be noted that the bed has the characteristic section of the Pittsburgh bed, except that the "bearing-in" coal is represented by a thin layer of shale and pyrite. The "breast" coal, however, is abnormally thin as compared with the type section but has about the thickness that prevails along the extreme western border of the field. In Noble County the area of Pittsburgh coal of workable thickness is very small and is limited to the northeast quarter of Beaver Township, where in a few places it is mined by farmers.

Muskingum County.—The Pittsburgh coal is found in the high hills in the southeast part of Muskingum County, where in places it attains a thickness of 30 inches and is divided into two parts by a few inches of clay or shale. It can never be a source of fuel except for local purposes.

Monroe County.—The Pittsburgh coal outcrops in the northwest part of Monroe County but appears to be too thin to mine west of sec. 24, Małaga Township.

The coal is known to be present in the southern part of Belmont County and in West Virginia, as far south at least as Proctor, where the bed is nearly 6 feet thick. This indicates that the coal is probably present in the northeastern part of Monroe County, and in fact it has been reported by many oil drillers, and what is more important, by diamond-drill tests.

Thicknesses of coal penetrated by diamond drill in northeastern Monroe County, Ohio.

		Ft.	Jn.
ĺ	Sunsbury Township, sec. 35	. 5	0
İ	Switzerland Township, sec. 28	5	3
	Salem Township, sec. 32	. 5	8

The Pittsburgh coal is probably present in workable thickness north of a line drawn from sec. 24, Malaga Township, through Woodsfield to Proctor on Ohio River, but coal lands in this area should never be purchased without careful exploration with the drill.

AREA BETWEEN BELMONT AND FEDERAL CREEK FIELDS.

The Pittsburgh coal bed between the Belmont and Federal Creek fields is generally less than a foot thick and in places is represented by a black streak only. As already stated, the Belmont field extends into the northeast corner of Noble County, but elsewhere in this county the coal bed is thin and probably worthless. In Meigsville Township, Morgan County, it attains a maximum thickness of 2 feet 6 inches and 18 inches in Bristol and Bloom townships; southwest of Muskingum River it is thinner and is usually represented by nothing more than a black streak, until the

Federal Creek field is reached. In northern Washington County the Pittsburgh coal ranges usually from 2 to 2½ feet in thickness in an area lying mainly in Salem Township (where it is at its best) and in Liberty and Ludlow townships. It is known locally as the Salem or Limestone coal. It has been mined to a very small extent by farmers, but can never be an important source of fuel.

FEDERAL CREEK FIELD.

The Federal Creek field lies in Homer and Marion townships, in the southwest corner of Morgan County, and in Ames, Berne, and Rome townships, in the northeast part of Athens County. Under cover the coal bed extends for an undetermined distance over the line into Washington County. The length of the field above drainage is approximately 15 miles in a northwest-southeast direction, and its average width less than 3 miles. The field is drained by Federal Creek, and the topography is rough. Eastward and westward the coal bed thins abruptly and becomes worthless.

The section of the bed is markedly different from that in the Belmont field. It consists usually of two prominent benches separated by a thick layer of clay. Each bench usually contains one or more shale partings, and the top bench commonly has from a few inches to a foot or even more of bony coal. These-characters are well shown in the sections below.

Section of Pittsburgh coal bed in Waymer mine near Joy, Ohio.

[See fig. 38, A.]		
Coal, upper bench:	Ft.	in.
Coal	1	6
Coal, bony		8
Clay		11
Coal, lower bench:		
Coal		2
Parting		ł
Coal	·	74
Parting		1
Coal		· 3
Parting		
Coal		$1\frac{1}{2}$
Parting		3
Coal	2	0
· · · · -	6	43

A proximate analysis of a sample from this mine shows moisture 6.9, volatile matter 40.5, fixed carbon 44.4, and ash 8.2 per cent; an ultimate analysis shows carbon 67.39, hydrogen

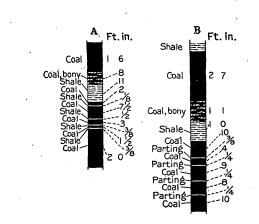


Figure 38.—Sections of Pittsburgh (No. 8) coal bed in Ohio. A, Homer Township, Morgan County; B, Berne Township, Athens County.

5.32, oxygen 13.98, nitrogen 0.90, sulphur 4.22, and ash 8.19 per cent. The heat value is 12,100 B. t. u.

Section of Pittsburgh coal bed in Black Diamond Coal & Coke Co.'s mine, Lathrop, Ohio

See	fig.	38	B	1
000	mg.	50,	υ.	L

[Dece ng. 36, D.]			
Shale.			
Coal, upper bench:	`]	Ft.	in.
Coal		2	7
Coal, bony		1	1
Clay	• •	1	0
Coal, lower bench:			
Coal			10
Parting			ţ,
Coal			4
Parting			1
Coal			9
Parting		•	4
Coal			8
Parting	- :	•	ł
Coal			10
Clay.			
		8	$2\frac{1}{8}$

A proximate analysis of a sample from this mine shows moisture 5.8, volatile matter 37.4, fixed carbon 48.8, and ash 8 per cent; an ultimate analysis gives carbon 67.55, hydrogen 5.14, oxygen 14.17, nitrogen 0.95, sulphur 4.19, and ash 8 per cent. The heat value is 12,300 B. t. u. Section of Pittsburgh coal bed in Federal Coal Co.'s mine, Broadwell, Ohio

ssi ouddollo,	01110.	-	
Coal, upper bench:		Ft.	in.
Coal		. 1	3
Coal, bony			31
Coal			4
Clay		. 1	0
Coal, lower bench:		•	
Coal		•	6
Parting			눌
Coal			2
Parting			4
Coal		. 2	5
Clay.			
. · · · · · · · · · · · · · · · · · · ·		. jð	113

A proximate analysis of a sample from this mine shows moisture 6.6, volatile matter 35.1, fixed carbon 48.1, and ash 10.2 per cent; an ultimate analysis gives carbon 66.61, hydrogen 5.13, oxygen 13.72, nitrogen 0.93, sulphur 3.41, and ash 10.20 per cent. The heat value is 11,890 B. t. u.

For comparison with the Pittsburgh coal in other fields, the following percentages, which are the averages of three analyses of samples from different parts of the field, are given: Ash 8.8, sulphur 3.94, moisture 6.4 per cent, and heat value 12,100 B. t. u.; moisture in air-dried samples about 3 per cent.

The Pittsburgh coal in this field is less regular in thickness than it is in the Belmont field, and in places the lower bench alone is present. Both benches, especially the upper, contain boulders of sandstone or sandstone with pyrite which range from pebbles to masses weighing a ton or even more. Their shape is roughly spherical, oval, or flat. The coal has been coked at two places. At Utley 125 ovens were built, but all of these were not in operation at one time and are now in ruins. At Lathrop there were 50 ovens, but these have not been active for many years. The coke is said to have had a ready market, but the industry failed for lack of transportation facilities. During the past few years five shipping mines have been in operation.

The Pittsburgh coal attains workable thickness in Alexander and Lodi townships in the southern part of Athens County and in the adjacent townships, Scipio and Bedford, in Meigs County. In some places the lower bench alone is found, but elsewhere both benches are present. In places the coal reaches 4 feet in thickness, but much more commonly its maximum is 3 feet, and it thickens and thins sharply. Clay. A proximate a mine shows mois fixed carbon 42 an ultimate anal gen 5.16, oxyger 4.34, and ash 10 is 11,790 B. t. u.

Sandstone boulders in the coal are common. The most that can be said for this field is that it may meet a local demand from farmers. From this area south to Ohio River the Pittsburgh coal bed is generally absent.

SWAN CREEK FIELD.

The Swan Creek field of the Pittsburgh coal lies south of Gallipolis in the eastern part of Gallia County and includes parts of Clay, Ohio, Guyan, Harrison, and Green townships. The north part of the field is drained by Raccoon Creek and its tributaries and the south part by Swan Creek, from which the field is named. The surface is very rough, and the area has no shipping facilities except Ohio River, which has been utilized to a small extent. The section of the bed varies. In Ohio, Clay, and Guyan townships the coal bed usually consists of two benches separated by a bed of

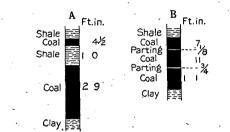


FIGURE 39.—Sections of Pittsburgh (No. 8) coal bed in Gallia County, Ohio. A, Ohio Township; B, Green Township.

shale, which ranges from 8 to 24 inches in thickness. The upper bench is thinner and less constant than it is farther north. This section is strikingly similar to that in the Federal Creek field. In Harrison and Green townships the bed is more complex and the shale parting thinner.

Section of the Pittsburgh coal bed in the Swan Creek Coal Co.'s mine near Bladen, Ohio.

[Sec fig. 39, A.]

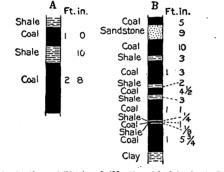
Shale.	Ft.		
Coal, upper bench		4 1	
Clay			
Coal, lower bench			
Clay.			

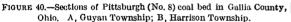
A proximate analysis of a sample from this mine shows moisture 5.8, volatile matter 36.7, fixed carbon 47.4, and ash 10.1 per cent; an ultimate analysis gives carbon 64.94, hydrogen 5.16, oxygen 14.40, nitrogen 1.10, sulphur 4.34, and ash 10.06 per cent. The heat value is 11.790 B. t. n. Section of the Pittsburgh coal bed in the Kerns mine in sec. 27, Harrison Township, Gallia County, Ohio.

Coal, upper bench:	Ft.	in.
Coal	. 2	5
Coal, impure		1
Coal	•	6
Parting	-	$1\frac{3}{4}$
Coal		$11\frac{1}{2}$
Parting:		
Pyrite		58
Coal	•	1
Pyrite	-	3
Coal, lower bench:		
Coal	-	$8\frac{1}{2}$
Parting		1
Coal	•	10
ay.		
· · · · ·	5	$10\frac{3}{5}$

A proximate analysis of a sample from this mine shows moisture 7, volatile matter 36.1, fixed carbon 47.9, and ash 9 per cent; an ulti-

 \mathbf{C}



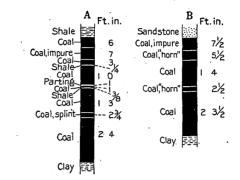


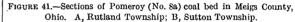
mate analysis gives carbon 64.91, hydrogen 5.24, oxygen 14.60, nitrogen 1.01, sulphur 5.21, and ash 9.03 per cent. The heat value is 11,860 B. t. u. Another section measured in Harrison Township is shown in figure 40, B; a section in Green Township in figure 39, B; and one in Guyan Township in figure 40, A.

An average of four analyses of samples from this field gives the following composition: Ash 10.5, sulphur 4.45, moisture 6.8 per cent, and heat value 11,720 B. t. u.; moisture in air-dried sample is about 3 per cent.

The best-known and largest producing mine in this field is that of the Swan Creek Coal Co. near Bladen on the bank of Ohio River. It ships the coal on barges and is the only mine in the field to do so. The field is without railroad connections, and this makes large development impossible. For many years coal has small but may be extended markedly on the been hauled in wagons from the upper end of east, where the coal is below drainage. In the the field to Gallipolis, which obtains much of northern part of Salisbury Township and in

its coal supply in this way. The principal mines, in addition to the one on the bank of Ohio River, are in the valley of Swan Creek and on Raccoon Creek and its principal tributaries. Teens Run and Big Bullskin Creek.





POMEROY (NO. 8a) COAL BED.

The Pomeroy (No. 8a) coal was long regarded as the Pittsburgh bed. Its true position was not demonstrated until 1908, when work, primarily by Condit, showed it to lie at the horizon of the Redstone bed of Pennsylvania and West Virginia.

The coal bed commonly lies 20 to 55 feet above the Pittsburgh, from which it is separated by a bed of limestone that is more persistent than the Pittsburgh coal itself.

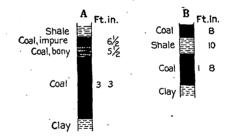


FIGURE 42.-Sections of Pomeroy (No. 8a) coal bed in Gallia and Meigs counties, Ohio. A, Salisbury Township, Gallia County; B, Bedford Township, Meigs County.

The Pomeroy bed is found in the hills opposite Wheeling, W. Va., and can be followed southwest to Lawrence County, but it has little or no value outside of Meigs County. (See Pl. IX.) Its best development is in Salisbury Township (see fig. 42, A) and three or four other townships which border on Ohio River and form the Pomeroy field. The field is thus Bedford Township the bed is less than 2 feet thick, as shown in figure 42, B, but it expands in a short distance to the south and has long been mined on a large scale at Pomeroy. It was early used in the salt furnaces and was later shipped by river and still later by rail.

Although the Pomeroy coal is of workable thickness in Meigs, Gallia, and Lawrence counties, it is thickest in Meigs, in which all the railroad mines, with one exception, are situated. The thickness of the bed and the quality of the coal are shown in figure 41, B, and also in the following section:

Section of Pomeroy coal bed in Logan mine at Pomeroy. Ohio.

	Ft.	in.
Coal, bony	 1	3
Coal		
Parting, very thin.		
Coal	 	3
Parting, very thin.		
Coal	 2	3
Clay.		
	5	5

A proximate analysis of a sample from this mine shows moisture 7.2, volatile matter 32.8, fixed carbon 50.7, and ash 9.3 per cent; an ultimate analysis gives carbon 66.47, hydrogen 5.39, oxygen 16.43, nitrogen 1.10, sulphur 1.32, and ash 9.29 per cent. The heat value is 12,000 B. t. u.

Section of Pomeroy coal bed in Maynard Bros.' mine, near Rutland, Ohio.

[See fig. 41, A.]		
Shale.	Ft.	in,
Coal, top		6
Coal, impure		7
Coal		3
Parting		1
Coal	1	0
Parting		1
Coal		1
Parting		큲
Coal		3
Coal, splint		23
Coal		4
Clay.		
	6	43

A proximate analysis of a sample from this mine shows moisture 7.6, volatile matter 33.4, fixed carbon 48.1, and ash 10.9 per cent, and an ultimate analysis gives carbon 65.29, hydrogen 5.20, oxygen 15.72, nitrogen 1.03, sulphur 1.83, and ash 10.93 per cent. Its heat value is 11,720 B. t. u. The average of five analyses gives ash 10.4 sulphur 2.46, moisture 6.5 per cent:

Bedford Township the bed is less than 2 feet | heat value 11,950 B. t. u.; the moisture in the thick, as shown in figure 42, B, but it expands | air-dried sample is about 4 per cent.

The coal dips below drainage on Ohio River a short distance above Pomeroy. At Syracuse it is 80 feet below the flood plain, and eastward its presence in workable thickness has been demonstrated only by the drill.

Southwest from the Pomeroy field, the coal bed thins and rises in the hills and has been extensively eroded as far as Raccoon Creek in Gallia County. Throughout this area the coal is commonly 2 to 4 feet thick, as shown in figure 43, A, and has been mined in a small way on many farms. South of Raccoon Creek the Pomeroy coal has been less eroded and under-

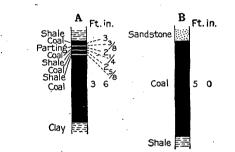


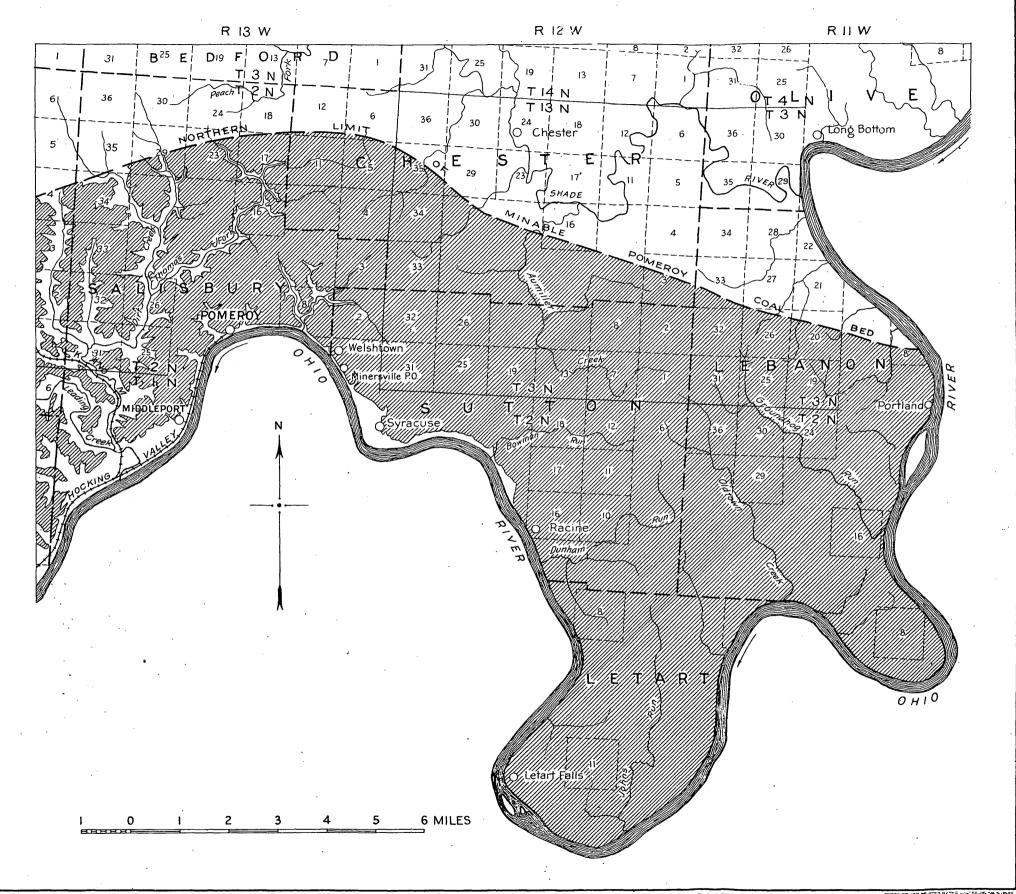
FIGURE 43.—Sections of Pomeroy (No. 8a) coal bed in Ohio. A, Cheshire Township, Gallia County; B, Mason Township, Lawrence County.

lies a large part of the extreme southern area of Gallia County and the adjacent part of Lawrence County. Its western limit is on Greasy Ridge in the eastern part of Lawrence County, where it attains a thickness of 5 feet, as shown in figure 43, B, and is an important source of fuel among the farmers. East of Greasy Ridge the coal attains in places a thickness of 2 feet to 3 feet 6 inches, but throughout most of the territory it is thinner and at present is of no value. Manifestly the Pomeroy coal in its southwest extension can never be more than a source of fuel for the residents of that region.

MEIGS CREEK (NO. 9) COAL BED.

General features.—The Meigs Creek (No. 9) coal, the highest of the important beds in the geologic column of Ohio, was named by C. N. Brown from a stream in Morgan County that drains an area in which this coal bed is well developed. It lies 80 to 100 feet above the Pittsburgh coal and is therefore easily identified. The Sewickley bed of Pennsylvania and West Virginia is its equivalent.

B. t. u. The average of five analyses gives Although the Meigs coal bed is due all the ash 10.4, sulphur 2.46, moisture 6.5 per cent; way from Jefferson County southwest to Gallia



MAP OF THE POMEROY COAL FIELD (POMEROY OR NO. 8a COAL BED), SOUTHEASTERN OHIO By F. A. Ray and D. Dale Condit

County it is of workable thickness in Belmont, or two stations along the narrow-gage road in Harrison, Monroe, Washington, Noble, and Morgan counties only, and even in these counties it is in places wanting. It has no characteristic structure such as that possessed by the Pittsburgh and Middle Kittanning beds. In places it consists of a solid block of coal, but more commonly it contains one or more clay, shale, or pyrite partings. Both floor and roof are irregular, rising or falling, and thus modifying its thickness. Especially is this true of the roof, which in places cuts out the coal entirely.

Belmont County.-Belmont County, which contains a larger area of this coal bed than any other county in Ohio, is underlain with the bed, except in the northwest corner, where the hills are not high enough; in the southwest part, where the coal has been swept away in the valleys; in the northeast corner, where the coal, though due, is absent; and along Wheeling, McMahon, and Captina creeks, which have cut their valleys below the horizon of this bed. The following section, measured by J. E. Hyde, near Bellaire, shows the Meigs Creek coal bed and its position with reference to other beds below:

Section of Meigs Creek coal bed and underlying rocks, near Bellaire, Ohio.

· · · · · ·	Ft.	in.
Shale, gray	$12 \cdot$	0
Limestone and shale	5	6
Shale, gray	3	3
Coal, Meigs Creek	5	0
Shale and clay	. 1	3
Limestone and shale	7	6
Sandstone	16	6
Coal		4
Clay		5
Coal	1	3
Limestone and shale	9	0
Sandstone and shale	7	0
Limestone (cement rock)	6	6
Shale and limestone	11	3
Limestone	4	Ò
Shale, gray	3	9
Coal, Pomeroy or Redstone	1	0
Shale, gray		9
Limestone and calcareous shale	10	0
Unseen	, 12	6
Pittsburgh coal.		
· · · ·	118	9

The coal has been mined for railroad shipment for nearly 35 years at Flushing, in northern Belmont County, the only place, except one below drainage.

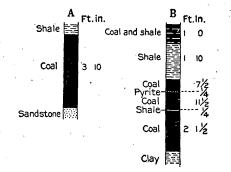
Noble County, from which the coal is shipped in this way.

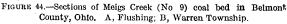
Section of Meigs Creek coal bed in Flushing Coal Co.'s mine, Flushing, Ohio.

• •	[See fig. 44, A.]	Ft. in.
Clay Coal		1 4
Clay.		5 2

A proximate analysis of a sample from this mine shows moisture 5, volatile matter 33.3, fixed carbon 48.9, and ash 12.8 per cent; an ultimate analysis shows carbon 66.31, hydrogen 4.95, oxygen 12.32, nitrogen 1.19, sulphur 2.41, and ash 12.82 per cent. Its heat value is 11,970 B. t. u.

The bed is known locally as the "Four-foot" coal, but it does not average that much. Nodules of pyrite are common and have to be





thrown out by the miners. Many farmers in the township have opened mines on their land for a local supply. In Wheeling Township, which lies east of Flushing, the coal bed is similar in thickness and is found where due, but in Colerain Township the bed thins and is of little or no value. Pease Township, forming the northeast corner of the county, is without the Meigs Creek coal bed, though this bed should be present everywhere in the hills. An interesting point is that as the Meigs Creek coal thins the higher beds thicken and become of value as a source of fuel for the farmers.

In an east-west belt, which includes the townships across the middle of the county, the coal bed is usually of workable thickness where it outcrops, but throughout large areas it lies Section of Meigs Creek coal bed in Malden mine, Barnesville,

01110.		
[See fig. 44, B.]		
		. in.
Shale and coal, "roof coal"	1	0
Shale and clay	1	10
Coal		$7\frac{1}{2}$
Pyrite		4
Coal		$11\frac{1}{2}$
Shale		4
Coal	. 2	$1\frac{1}{2}$
· · · ·		
1. P	6	7

A proximate analysis of a sample from this mine shows moisture 4.5, volatile matter 35.3,

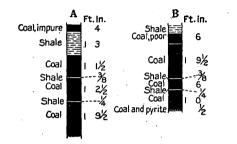


FIGURE 45.—Sections of Meigs Creek (No. 9) coal bed in Belmont County, Ohio. A, Flushing; B, Barnesville.

fixed carbon 47.1, and ash 13.1 per cent; an ultimate analysis shows carbon 65.83, hydrogen 4.99, oxygen 11.71, nitrogen 1.13, sulphur 3.27, and ash 13.07 per cent. Its heat value is 12,010 B. t. u.

The bed in this mine ranges from 3 feet 8 inches to 4 feet 3 inches in thickness and contains thin discontinuous partings of shale or pyrite. The coal has long been mined by farmers as the Upper Barnesville bed. Goshen Township, east of Warren Township, appears to be underlain by the Meigs Creek bed except in two small areas where streams have removed it. A measurement in the Statler mine, in the NE. $\frac{1}{4}$ sec. 36, shows 4 feet of coal whose heat value is 11,840 B. t. u. Union Township, north of Goshen, is almost wholly underlain by the Meigs Creek coal bed. In the Calbert mine, in the SE. 1 sec. 25, the bed is 4 feet 4 inches thick and has a heat value of 12,600 B. t. u. In another mine in this township the section shown in figure 45, A, was measured. The coal is hard and bright but here and there contains streaks of shale or bony coal. The mine supplies the neighborhood farmers and also several mills at Belmont and Bethesda. Richland Township, east of Union, appears to be underlain by the Meigs Creek

coal, except where the bed is cut out along McMahon and Wheeling creeks and their tributaries. The coal has been mined in a small way by several farmers. It shows well in the railroad cut at Glencoe, where it is about 85 feet above the Pittsburgh coal and measures approximately 4 feet in thickness. Another section is shown in figure 46, A. Smith Township, which lies south of Richland, is underlain by Meigs Creek coal except in a very small area in the extreme northeastern corner.

Section of Meigs Creek coal bed in Armstrong's mine, near Glencoe, Ohio.

	[See fig.	. 45, B.	1		
Shale.				-	Ft.
Coal, not mined					
Coal		• • • • •			 . 1
Shale					
Coal	 .				
Shale					
Coal					 . 1
Coal and pyrite.					
Coal and pyrite.					 • ••
					· 3

A proximate analysis of a sample from this mine shows moisture 3.5, volatile matter 34.8, fixed carbon 49.9, and ash 11.8 per cent; an ultimate analysis shows carbon 67.36, hydrogen 5.02, oxygen 11.06, nitrogen 1.05, sulphur 3.67,




FIGURE 46.—Sections of Meigs Creek (No. 9) coal bed in Ohio. A, Richland Township, Belmont County; B, Athens Township, Harrison County.

and ash 11.84 per cent. The heat value is 12,390 B. t. u.

The floor in this mine is uneven, and hence the thickness of the bed varies considerably. Thin, discontinuous partings of shale and pyrite are common. Pultney Township, which lies east of Richland, fronts on Ohio River and has been deeply trenched by McMahon Creek and its leading tributaries. The local bed has been opened on several farms and in sec. 5 is reported to be 4 feet thick. Mead Township, south of Pultney, is underlain by the Meigs Creek coal bed except along Pipe and Wegee creeks, where the coal has been removed | east part of Harrison County-Short Creek, by erosion. Athens, and Cadiz. In Cadiz Township it oc-

Section of Meigs Creek coal bcd in McMillen mine, NW. scc. 32, Mead Township, Belmont County, Ohio. Ft. in.

Clay	. 3	. 0	ł
Coal, not mined	-	4	
Coal	. 4	÷ 5	l
Shale.	_		ł
	7	′9	l

The southern tier of townships appears to contain the Meigs Creek coal wherever due, bu the bed is generally below drainage. In Somer set Township the bed ranges from 2 feet 6 inches to 4 feet in thickness and has been mined to a small extent by farmers. Along Capting Creek in Wayne, Washington, and York townships the coal is above drainage, except from the east part of Wayne to a point near the middle of Washington Township. The coal is said to have been mined in a disconnected way in the vicinity of Armstrongs Mills for more than 60 years and to range in thickness from 2 to $4\frac{1}{2}$ feet. About $1\frac{1}{2}$ miles south of the Belmont County line the coal is said to lie in the bed of Ohio River and to have been mined by stripping during low water.

From the preceding paragraphs it is apparent that the Meigs Creek bed contains a large tonnage of coal in Belmont County. Thus far it has been worked only in a small way, because those who were prepared to operate on a commercial scale have much preferred the thicker and better Pittsburgh bed, which lies only a short distance below.

The Meigs Creek bed, however, may be regarded as a fuel reserve which will be eagerly developed when the Pittsburgh bed is a thing of the past. The coal is of fair quality. Its sulphur content rarely equals 4 per cent and in one analysis made by the Ohio Geological Survey it is less than 2 per cent. The ash is high, reaching in some samples as much as 15 per cent and in few is as low as 10 per cent. The heat value usually ranges between 11,700 and 12,600 B. t. u. The average of seven analyses of samples taken in different parts of the county shows ash 12.2, sulphur 2.99, and moisture 4.6 per cent; the heat value is 12,140 B. t. u. and the moisture in air-dried samples is about 3 per cent.

Harrison County.—The Meigs Creek coal bed is present in only three townships in the south-

east part of Harrison County—Short Creek, Athens, and Cadiz. In Cadiz Township it occurs in so small an area that it may be neglected. In Athens Township the acreage is large and the coal has been made accessible by numerous streams which cut through it.

Section of Meigs Creek coal bed in Joshua Kirk mine, 1 mile west of New Athens, Ohio.

9	[See fig. 46, B.]		
1	Shale.	Ft.	in.
0	Coal		11
t	Parting		ł
	Coal		10
6	Parting		· 1
0	Coal	1	5^{-}
ď	Clay.		•
a		4	$2\frac{1}{2}$

A proximate analysis of a sample from this mine shows moisture 5.3, volatile matter 33.1, fixed carbon 51.3, and ash 10.3 per cent; an ultimate analysis gives carbon 68.67, hydrogen 5.21, oxygen 12.38, nitrogen 1.25, sulphur 2.20, and ash 10.29 per cent. The heat value is 12,340 B. t. u.

Section of Meigs Creek coal bed in Culberson mine, south of New Athens, Obio

УI	1100 1100003, 0110.		
1	· Ft.	in.	,
	Shale and impure coal 2	0	
t	Clay 1	8	
-		2	
t	Coal, top 2	11	
e	Shale	1	
Ŭ.	Coal, bottom 1	4	
-	Clay 2	0	
\mathbf{r}			
a	10	14	
	•	· · · · ·	-

An average thickness of 4 feet 6 inches is claimed for the coal bed in this mine. Nodules of pyrite are common and are sorted out by the miners. This coal has been mined on many farms for local use.

The Meigs Creek coal bed underlies practically all of the southern half of Short Creek Township and, as the Pittsburgh coal is below drainage, is an important source of fuel for the farmers.

Section of Meigs Creek coal bed on Lodge farm, in sec. 16, Short Creek Township, Harrison County, Ohio.

	Ft.	in.
Shale	3	0
Coal	2	9
Shale, in places absent.		
Coal	1	. 3

Noble County.-The Meigs Creek coal is found in Noble County in every township except Buffalo. East of Duck Creek, which crosses the coal field from north to south, the bed has been largely removed by tributaries to that stream and the coal underlies only the ridges. West of Duck Creek the coal underlies broader areas. It was formerly worked for shipment on the narrow-gage road, a few miles west of Summerfield, and it has been opened at many places by farmers in every township where the coal is present. As the county is not well supplied with shipping facilities, the local supply of coal is at present not valuable. In due time it will doubtless be extensively mined for shipment.

As stated, the Meigs Creek coal east of Duck Creek is limited to the divides between streams. In Marion Township the hills rise well above the coal, but the bed is uncertain and in places is not of workable thickness.

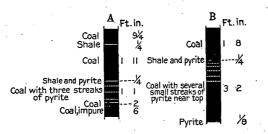


FIGURE 47.—Sections of Meigs Creek (No. 9) coal bed in Noble County, Ohio. A, Marion Township; B, Elk Township.

Section of Meigs Creek coal bed in mine on Hague farm, SW. 1 sec. 12, Marion Township, Noble County, Ohio.

[See fig. 47, A.]	Ft.	in.
Coal	•	9 1
Shale		14
Coal	. 1	11
Shale and pyrite	-	1
Coal, with three pyrite streaks		.1
Coal	-	2
Coal, impure, not mined	-	6
	4	53

A proximate analysis of a sample from this mine shows moisture 3.1, volatile matter 37.4, fixed carbon 46.7, and ash 12.8 per cent; an ultimate analysis gives carbon 65.61, hydrogen 5.09, oxygen 9.93, nitrogen 0.92, sulphur 5.60, and ash 12.85 per cent. The heat value is 12,130 B. t. u.

Stock Township, south of Marion, has considerable coal, though extensively trenched by a branch of Duck Creek. The thickness

of the bed may average 4 feet with a maximum of 5 feet, but it usually includes several discontinuous shale or pyrite layers. One test of the coal gave 12,510 B. t. u. Elk Township, south of Stock, is an important mining center for an area without a railroad. The mines are in the northeast corner of the township, near the village of Stafford, and the coal is hauled long distances by the farmers.

Section of Meigs Creek coal bed in mine on G. W. Love farm on Shaler Run in Elk Township, Noble County, Ohio.

[See fig. 47, B.] Coal.		in. 8
Shale and p y rite. Coal with "smut" bands near top Pyrite	3	4 2 1
		 103

A proximate analysis of a sample from this mine shows moisture 3.1, volatile matter 38.4, fixed carbon 46.2, and ash 12.3 per cent; an ultimate analysis shows carbon 66.18, hydrogen 5.11, oxygen 9.52, nitrogen 0.86, sulphur 6.00, and ash 12.33 per cent. The heat value is 12,360 B. t. u.

The roof of the coal in this township varies much, and in places numerous "rolls" or "horses" of clay with nodules of pyrite partly or entirely cut out the coal. Most of these breaks are 10 to 12 inches wide and have steep or vertical walls, as if the material had been deposited in canyon-like trenches cut in the coal.

Jefferson Township, which lies west of Elk consists of high, narrow ridges separated by deep valleys. The area of the coal is not large, though adequate for local needs. Enoch Township, north of Jefferson, has a small area of coal near the tops of the ridges. A sample from the southwest corner of the township has a heat value of 12,690 B. t. u. The remaining townships east of Duck Creek contain at the most small areas of this coal bed.

West of Duck Creek the Meigs Creek coal bed has suffered less stream erosion and therefore is not confined to ridges and hills. Brookfield Township, which forms the northwest corner of the county, contains a large area of the coal, which has long been mined for local use among the farmers in the village of Cumberland. Section of Meigs Creek coal bed in mine on Hunter farm, NW. 1 sec. 4, Brookfield Township, Noble County, Ohio.

	Ft.	in.
Coal, bony		$5\frac{1}{2}$
Shale		3
Coal		8 1
Shale and pyrite		3
Coal	1	$3\frac{1}{2}$
Shale and coal		$1\frac{1}{2}$
Coal with two "smut" bands		10½
Pyrite, quite persistent.		18
Coal, hard		$4\frac{1}{2}$
Coal in floor, not mined		$9\frac{1}{2}$
. –	4	83

A proximate analysis of a sample from this mine shows moisture 4.8, volatile matter 37.3, fixed carbon 48.1, and ash 9.8 per cent; an ultimate analysis gives carbon 66.01, hydrogen 5.26, oxygen 12.35, nitrogen 0.97, sulphur 5.59, and ash 9.82 per cent. The heat value is 12.300 B. t. u.

The coal bed in this mine ranges from 4 feet 4 inches to 5 feet in thickness, but its upper $5\frac{1}{2}$ inches consists of bony coal and is generally rejected. Also from 4 to 8 inches of good coal is left in the floor of the mine, owing to the quantity of water that the bed contains. In Sharon Township, which lies south of Brookfield, the coal bed generally is 3 to $3\frac{1}{2}$ feet in thickness in the northern part of the township and 4 to $4\frac{1}{2}$, feet in the southern part. In places the roof is weak and requires careful timbering. Thin shale partings, balls, and lenses of pyrite are common. Jackson Township forms the southwestern corner of the county and probably has as large an area of this coal bed as any other two townships in the county combined. The coal has been mined by farmers at many places, especially in the northwest part of the township; and from these mines the fuel is hauled for miles in all directions. In many places the bed is divided into two benches by a bed of clay, which may have a thickness of 18 inches. In places in sec. 10 the coal bed is 6 feet thick, but in sec. 19 a bed of sandstone reduces it to 4 feet.

The average of six analyses from samples taken in various parts of the county shows ash 11.6, sulphur 5.58, and moisture 3.3 per cent. The heat value is 12,320 B. t. u.

These results show an increase in sulphur to nearly twice that in Belmont County, a decrease in moisture, and a slight increase in heat value.

Morgan County.—The Meigs Creek coal bed extends west from Noble County into Morgan, where it is of workable thickness nearly everywhere east of Muskingum River but is worthless and in places absent west of that stream. Just east of the river the coal is limited to ridges and hilltops, but nearer the Noble County line it lies lower and hence has been less removed by stream action. The field is drained by Meigs Creek, from which stream the coal received its name.

Manchester Township, forming the northeast corner of the county, contains a large area of the coal, which has long been mined near




FIGURE 48.—Sections of Meigs Creek (No. 9) coal bed in Morgan County, Ohio. A, Manchester Township; B, Bristol Township.

Reinersville and is hauled thence by farmers many miles.

Section of Meigs Creek coal bed in L. H. Grandstaff mine, in the SW. 1 sec. 29, Manchester Township, Morgan County, Ohio.

· .	Ft.	in.
Clay, reported thickness	15	0
Coal, not mined		8
Coal	1	2
Pyrite		1
Coal	1	- 1
Coal, shale, and pyrite		41
Coal	1	0
Pyrite		. 1
Coal		81

19 11§

A proximate analysis of a sample from this mine shows moisture 4.1, volatile matter 37.6, fixed carbon 47.6, and ash 10.7 per cent; an ultimate analysis shows carbon 66.19, hydrogen 5.10, oxygen 12.11, nitrogen 0.87, sulphur 5.07, and ash 10.66 per cent. The heat value is 12,200 B. t. u.

In addition to such impurities as are shown in the section given above numerous paper-like layers of shale traverse the bed. The coal is bright and when iridescent is called peacock

Bristol Township, which lies west of coal. Manchester Township, has thousands of acres of Meigs Creek coal beneath its hills and ridges. One test shows 4.3 per cent sulphur and 12,110 B. t. u. The thickness of the coal bed, where tested (see fig. 48, B), is 3 feet 91 inches, exclusive of partings. A measurement made on the A. E. Smith farm in sec. 25 shows 5 feet 4 inches of coal in three benches, of which the thickest (10 inches) was not mined. Meigsville Township lies south of Bristol and contains a large area of the Meigs Creek coal.

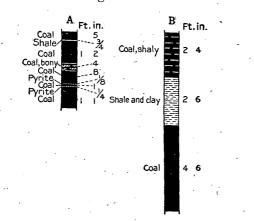


FIGURE 49.-Sections of Meigs Creek (No. 9) coal bed in Ohio. A Meigsville Township, Morgan County; B, Aurelius Township, Washington County.

Section of Meigs Creek coal bed in F. S. Murray mine, sec 20, Meigsville Township, Morgan County, Ohio.

[See fig. 49, A.]		
Clay.	Ft.	in.
Coal, usually about 5 inches thick		14
Shale		34
Coal, "smut" streak near middle	1	2
Coal; bony		4
Coal		8
Pyrite		ł
Coal		1
Pyrite		1
Coal		1
	3	6 7

A proximate analysis of a sample from this mine shows moisture 5.1, volatile matter 36.1, fixed carbon 47.1, and ash 11.7 per cent; an ultimate analysis gives carbon 64.77, hydrogen 5.06, oxygen 12.67, nitrogen 0.87, sulphur 4.89, and ash 11.74 per cent. The heat value is 11,930 B. t. u.

of the county and contains a larger area of practice was discontinued many years ago.

Meigs Creek coal than any other township in the county. The bed usually ranges from 2 feet 6 inches to 4 feet 4 inches in thickness and is divided into two benches, separated by 1 to 6 inches of shale or impure coal. Both floor and roof are irregular, and the thickness of the bed changes abruptly. Windsor Township, north of Muskingum River, appears to be underlain by a solid block of coal 3 feet to 3 feet 6 inches thick. An average of three analyses from samples taken in different townships shows ash 10.9, sulphur 4.75, and moisture 4.8 per cent. The heat value is 12,080 B. t. u.

Washington County.-In Washington County the Meigs Creek coal bed is present, under a large area between Muskingum and Little Muskingum rivers and north of Cow Run. It is believed to be of workable thickness throughout nearly this area and at three places outside of it-in the valley of Cow Run: a short distance west of Newport, where the Burning Springs anticline brings it far above drainage; and in the extreme southeast corner of the county. The areas of coal in these three places, however, are small and can never be of more than local value.

The Meigs Creek coal bed has been given several names in Washington County, and some people are still confused as to its position. Both the coal bed and the Ames limestone are well shown along the valley of Duck Creek, a short distance north of the Washington County line, and the coal can be followed down this valley to the point where it passes below drainage at the mouth of Cow Run. The position of the coal with reference to the Ames limestone proves it to be the Meigs Creek bed beyond a reasonable doubt. The coal bed is thickest and most persistent in the townships along the northern border of the county and is there a valuable bed which will, some day, be the basis of important mining operations, though at present it is worked for local market only.

Aurelius, the northernmost township in the county, contains a large acreage of Meigs Creek coal, though much has been swept away by Duck Creek. Formerly the fuel was mined Center Township forms the southeast corner for shipment by rail at Macksburg, but the 5 4

6 7

Section of Meigs Creek coal bed on Charles Schimmel's land, sec. 28, Aurelius Township, Washington County, Ohio.

	FC.	m.]
Coal, lower part only of upper bench		9 1
Coal, lower part only of upper bench Shale and clay	. 1	3
Coal		8
CoalShale		5
Coal	. 2	31
· · ·		

A proximate analysis of a sample from this mine shows moisture 3.4, volatile matter 37.9, fixed carbon 49.1, and ash 9.6 per cent; an ultimate analysis gives carbon 68.33, hydrogen 5.31, oxygen 10.85, nitrogen 0.90, sulphur 5.03, and ash 9.58 per cent. The heat value is 12,750 B. t. u.

Section of Meigs Creek coal bed on A. F. Wooster's la in valley of Duck Creek, Aurelius Township, Washing County, Ohio.	ton
Ft. Coal. 2 Shale 1 Coal. 2	3

Another section of the Meigs Creek coal bed in Aurelius Township is shown in figure 49, B.

Salem Township, which lies south of Aurelius, is crossed by the deep valley of Duck Creek. The coal appears to be present in this township wherever it is due and to be of good thickness. It has been worked on many farms and is the local source of fuel among the residents. Along Bear Creek, in the southwest part of the township, the coal bed measures 4 to 5 feet and is almost free from partings. East of Duck Creek, in this township, the bed is thick and is divided into two benches by a thick bench of shale or clay.

Section on Twiggs farm on Pawpaw Creek, Salem Township, Washington County, Ohio.

	Ft.	in.
Coal	2	6
Shale		
Coal	3	0
,	6	6

The coal is thinner in the southern part of the township, where it measures about 4 feet; over the line in Fearing Township it is still thinner and is probably worthless.

The Meigs Creek coal is well developed in the parts of Waterford and Adams townships east of Muskingum River, where it usually reserve for future generations.

73210-17----4

ranges from 2 to 4 feet in thickness and is divided into two parts by a thick bed of shale or clay. The best known mine is at Coal Run, on Muskingum River. It has been worked discontinuously for 25 years and supplies many farmers and occasionally ships a barge load to Marietta.

Section of Meigs Creek coal bed in the Felix mine at Coal Run, Washington County, Ohio.

Clay.	\mathbf{Ft}	. in.	
Coal		6	
"Smut" streak			
Coal			
Coal, pyrite and shale		37	
Coal, with two pyrite streaks		117	
Coal, forming floors in entries		4	
		E 7	

A proximate analysis of a sample from this mine shows moisture 2.9, volatile matter 37.5, fixed carbon 46.7, and ash 12.9 per cent; an ultimate analysis gives carbon 65.88, hydrogen 5.05, oxygen 9.71, nitrogen 0.92, sulphur 5.55, and ash 12.89 per cent. The heat value is 12,250 B. t. u.

In Liberty Township and the northwest part of Ludlow the coal bed has a good thickness and is well exposed along Campbells Run and Pawpaw Creek. The following measurement was made in a cut at Germantown:

Section of Meigs Creek coal bed at Germantown, Ohio.

$\begin{array}{c} g \\ Coal \\ \hline \\ Clay \\ \hline \\ \\ \hline \\ Coal \\ \hline \\ \\ \end{array} \begin{array}{c} 1 \\ 0 \\ \hline \\ \\ 0 \\ \hline \\ \end{array} \begin{array}{c} 1 \\ 0 \\ \hline \\ 0 \\ \hline \\ \end{array} \begin{array}{c} 1 \\ 0 \\ \hline \\ 0 \\ \hline \\ \end{array} \begin{array}{c} 1 \\ 0 \\ \hline \\ 0 \\ \hline \\ \end{array} \begin{array}{c} 1 \\ 0 \\ \hline \\ 0 \\ \hline \\ \end{array} \begin{array}{c} 1 \\ 0 \\ \hline \\ 0 \\ \hline \\ \end{array} \begin{array}{c} 1 \\ 0 \\ \hline \\ 0 \\ \hline \\ \end{array} \begin{array}{c} 1 \\ 0 \\ \hline \\ 0 \\ \hline \end{array} \begin{array}{c} 1 \\ 0 \\ \hline \\ 0 \\ \hline \end{array} \begin{array}{c} 1 \\ 0 \\ \hline \\ 0 \\ \hline \end{array} \begin{array}{c} 1 \\ 0 \\ \hline \\ 0 \\ \hline \end{array} \begin{array}{c} 1 \\ 0 \\ \hline \\ 0 \\ \hline \end{array} \begin{array}{c} 1 \\ 0 \\ \end{array} \begin{array}{c} 1 \\ 0 \\ \hline \end{array} \begin{array}{c} 1 \\ 0 \\ \hline \end{array} \begin{array}{c} 1 \\ 0 \\ \end{array} \end{array}$	1		Ft.	in.	
Clay1 6 Coal	3	Coal	. 2	6	
Coal <u>3 0</u>	-	Clay	. 1	6	
· · · · · · · · · · · · · · · · · · ·		Coal	. 3	0	,

The lower bench appears to be the better in quality, though both are mined.

Section on McCurdy farm, in the NW. 1 sec. 34, Ludlow Township, Washington County, Ohio.

		Ft.	in.	
n.	Coal	·2	2	
6	Clay	1	0	
0	Coal	. 2	4	
0				
		5	6	
0				

The coal bed thins abruptly to the north in Ludlow Township, and on the Payne farm in sec. 16 it measures only 8 inches. The quantity of coal in Liberty and Ludlow townships is large and as yet has scarcely been touched by the miner. Like the rest of the Meigs Creek coal in Ohio it forms a large fuel reserve for future generations.

Monroe County.-The area of the Meigs Creek coal bed above drainage in Monroe County is small and is confined to a narrow strip that borders Noble County and that may be considered as an extension of the Noble County field and to a small area near the hamlet of Mechanicsburg, in the southeast corner of Perry Township. Probably not more than two sections in Seneca Township have the coal in workable thickness, but Franklin and Bethel townships have larger areas and in them coal is mined on several farms. The coal bed is thickest along the Noble County line, where it measures about 4 feet. Eastward it thins abruptly and beyond the middle of the townships is of minable thickness in few if any places. The coal bed consists of two benches, separated by shale, 6 to 18 inches thick.

Probably the Meigs Creek coal of Belmont County extends south into northern Monroe County but is below drainage, and specific data as to its thickness and quality are lacking.

Muskingum and Guernsey counties.—The Meigs Creek coal underlies the high hills and ridges in the southeast corner of Muskingum County and to a much smaller extent in the adjacent part of Guernsey County. Meigs and Rich Hill contain more of this coal bed than do any other townships in Muskingum County; the bed generally measures 3 to 4 feet in thickness and contains two or more shale partings.

UNIONTOWN AND WAYNESBURG COAL BEDS.

Near the village of Harrisville, in the extreme southeast corner of Harrison County, the Uniontown coal is found in the highest hills, about 100 feet above the Meigs Creek bed, and was formerly mined on a very small scale. In northern Belmont County it is also found 100 to 110 feet above the Meigs Creek coal. The bed is about 2 feet thick at Flushing but thickens a little to the east, and in Colerain Township measures 3 to 4 feet. The position of this coal bed with reference to those below is shown in the section below:

Section at Barton, Ohio. [By J. E. Hyde.]

	Ft.	
Shale with a few thin layers of sandstone		
Coal, Uniontown	3	0
Unseen	45	0
Sandstone, thin bedded	13	0
Limestone	10	8
Shale	. 3	0

		•
	Ft.	iu.
Unseen	7	4
Limestone	3	0
Unseen	12	6
Sandstone, shaly	3	5
Limestone and shale	19	2
Limestone	13	2
Limestone and shale	20	1
Shale	1.	10
Coal, Meigs Creel:	2	3
Sandstone, shaly	5	2
Shale, black		2
Coal		8
Shale and very thin limestone layers	4	0
Shale	5	2
Unseen	5	0
Limestone and shale	41	4
Unseen	25	0
Coal, Pittsburgh.		
	268	11

The Uniontown coal, according to Hyde, ranges from 110 to 145 feet above the Meigs Creek coal in this part of Belmont County. It is known locally as the "Three-foot seam" and has been mined in a very small way at several places in Colerain Township. About 100 feet above the Uniontown coal in this part of Belmont County is another coal bed in the hilltops which is known among the farmers as the "Upper Six-foot bed" and also as the "Cut seam," from its exposure in the cut on the Colerain pike at the top of the hill back of Martins Ferry. This coal, which has been worked at Colerain, is of poor quality and belongs in the Dunkard group. In Pease Township, which lies east of Colerain, the Uniontown or "Three-foot" coal has been worked at a number of places, especially in secs. 35 and 36. In that locality a coal bed 2 feet 6 inches in thickness was noted lying from 25 to 40 feet below the Uniontown coal.

The Uniontown coal has been mined by farmers at many other places in Belmont County. Near St. Clairsville the coal has been mined on a number of farms, but the bed is thin and the output very small. In the vicinity of Belmont, Goshen Township, in the southeast corner of Union Township, and along the southward-flowing tributaries of Captina Creek this coal has been worked in numerous places. To sum up, the Uniontown coal occupies large areas in the hills of Belmont County, but the bed is thin and the coal of rather poor quality. Although it has been mined on many farms the quantity removed is insignificant, and it may be regarded as a fuel reserve which will

Ma

Le

be eagerly sought when the underlying Pittsburgh and Meigs Creek coals have been exhausted. Two or three western States are now mining coals for railroad shipment that are not thicker and apparently are not superior in quality to the Uniontown. This coal is mined by farmers along Sunfish Creek and probably at several other places in Monroe County.

The Waynesburg coal, which forms the summit of the Monongahela formation, is of very little value as a source of fuel. Its thickness varies and it is only in small areas that it is workable. The coal is at its best in the southern part of Belmont County, where it ranges in thickness from 2 to 4 feet. Condit reports that it is mined in the vicinity of Alledonia station, at Somerton, and along Bend Fork east of Hunter. It was formerly mined on the Yocum farm near Somerton, Somerset Township, for use in a mill, but the mine was abandoned because of trouble with water. The coal is reported to be less than 3 feet thick and of poor quality. It thins to the south and in the adjacent part of Monroe County is reported worthless.

COAL BEDS OF THE DUNKARD GROUP.

The Dunkard group, formerly known as the "Upper Barren Coal Measures," is the youngest formation in Ohio and is found only in the high hills and ridges in the eastern and southern parts of the State. The group includes two formations, the Greene above and the Washington below. Orton assigned to it a thickness of 500 feet, but recent work by Stauffer increases this to 636 feet. The formation rests on the Waynesburg coal, the top member of the Monongahela formation, and extends from that bed to the tops of the highest hills and ridges.

The following section, measured by C. R. Stauffer, shows the composition of the group as exposed near Jacobsburg, Belmont County:

Section of Dunkard group and upper part of the Monongahela formation in Belmont County, Ohio. Dunkard group:

Shale, gray, to top of hill back of barn on	Ft.	in.
A. R. Kelsey's farm	12	8
Sandstone, rather massive, micaceous, gray,		
passing into shale	3	8
Shale, gray	17	2
Shale, black to bluish, resembling a coal blos-		
som; contains plant fragments	2	10
Limestone, clayey, gray; weathers rapidly	3	1

	Ft.	in.
Shale, blue to drab, soft	1	4
Limestone, gray, containing ostracodes		9.
Shale, gray, with some limestone nodules		11
Limestone, nodular, gray	1	3
Shale, soft, gray, with numerous calcareous		
nodules	11	0,
Sandstone, thin bedded, gray	2	0.
Shale, soft, fissile, gray	11	6
Limestone, drab, in thin layers, with calca-		
reous shale between; fossiliferous; Upper		
Washington limestone member	3	0
Shale, soft, clayey, red and gray	21	4
Concealed (aneroid reading).	.10	0
Sandstone, gray	1	4
Concealed (aneroid reading)	16	0
Sandstone, thin, cross-bedded	4	0
Shale, soft, gray	20	0
Limestone, compact drab and clayey gray		
shale; lower layer nodular; fossiliferous;		•
Middle Washington limestone member	6	10
Shale, gray and red, with several thin coal	Ŭ	
blossoms and nodules of sandstone	25	4
Coal, Washington	4	. 6
Shale, greenish gray to buff, with a few con-	-1	. U ,
cretionary nodules	17	6
Sandstone, micaceous, gray		10
	<u>5</u> 5	10
Shale, micaceous, sandy, gray	5	.1.0
Sandstone, gray to yellowish, micaceous,	10	8
laminated.	13	0
Shale, gray to buff, containing some small	10	•
iron nodules	19	0
Sandstone, micaceous, gray	1	5 2
Shale, sandy, gray to buff, micaceous	12	_
Sandstone, gray, laminated, micaceous	2	9
Shale, fissile, gray	9	10
Sandstone, micaceous, gray	1	10
Shale, gray to buff, sandy.	8	10
Limestone, blue, shaly, containing ostra-	п	
codes; Elín Grove limestone member	1	4
Shale, gray	2	0
onongahela formation:		~
Coal, Waynesburg, upper bench	1	0
Shale, gray to drab, sandy, micaceous	2	9
Sandstone, gray, cross-bedded and in places		
shaly, micaceous; contact with coal be-	· • • ·	;
low irregular.	5	8
Coal, Waynesburg, lower bench	-1	. 6
vel of Ohio River & Western Railway at School		
No. 12.	^	· •
	203	5

Concerning the rocks of the Dunkard, Stauffer writes:

A large part of the Dunkard in Ohio is to be classed as red beds, although the Monongahela formation and even the Conemaugh are not without their red shales, which in the Monongahela are often so like those of the Dunkard as to make them easily confused if it were not for other rather easily identified strata associated therewith. There are but few really red sandstones and those usually only coated red on the outside or weathered surface in the Dunk-

81

ard formation of Ohio. The red is thus almost confined to the shale. In the northern part of the Dunkard area the red beds are to be found chiefly in the upper part of the formation, but to the southward most of the shale in the whole formation is red. In the main these shales, sandstones, limestones, and beds of coal represent land, swamp, and fresh-water deposits, but the presence of gypsum in certain of the shales and sandstones and again marine or brackish-water fossils in other beds indicates that these conditions at times gave place to others of a very different character.

From the economic standpoint the shales and sandstones occupy the place of most importance both now and for the future. The shales are being utilized, at Marietta, in the manufacture of brick, while in the same general locality three or four of the sandstones are extensively used in the manufacture of grindstones.

The coals of the Dunkard have little or no value in Ohio. The principal beds are the Waynesburg "A," Washington, Washington "A," Jollytown, Dunkard, and Nineveh, but these are in many places represented by streaks only, and not one of them is regularly mined in Ohio. Near Alledonia, Belmont County, the Waynesburg "A" coal is 18 inches thick and has been worked in a few places by farmers. The Washington is the best developed and most persistent coal bed in the Dunkard. It to the United States Geological Survey.

Vinton.

Madison.

measured over 7 feet in the deep cut on the Colerain pike above Martins Ferry but is impure and can not be marketed under existing conditions. This coal is found elsewhere in Belmont County and in places in Monroe and Washington counties. Farmers have tested it at many places but have always been disappointed.

COMPOSITION OF OHIO COALS.

The following tables showing the composition of Ohio coals were compiled from Bulletin 9 of the Ohio Geological Survey and from recent publications of the United States Geological Survey and Bureau of Mines.

The samples were cut under the same general conditions, which are those prescribed by the United States Geological Survey. It is believed, therefore, that comparisons can safely be made and that the figures are a fair representation of the composition of Ohio coals.

In the "Reference" column "Ohio" refers to the Geological Survey of Ohio, "Mines" to the United States Bureau of Mines, and "U.S.G.S."

Ohio

12,470

13.69

Analyses of Ohio coals.

[Made by Ohio Geological Survey, U. S. Bureau of Mines, and the United States Geological Survey.]

Sharon coal (No. 1).

							, .			·				·
·		Mine or		Proxim	nte.			U	ltimate	•			Referen	ce.
County.	Township.	labora- tory number.	Mois- ture.	Volatile matter.	Fixed car- bon.	Ash.	Sul- phur.	Hy- dro- gen.	Car- bon.	Nitro- gen.	Oxy- gen.	British thermal units. ¹	Organiza- tion.	Bull. No.
Jackson Do	Libertydo	15188 15189	13.6 12.8	31.8 31.5	50.4 47.9	4.2 7.8	0.86 .97			· · · · · · · · · · · · · · · · · · ·		11,680 11,270	Mines	
	· · · · · · · · · · · · · · · · · · ·			Quak	ertown	còal (l	No. 2).	-						<u> </u>
Jackson	Milton		9.3	33.0	54.2	3.5	1.25					12,530	Ohio	
				Cla	rion co	al (No.	4a).							
Do. Do. Scioto. Jackson. Do. Do.	Decatur. do. Washington. Bloom. Madison. Bloomfield Milton. do. do. do. do. do. do. do. do. do. do	65 67 68 66 64 63 55 56 56 56 1897 1897 1897 61 2208 2209	$\begin{array}{c} 6.3\\ 5.9\\ 6.1\\ 6.8\\ 4.9\\ 5.3\\ 5.6\\ 5.7\\ 5.3\\ 8.4\\ 7.5\\ 8.4\\ 7.5\\ 8.4\\ 7.5\\ 8.6\\ 7.4\\ 5\\ 6.8\\ 7.4\end{array}$	35.3 37.2 38.5 39.1 37.9 35.7 37.4 38.9 39.7 41.0 41.3 39.9 40.1 40.1 41.6	$\begin{array}{c} 41.0\\ 41.6\\ 45.5\\ 43.0\\ 46.0\\ 45.7\\ 43.8\\ 47.4\\ 45.5\\ 46.2\\ 45.3\\ 42.7\\ 44.2\\ 46.5\\ 42.7\\ 44.2\\ 46.5\\ 45.8\\ 45.8\\ 44.8\\ 45.5\\ 45.8\\$	$\begin{array}{c} 17.\ 41\\ 15.\ 28\\ 9.\ 94\\ 11.\ 86\\ 9.\ 34\\ 13.\ 70\\ 13.\ 54\\ 8.\ 09\\ 9.\ 80\\ 8.\ 61\\ 8.\ 40\\ 6.\ 7\\ 10.\ 5\\ 11.\ 21\\ 8.\ 85\\ 7.\ 7\\ 6.\ 2\end{array}$	$\begin{array}{c} 5.29\\ 5.361\\ 3.61\\ 5.10\\ 3.45\\ 6.14\\ 6.08\\ 3.70\\ 4.08\\ 3.73\\ 3.72\\ 3.10\\ 5.44\\ 4.16\\ 4.23\\ 3.342\\ 2.77\end{array}$	4.91 5.06 5.42 5.26 5.33 4.89 4.98 5.42 5.33 4.89 5.43 5.50 5.36 5.44		1.07 1.18 1.22 1.23 1.23 1.23 1.23 1.23 1.28 1.28 1.28 1.28 1.28 1.28	13.40 12.90 14.28 13.24 15.35 11.47 12.12 14.16 13.31 13.45 14.58 	$\begin{matrix} 10,740\\ 11,130\\ 11,960\\ 11,730\\ 11,700\\ 11,500\\ 12,280\\ 12,280\\ 12,210\\ 12,360\\ 12,210\\ 12,250\\ 12,360\\ 12,210\\ 12,250\\ 12,340\\ 12,510\\ \end{matrix}$	Ohio do do do do do do do do do do Ohio do	9 9 9 9 9 9 9 9 9 9 2900 290 290

¹ British thermal units may be reduced to pound calories by multiplying by 0.5556 and to French calories by multiplying by 0.252.

THE COAL FIELDS OF OHIO.

Analyses of Ohio coals-Continued.

Lower Kittanning coal (No. 5).

····		Proximate. Ultimate.					Proximate. Ultimate.					Reference.		
County.	Township.	Mine or labora- tory number.	Mois- ture.	Volatile matter.	Fixed car- bon.	Ash.	Sul- phur.	Hy- dro- gen.	Car- bon.	Nitro- gen.	Oxy- gen.	British thermal units.	Organiza- tion.	Bull. No.
Do Perry Do Muskingum Jefferson. Tuscarawas Do	Knox Sandydo	74 75 76 1898 1899 71 72 73 77b 77 3968 3069 -77a	$\begin{array}{c} 7.6\\ 8.1\\ 9.4\\ 9.0\\ 6.8\\ 6.7\\ 5.0\\ 2.53\\ 5.3\\ 5.6\\ 4.5\\ 5.2\end{array}$	$\begin{array}{r} 38.5\\ 34.5\\ 35.2\\ 36.7\\ 37.8\\ 35.2\\ 37.1\\ 39.8\\ 38.5\\ 38.5\\ 38.7\\ 36.3\\ 39.9\\ 36.9\end{array}$	$\begin{array}{c} 45.1\\ 47.7\\ 49.0\\ 46.3\\ 43.9\\ 47.8\\ 49.1\\ 47.8\\ 49.1\\ 47.4\\ 51.6\\ 48.3\\ 49.4\\ 47.1\\ 53.2 \end{array}$	$\begin{array}{c} 8.79\\ 9.71\\ 7.42\\ 7.6\\ 9.3\\ 10.12\\ 7.77\\ 7.40\\ 7.71\\ 8.7\\ 8.5\\ 4.72\end{array}$	$\begin{array}{c} 3.20 \\ 2.13 \\ 2.65 \\ 4.08 \\ 4.41 \\ 4.72 \\ 2.58 \\ 4.80 \\ 3.82 \\ 3.25 \\ 2.89 \\ 3.73 \\ 2.17 \end{array}$	5.59 5.44 5.47 5.26 5.47 5.37 5.38 5.46 5.50	66. 71 65. 54 66. 63 64. 78 68. 34 68. 07 74. 20 69. 75 73. 84	$1.27 \\ 1.23 \\ 1.37 \\ 1.22 \\ 1.24 \\ 1.18 \\ 1.27 \\ 1.18 \\ \\ 1.41 \\ 1.41 \\ 1.41 \\ 1.41 \\ 1.27 \\ 1.41 \\ 1$	14.44 15.95 16.46 13.86 15.25 12.81 7.93 12.65	12,200 11,930 12,190 11,900 11,860 12,390 12,570 13,660 12,900 12,850 13,500	Ohiodo dodo Ohio do do Ohio do Ohio do Ohio do Ohio Ohio do Ohio Ohio Ohio do Ohio do Ohio do Ohio do Ohio do do Ohio do do Ohio do	9 9 290 290 9 9 9 9 9 9 9 332 332 332
	I <u></u>	I	I	Middle	Kittann	ing coa	il (No. 6	5).	<u>!</u>	I			I	<u> </u>
Lawrence. Do. Gallia. Athens. Do. Do.	do	$\begin{array}{c} 104\\ 102\\ 103\\ 103\\ 111\\ 112\\ 108\\ 109\\ 105\\ 110\\ 113\\ 114\\ 118\\ 120\\ 107\\ 117\\ 116\\ 133\\ 131\\ 131\\ 131\\ 122\\ 123\\ 138\\ 127\\ 125\\ 126\\ 128\\ 128\\ 127\\ 125\\ 128\\ 139\\ 132\\ 138\\ 135\\ 139\\ 139\\ 139\\ 135\\ 139\\ 139\\ 139\\ 139\\ 139\\ 139\\ 139\\ 139$	$\begin{array}{c} 066142789957554523788802999727417045576493136463547849313347859517798880299972741704555445354734478595177988876666666666666666$	$ \begin{array}{ c c c c c c c c c c c c c c c c c c c$	$\begin{array}{c} 50.1\\ 48.2\\ 9\\ 50.9\\ 49.2\\ 48.2\\ 84.2\\ 50.9\\ 49.2\\ 48.2\\ 45.2\\ 48.2\\ 45.2\\ 48.2\\ 52.6\\ 52.3\\ 49.2\\ 55.3\\ 6\\ 55.3\\ 49.2\\ 55.3\\ 49.2\\ 55.3\\ 6\\ 51.2\\ 49.2\\ 55.3\\ 6\\ 51.2\\ 49.2\\ 55.3\\ 6\\ 51.2\\ 49.2\\ 55.3\\ 6\\ 51.2\\ 49.2\\ 49.2\\ 55.3\\ 6\\ 51.2\\ 49.2\\ 49.2\\ 55.6\\ 6\\ 50.2\\ 49.5\\ 50.5\\ 6\\ 50.5\\ 50$	$\begin{array}{c} 4.82\\ 10.92\\ 8.52\\ 8.49\\ 7.82\\ 8.52\\ 8.05\\ 7.82\\ 8.05\\ 7.82$	$\begin{array}{c} 3.\ 61\\ 3.\ 324\\ 3.\ 51\\ 90\\ 2.\ 28\\ 4.\ 25\\ 5.\ 52\\ 5.$	$\begin{array}{cccccccccccccccccccccccccccccccccccc$	71. 82 64. 95 65. 71 69. 25 69. 21 67. 40 66. 26 67. 33 68. 40 69. 52 69. 21 67. 40 69. 30 70. 58 68. 40 69. 30 69. 30 70. 30 68. 40 68. 40 68. 40 68. 40 68. 40 68. 40 68. 40 68. 40 68. 43 68. 43 68. 43 68. 43 68. 77 68. 06 65. 43 68. 71. 64 68. 71. 64 69. 58 67. 51 67. 51 67. 41 69. 49 69. 59 70. 94 70. 92 68. 77 70. 26 70. 43 70. 26	$\begin{array}{c} 1.33\\ 1.23\\ 1.43\\ 1.43\\ 1.43\\ 1.37\\ 1.25\\ 1.42\\ 1.43\\ 1.32\\ 1.25\\ 1.42\\ 1.43\\ 1.32\\ 1.25\\ 1.26\\ 1.30\\ 1.26\\ 1.18\\ 1.30\\ 1.26\\ 1.18\\ 1.26\\ 1.18\\ 1.26\\ 1.18\\ 1.26\\ 1.18\\ 1.26\\ 1.18\\ 1.26\\ 1.18\\ 1.26\\ 1.18\\ 1.26\\ 1.18\\ 1.26\\ 1.18\\ 1.26\\ 1.28\\ 1.28\\ 1.24\\ 1.30\\ 1.24\\ 1.30\\ 1.24\\ 1.30\\ 1.24\\ 1.30\\ 1.24\\ 1.30\\ 1.24\\ 1.30\\ 1.24\\ 1.30\\ 1.24\\ 1.30\\ 1.24\\ 1.30\\ 1.22\\ 1.28\\ 1.26\\ 1.30\\ 1.22\\ 1.28\\ 1.24\\ 1.30\\ 1.22\\ 1.28\\ 1.24\\ 1.30\\ 1.22\\ 1.28\\ 1.24\\ 1.30\\ 1.22\\ 1.28\\ 1.24\\ 1.30\\ 1.22\\ 1.28\\ 1.24\\ 1.30\\ 1.22\\ 1.28\\ 1.24\\ 1.30\\ 1.22\\ 1.28\\ 1.24\\ 1.30\\ 1.22\\ 1.28\\ 1.24\\ 1.30\\ 1.22\\ 1.28\\ 1.24\\ 1.30\\ 1.22\\ 1.28\\ 1.24\\ 1.30\\ 1.22\\ 1.28\\ 1.24\\ 1.30\\$	$\begin{array}{c} 12,86\\ 14,42\\ 15,47\\ 14,92\\ 15,50\\ 15,57\\ 12,71\\ 14,43\\ 15,59\\ 16,57\\ 12,71\\ 14,43\\ 15,45\\ 16,16\\ 16$	13, 170 11, 930 12, 930 12, 450 12, 510 12, 510 12, 330 12, 410 12, 330 12, 570 12, 330 12, 410 12, 330 12, 300 12, 300 12, 300 12, 300 12, 300 12, 300 12, 300 12, 300 12, 570 12, 300 12, 400 12, 300 12, 300 12, 570 12, 300 12, 570 12, 300 12, 570 12, 300 12, 570 12, 300 12, 570 12, 300 12, 570 12, 400 12, 300 12, 570 12,	Ohio	

THE COAL FIELDS OF THE UNITED STATES.

Analyses of Ohio coals—Continued.

Lower Freeport coal (No. 6a).

				Lower L	·	t coar ((10. 0 <i>a</i>)	•						
				Proxima	te.			U	ltimate.			British	Referen	ce.
County.	Township.	labora- tory number.	Mois- ture.	Volatile matter.	Fixed car- bon.	Ash.	Sul- phur.	Hy- dro- gen.	Car- bon.	Nitro- gen.	Oxy- gen,	thermal units.	Organiza- tion.	Bull. No.
Do Do Do Do Do Do Do Do Do Do Do	Springfielddo do do do do do do Steubenville do	15392 15393 15440 15441 15443	3.4 3.7 3.5 3.3 3.6 3.5 4.1 3.5 3.6 3.5 3.8 3.8	37.6 37.4 38.3 38.9 37.6 38.6 38.6 38.0 37.9 37.0 35.9 35.4	$\begin{array}{c} 52.\ 0\\ 51.\ 2\\ 50.\ 8\\ 50.\ 3\\ 49.\ 1\\ 49.\ 6\\ 48.\ 9\\ 52.\ 4\\ 50.\ 6\\ 50.\ 7\\ 53.\ 4\\ 53.\ 4\end{array}$	$\begin{array}{c} 7.0\\ 7.7\\ 7.4\\ 7.5\\ 9.7\\ 8.3\\ 8.4\\ 6.2\\ 8.0\\ 8.74\\ 6.85\\ 7.4 \end{array}$	$\begin{array}{c} 2.\ 40\\ 3.\ 07\\ 2.\ 99\\ 3.\ 23\\ 3.\ 08\\ 2.\ 40\\ 2.\ 95\\ 2.\ 20\\ 3.\ 14\\ 3.\ 70\\ 1.\ 90\\ 1.\ 91 \end{array}$			· · · · · · · · · · · · · · · · · · ·	9.68 10.36	13,220 13,250 13,250 12,880 13,220 13,020 13,530 13,260 13,260 13,350 13,220	U.S.G.S. do do do do do do do do do do do	531 531 531 531 531 531 531 531 531 531
				Upper	Freepo	t coal ((No. 7).							• • •
Lawrence Do Do Do Do Do Gallia Muskingum Do Coshocton Guernsey Do DO D	Aid do. Symmes do. do. Walnut. Harrison Brush Creek. Wayne. Clark Center do. Valley. do. Richland. do. Center do. Noble.	$\begin{array}{c} 147\\ 144\\ 145\\ 146\\ 140\\ 141\\ 143\\ 142\\ 148\\ 149\\ 150\\ 151\\ 2090\\ 2091\\ 20245\\ 20246\\ 20265\\ 20246\\ 20265\\ 17213\\ 17214\\ \end{array}$	$\begin{array}{c} 7.2\\ 8.4\\ 8.4\\ 7.1\\ 8.8\\ 7.6\\ 9\\ 4.7\\ 5.1\\ 4.7\\ 6.3\\ 5.6\\ 9\\ 6.2\\ 4.7\\ 6.1\\ 0\\ 6.1\\ 0\\ 4.9\\ 5.1\\ \end{array}$	$\begin{array}{c} 32,2\\ 32,9\\ 31,8\\ 33,7\\ 31,5\\ 32,9\\ 42,9\\ 43,5\\ 35,9\\ 43,5\\ 35,9\\ 35,8\\ 36,9\\ 35,8\\ 36,9\\ 35,8\\ 36,9\\ 35,8\\ 36,9\\ 35,7\\ 35,7\\ 35,7\\ 35,7\\ 35,7\\ 35,7\\ 35,7\\ 35,7\\ 37,8\\ 37,2\end{array}$	$\begin{array}{r} 49.9\\ 47.1\\ 51.6\\ 49.0\\ 50.3\\ 50.8\\ 50.0\\ 47.1\\ 45.0\\ 44.8\\ 52.5\\ 50.6\\ 45.2\\ 50.6\\ 50.7\\ 53.3\\ 52.3\\ 50.8\\ 52.1\\ 51.8\\ 50.4\\ 48.9\\ 49.6\end{array}$	$\begin{array}{c} 10.\ 67\\ 12.\ 18\\ 8.\ 23\\ 11.\ 28\\ 8.\ 91\\ 8.\ 71\\ 10.\ 09\\ 7.\ 78\\ 7.\ 56\\ 12.\ 60\\ 3.\ 19\\ 7.\ 56\\ 12.\ 60\\ 3.\ 19\\ 7.\ 5.\\ 8.\ 0\\ 7.\ 8\\ 8.\ 1\\ 8.\ 1\end{array}$	$\begin{array}{c} 2 \ 33 \\ 2 \ 66 \\ 1 \ 29 \\ 93 \\ 1 \ 31 \\ . \ 76 \\ 1 \ 81 \\ 4 \ 36 \\ 5 \ 00 \\ 3 \ 84 \\ 2 \ 01 \\ 3 \ 52 \\ . \ 62 \\ . \ 84 \\ . \ 86 \\ 2 \ 16 \\ 1 \ 62 \\ 2 \ 16 \\ 1 \ 61 \\ 2 \ 95 \\ 2 \ 99 \end{array}$	· · · · · · · · · · · · · · · · · · ·			15. 69 15. 79 17. 02 16. 21 16. 08 17. 08 16. 72 15. 85- 13. 42 12. 30 12. 39 15. 16	$\begin{array}{c} 11,800\\ 11,350\\ 11,350\\ 11,530\\ 12,090\\ 11,530\\ 11,500\\ 11,500\\ 11,500\\ 12,630\\ 13,190\\ 12,500\\ 13,190\\ 12,500\\ 12,780\\ 12,780\\ 12,780\\ 12,780\\ 12,730\\ 12,600\\ 12,730\\ 12,600\\ 12,730\\ 12,730\\ 12,700\\ 12,730\\ 12,700\\$	Ohio	$\begin{array}{c} 9\\ 9\\ 9\\ 9\\ 9\\ 9\\ 9\\ 9\\ 9\\ 9\\ 9\\ 9\\ 9\\ $
				Pitts	burgh	coal (N	0. 8).			<u></u>			·	
Do.	Harrison do do Berne do Homer Millwood Washington Somerset do do Mead Pultney do	$\begin{array}{c} 28\\ 26\\ 28\\ 20\\ 23\\ 24\\ 24\\ 22\\ 20178\\ 9\\ 11\\ 20187\\ 20188\\ 20030\\ 8\\ 2005\\ 3986\\ 3988\\ 3988\\ 3988\\ 3988\\ 3988\\ 4\\ 4\\ 7\\ 7\\ 10\\ 6\\ 5\\ 1\\ 2\\ 2\\ 6\\ 3986\\ 3986\\ 12\\ 12\\ 12\\ 15\\ 1944\\ 15a\\ 15563\\ 15563\\ 15563\\ 15563\\ 12\\ 1944\\ 15a\\ 10\\ 1910\\ 14\\ 1910\\ 15486\\ 15\\ 19\\ 14\\ 1910\\ 15\\ 15\\ 15\\ 15\\ 15\\ 15\\ 15\\ 15\\ 15\\ 15$	$\begin{array}{c} 5,0,8,6,5,9,4,8,1,1,7,7,9,0,1,1,1,1,1,1,1,1,1,1,1,1,1,1,1,1,1,1$	$\begin{array}{c} 36.\ 7\\ 36.\ 1\\ 34.\ 4\\ 37.\ 1\\ 38.\ 2\\ 40.\ 5\\ 41.\ 1\\ 37.\ 1\\ 42.\ 7\\ 42.\ 7\\ 42.\ 7\\ 42.\ 7\\ 41.\ 0\\ 37.\ 1\\ 42.\ 7\\ 37.\ 1\\ 42.\ 7\\ 37.\ 1\\ 42.\ 7\\ 37.\ 1\\ 42.\ 7\\ 37.\ 1\\ 42.\ 7\\ 37.\ 1\\ 38.\ 8\\ 39.\ 2\\ 36.\ 8\\ 37.\ 2\\ 36.\ 8\\ 37.\ 2\\ 36.\ 8\\ 37.\ 4\\ 38.\ 6\\ 37.\ 9\\ 38.\ 8\\ 37.\ 4\\ 38.\ 8\\ 37.\ 4\\ 38.\ 5\\ 35.\ 9\\$	$\begin{array}{c} 47.\ 4\\ 47.\ 9\\ 48.\ 9\\ 48.\ 8\\ 1\\ 45.\ 9\\ 48.\ 8\\ 1\\ 45.\ 9\\ 48.\ 9\\ 48.\ 9\\ 48.\ 9\\ 48.\ 9\\ 48.\ 9\\ 48.\ 9\\ 48.\ 9\\ 48.\ 9\\ 48.\ 9\\ 48.\ 9\\ 48.\ 9\\ 48.\ 9\\ 48.\ 9\\ 48.\ 9\\ 48.\ 9\\ 48.\ 9\\ 48.\ 9\\ 48.\ 9\\ 48.\ 9\\ 50.\ 1\\ 50.\ 0\\ 52.\ 7\\ 50.\ 8\\ 7\\ 50.\ 8\\ 7\\ 50.\ 0\\ 51.\ 0\\ 52.\ 7\\ 50.\ 0\\ 51.\ 0\\ 52.\ 7\\ 50.\ 0\\ 51.\ 0\\ 52.\ 7\\ 51.\ 0\\ 52.\ 2\\ 51.\ 0\\ 52.\ 2\\ 51.\ 0\\ 51.\ 0\\ 51.\ 0\\ 52.\ 2\\ 51.\ 0\\ 0\\ 51.\ 0\\ 0\\ 51.\ 0\\ 51.\ 0\\ 51.\ 0\\ 51.\ 0\\ 51.\ 0\\ 51.\ $	$\begin{array}{c} 10.\ 06\\ 9.\ 03\\ 9.\ 76\\ 13.\ 03\\ 8.\ 00\\ 11.\ 49\\ 8.\ 74\\ 9.\ 3\\ 8.\ 74\\ 9.\ 3\\ 8.\ 74\\ 9.\ 3\\ 8.\ 74\\ 9.\ 3\\ 8.\ 61\\ 9.\ 52\\ 7.\ 26\\ 11.\ 01\\ 10.\ 84\\ 10.\ 76\\ 7.\ 86\\ 9.\ 00\\ 10.\ 35\\ 9.\ 21\\ 8.\ 20\\ 8.\ 22\\ 8.\ 22\\ 8.\ 22\\ 8.\ 22\\ 8.\ 22\\ 8.\ 22\\ 8.\ 22\\ 8.\ 22\\ 8.\ 22\\ 8.\ 22\\ 8.\ 22\\ 8.\ 22\\ 8.\ 22\\ 8.\ 22\\ 7.\ 88\\ 7.\ 7\\ 5.\ 31\\ 8.\ 00\\ 6.\ 9\end{array}$	$\begin{array}{c} 4.34\\ 5.21\\ 3.89\\ 4.37\\ 4.19\\ 3.49\\ 4.85\\ 5.095\\ 4.465\\ 4.457\\ 4.31\\ 2.87\\ 4.28\\ 4.67\\ 4.457\\ 4.312\\ 3.76\\ 4.28\\ 4.67\\ 4.28\\ 4.67\\ 4.28\\ 4.67\\ 4.28\\ 4.67\\ 4.28\\ 4.67\\ 4.28\\ 4.67\\ 4.28\\ 4.67\\ 4.28\\ 3.76\\ 1.55\\ 3.83\\ 4.02\\ 1.55\\ 2.83\\ 3.67\\ 3.83\\ 3.67\\ 5.283\\ 3.07\\ 5.283\\ 5$	$\begin{array}{c} 5.16\\ 5.24\\ 5.18\\ 5.11\\ 5.13\\ 5.10\\ 5.37\\ 5.25\\ 4.89\\ \hline \\ 5.37\\ 5.25\\ 4.89\\ \hline \\ 5.37\\ 5.23\\ 5.14\\ 5.17\\ 5.45\\ 5.23\\ 5.14\\ 5.19\\ 5.14\\ 5.19\\ 5.14\\ 5.14\\ 5.14\\ 5.14\\ 5.14\\ 5.14\\ 5.14\\ 5.14\\ 5.14\\ 5.14\\ 5.14\\ 5.14\\ 5.14\\ 5.14\\ 5.14\\ 5.14\\ 5.38\\ \hline \\ 5.36\\ 5.38\\ \hline \\ 5.36\\ 5.36\\ 5.36\\ \hline \\ 5.36\\ 5.36\\ \hline \end{array}$	64. 94 64. 91 62. 30 67. 55 66. 61 65. 92 67. 39 69. 30 69. 76 68. 77 72. 95 72. 95 72. 05 70. 57 71. 49 67. 41 67. 41 68. 17 71. 18 68. 01 72. 43 71. 20 71. 34 72. 43 71. 91	$\begin{array}{c} 1. 10\\ 1. 01\\ 1. 09\\ 1. 14\\ .95\\ .93\\ .99\\ .90\\ 1. 26\\ 1. 09\\ 1. 26\\ 1. 09\\ 1. 10\\\\ 1. 04\\\\ 1. 04\\\\ 1. 04\\\\ 1. 04\\\\ 1. 09\\ 1. 09\\ 1. 09\\ 1. 09\\ 1. 09\\ 1. 09\\ 1. 10\\ 1. 26\\\\ 1. 32\\ 1. 12\\\\ 1. 33\\ 1. 26\\ 1. 20\\\\ 1. 38\\$	$\begin{array}{c} 14.40\\ 14.60\\ 15.49\\ 14.65\\ 14.17\\ 13.72\\ 11.62\\ 13.98\\ 0.68\\ 9.39\\ 9.68\\ 0.78\\ 10.78\\ 10.79\\ 10.43\\ 10.79\\ 10.43\\ 10.79\\ 10.20\\ 11.25\\ 11.64\\ 10.77\\ 10.09\\ 11.29\\ 11.29\\ 11.29\\ 11.29\\ 11.39\\ 11.39\\ 12.77\\ 11.13\\ 11.39\\ 12.77\\ 11.50\\ \end{array}$	$\begin{array}{c} 11,790\\ 11,850\\ 11,750\\ 11,440\\ 11,890\\ 11,950\\ 12,700\\ 12,700\\ 12,700\\ 12,700\\ 12,700\\ 12,700\\ 13,100\\ 13,100\\ 13,100\\ 13,100\\ 13,100\\ 13,100\\ 13,100\\ 13,100\\ 13,100\\ 13,100\\ 12,360\\ 12,430\\ 12,360\\ 12,430\\ 12,360\\ 12,430\\ 12,360\\ 12,430\\ 12,360\\ 12,430\\ 12,360\\ 12,430\\ 12,960\\ 13,300\\ 12,890\\ 13,350\\ 12,960\\ 13,350\\ 12,960\\ 13,150\\ 12,890\\ 13,150\\ 12,890\\ 13,150\\ 12,890\\ 13,150\\ 12,890\\ 13,150\\ 12,890\\ 13,150\\ 12,890\\ 13,150\\ 12,890\\ 13,150\\ 12,890\\ 13,180\\ 12,990\\ 13,180\\ 12,990\\ 13,180\\ 12,990\\ 13,180\\ 12,990\\ 13,180\\ 12,990\\ 13,180\\ 12,990\\ 13,180\\ 12,990\\ 13,180\\ 12,990\\ 13,180\\ 12,990\\ 13,180\\ 12,990\\ 13,180\\ 12,990\\ 13,180\\ 12,990\\ 13,180\\ 12,990\\ 13,180\\ 12,990\\ 13,180\\ 12,990\\ 13,180\\ 12,990\\ 13,180\\ 12,990\\ 13,180\\ 12,990\\ 13,180\\ 12,91\\$	Ohio	$\begin{array}{c} 9\\ 9\\ 9\\ 9\\ 9\\ 9\\ 9\\ 9\\ 9\\ 9\\ 9\\ 9\\ 9\\ $

THE COAL FIELDS OF OHIO.

Analyses of Ohio coals-Continued.

Pittsburgh coal (No. 8)-Continued.

		Mine or		Proxima	ite.			. U	ltimate	•			Referen	ce.
County.	Township.	labora- tory number.	Mois- ture.	Volatile matter.	Fixed car- bon.	Ash.	Sul- phur.	Hy- dro- gen.	Car- bon.	Nitro- gen.	Oxy- gen.	British thermal units.	Organiza- tion.	Bull. No.
Jefferson . Do. Harrison Do. Do. Do. Do.	Smithfield. Wayne Short Creek. Athens Cadiz. Green do.	$15491 \\ 17 \\ 18 \\ 21 \\ 20 \\ 15444 \\ 15445$	5.5 5.0 6.5 6.0 3.8 5.0 4.3	35. 7 35. 9 35. 5 34. 3 36. 7 36. 2 37. 1	54. 2 51. 1 51. 3 53. 7 48. 6 52. 8 49. 1	4. 6 7. 95 6. 74 5. 97 10. 88 6. 0 9. 5	. 84 2. 61 2. 19 1. 35 4. 38 1. 74 3. 82	5. 32 5. 70 5. 44 5. 09	70. 68 70. 49 72. 22 67. 70	1.25 1.22 1.31 1.27	12. 19 13. 66 13. 71 10. (8	13,320 12,870 12,710 12,960 12,360 13,190 12,730	do Ohio do do do U.S.G.S. do	531 9 9 9 9 9 531 531
				Pom	ieroy co	al (No.	8a).		•					•
Gallia Moigs Do Do Do Do Do	Cheshire Sutton Salisbury do Rutland	33 29	8.2 4.8 7.3 7.2 5.5 7.6	$\begin{array}{r} 34.2\\ 36.3\\ 34.6\\ 32.8\\ 38.2\\ 33.4 \end{array}$	46. 1 46. 4 49. 4 50. 7 45. 7 48. 1	11.4612.528.699.2910.5810.93	$\begin{array}{c} 2.18\\ 2.94\\ 2.05\\ 1.32\\ 4.17\\ 1.83 \end{array}$	$5.48 \\ 5.32 \\ 5.53 \\ 5.39 \\ 5.40 \\ 5.20 $	$\begin{array}{c} .\\ 62.95\\ 65.29\\ 66.71\\ 66.47\\ 65.55\\ 65.29 \end{array}$	$1.02 \\ 1.17 \\ 1.06 \\ 1.10 \\ .95 \\ 1.03$	$16.91 \\ 12.76 \\ 15.96 \\ 16.43 \\ 13.35 \\ 15.72$	11, 500 11, 920 12, 110 12, 000 11, 990 11, 720	Ohio do do do do	9 9 9 9 9 9
Meigs Creek coal (No. 9).														
Washington Do. Do. Do. Do. Do. Do. Do. Do. Do. Do.	Adams Aurolius. Elk Enoch. Stock. Marion Brookfield Soneca do. Beaver Meigsville Bristol. Manchester. Washington. Warron do. Goshen. Smith Union do. Flushing. Athens	$\begin{array}{c} 53\\ 52\\ 44\\ 45\\ 52\\ 44\\ 45\\ 42\\ 47\\ 46\\ 20235\\ 20240\\ 20185\\ 50\\ 50\\ 48\\ 49\\ 20237\\ 20176\\ 49\\ 20237\\ 37\\ 40\\ 41\\ 39\\ 38\\ 36a\\ 36a\\ 36a\\ 35\\ 35\\ \end{array}$	$\begin{array}{c} 2,9\\ 3,4\\ 3,1\\ 2,9\\ 2,6\\ 3,1\\ 3,6\\ 4,8\\ 5,6\\ 4,2\\ 5,1\\ 5,1\\ 4,3\\ 5,1\\ 4,5\\ 3,4\\ 3,5\\ 4,2\\ 4,3\\ 3,5\\ 5,3\\ 4,2\\ 4,3\\ 5,5\\ 5,3\\ \end{array}$	$\begin{array}{c} 37.5\\ 37.9\\ 38.4\\ 37.2\\ 38.4\\ 37.4\\ 37.3\\ 39.6\\ 41.5\\ 39.6\\ 41.5\\ 37.8\\$	$\begin{array}{c} 46,7\\ 49,1\\ 46,2\\ 49,7\\ 47,6\\ 7\\ 47,6\\ 45,8\\ 48,1\\ 45,6\\ 44,4\\ 45,6\\ 44,4\\ 45,6\\ 47,1\\ 46,8\\ 47,1\\ 46,8\\ 47,1\\ 46,9\\ 51,1\\ 5\\ 45,6\\ 49,9\\ 51,1\\ 5\\ 49,5\\ 49,5\\ 51,3\\ \end{array}$	$\begin{array}{c} .12, 89\\ 9, 58\\ 12, 33\\ 10, 16\\ 11, 41\\ 12, 85\\ 13, 23\\ 9, 82\\ 10, 32\\ 10, 53\\ 12, 62\\ 11, 74\\ 10, 37\\ 10, 66\\ 17, 8\\ 11, 21\\ 13, 07\\ 14, 94\\ 11, 84\\ 9, 60\\ 01, 68\\ 11, 24\\ 12, 82\\ 10, 29\\ \end{array}$	$\begin{array}{c} 5.55\\ 5.03\\ 6.00\\ 4.27\\ 5.79\\ 5.60\\ 6.21\\ 5.59\\ 4.12\\ 4.87\\ 3.61\\ 4.89\\ 4.30\\ 5.07\\ 4.05\\ 3.65\\ 3.27\\ 4.39\\ 3.65\\ 3.27\\ 3.11\\ 1.94\\ 2.11\\ 2.41\\ 2.20\\ \end{array}$	$\begin{array}{c} 5.05\\ 5.31\\ 5.11\\ 5.22\\ 5.11\\ 5.09\\ 5.12\\ 5.26\\ 5.25\\ 5.22\\ 5.06\\ 5.14\\ 5.10\\ \hline 5.31\\ 4.99\\ 4.86\\ 5.02\\ 4.97\\ 5.09\\ 5.14\\ 4.95\\ 5.21\\ \hline \end{array}$	$\begin{array}{c} 65.88\\ 68.33\\ 66.18\\ 68.53\\ 67.50\\ 65.61\\ 64.44\\ 66.01\\ 68.05\\ 66.87\\ 64.77\\ 67.04\\ 66.19\\ 68.17\\ 67.36\\ 64.77\\ 67.36\\ 69.90\\ 68.32\\ 66.41\\ 66.31\\ 68.67\\ \end{array}$	92 90 86 92 92 92 92 92 88 37 1.17 1.11 1.20 87 87 87 1.20 1.13 1.05 1.05 1.09 1.11 1.11 1.10 9.25 87	$\begin{array}{c} 9.71\\ 10.85\\ 9.52\\ 9.52\\ 10.78\\ 9.97\\ 9.93\\ 10.12\\ 12.35\\ 11.12\\ 10.09\\ 10.48\\ 12.67\\ 12.26\\ 12.11\\ 10.46\\ 11.71\\ 9.96\\ 11.06\\ 11.33\\ 11.86\\ 13.99\\ 12.32\\ 12.38\\ \end{array}$	$\begin{array}{c} 12,250\\ 12,750\\ 12,360\\ 12,690\\ 12,510\\ 12,130\\ 12,300\\ 12,300\\ 12,300\\ 12,300\\ 12,200\\ 12,200\\ 12,200\\ 12,200\\ 12,200\\ 12,200\\ 12,200\\ 12,200\\ 12,300\\ 12,300\\ 11,860\\ 11,970\\ 12,390\\$	Ohio do	$\begin{array}{c} 9\\ 9\\ 9\\ 9\\ 9\\ 9\\ 9\\ 9\\ 9\\ 621\\ 621\\ 621\\ 621\\ 621\\ 621\\ 621\\ 9\\ 9\\ 9\\ 9\\ 9\\ 9\\ 9\\ 9\\ 9\\ 9\\ 9\\ 9\\ 9\\$
		•		<u>.</u>	Unionto	wn coa	1		•					
Monroe Belmont	Conter Wayne	20259 20775	4.9 4.7	35.9 34.2	43.9 45.8	$15.32 \\ 15.34$	3.96 2.85	4.87 4.95	63.59 63.71	1.19 1.33	11.07 11.82	11,540 11,660	U.S.G.S.	621 621
	<u>`</u>	·	·	v	Vaynesi	ourg co	al.				<u> </u>	·	·	<u>.</u>
Belmont Do Do Do	Somersetdo Washington Goshen	20234 20241 20236 20174	$ \begin{array}{c c} 4.4 \\ 4.5 \\ 4.6 \\ 4.3 \\ \end{array} $	$\begin{array}{c} 37.1 \\ 36.6 \\ 36.8 \\ 35.3 \end{array}$	$\begin{array}{c c} 43.1 \\ 44.2 \\ 44.2 \\ 44.2 \\ 44.2 \end{array}$	15.414.7514.416.22	$\begin{array}{c} 2.90\\ 3.02\\ 2.59\\ 3.53\end{array}$	5.10	65.32 64.10	1.16 1.20	10.65 9.97	11,660 11;800 11,830 11,610	U.S.G.S. do do	$^{-}$ 621
				1	Washing	ton co	ıl.						· ·	
Belmont	Washington	20238	4. i	33.7	41.2	21.00	2.86	4.76	59.93	1.09	10.36	10, 820	U.S.G.S.	621

USES OF OHIO COALS. RANGE OF THE COALS.

The coals of Ohio have nothing like the range in composition possessed by the coals of Pennsylvania and West Virginia. In Pennsylvania the varieties extend from anthracite to gas coals like the Pittsburgh, and in West Virginia

from semibituminous coals like the Pocahontas and New River, with their low content of volatile matter and high percentage of fixed carbon, to the Pittsburgh coal, whose qualities are similar to those of the same coal in Pennsylvania. The Ohio coals, on the other hand, are all bituminous.

COKE

In former years several Ohio coals have been coked, but not a pound of coke is now made from them in the State, except possibly as a by-product. At Leetonia, Columbiana County, the Lower Kittanning coal was long coked for local use in iron furnaces, but the ovens there have not been fired for years. The coal bed was thin and therefore expensive to work, and the coke, although good, did not equal the standard Connellsville coke. The Middle Kittanning coal was formerly coked in a small way at Hammondsville, Jefferson County, but according to Orton it is too high in ash and sulphur. Moreover, the coal in that locality does not exceed 30 inches in thickness.

The Freeport coals have both been the basis of a small coking industry. The Lower Freeport coal was used for many years for this purpose at Steubenville and yielded a fair coke, but the industry fell into decay, and Pennsylvania coke has taken the place of the product. Slack coal from the Upper Freeport bed was formerly coked at Salineville, but the product was of poor quality. The same bed was once coked at Happy Hollow in western Athens County, but the coal was dirty and high in sulphur, and the coke could not be used where a first-class product was required.

The Pittsburgh coal has been coked on a large scale in Ohio, but the product is not equal to that made in the vicinity of Connellsville, Pa., or along New River, W. Va. The coal is too high in sulphur, but this difficulty might be overcome by washing. A dozen ovens were once in operation in the valley of Wheeling Creek a few miles west of Bridgeport. Slack coal only seems to have been used, but the market for the product was small. Near Utley, in northern Athens County, coke was made from the Pittsburgh coal. About 125 ovens were built, but probably not more than 50 of them were used at any one time, and the last were abandoned nearly 20 years ago. Lathrop, which is a few miles north of Utley, has 50 ovens, but except possibly for a short period in 1907 or 1908 they have not been in use for many years. Slack coal was used at Utley; the lump being thought too expensive. The coke is reported to have found a ready market in several large western cities, but the coal is too high in sulphur to make first-class coke.

RAW COAL FOR FURNACE USE.

The Sharon coal in the natural state is still used at Jackson for making pig iron. The Wellston coal, according to Orton, was formerly used for the same purpose, but it appears to be too high in sulphur and has not been used in iron making for a long time. The Sharon coal in northern Ohio, and especially that of the Mahoning Valley, was once used on a large scale in the blast furnaces of that locality. It was excellent for the purpose, but the bed was thin and the coal, good as it was, did not compare with Connellsville coke for iron making. The Middle Kittanning coal in the Hocking Valley had about 35 years ago a large market in the natural state for use in local blast furnaces. Iron ore was obtained from the same territory, and for a time the industry flourished, but the ores could not compete with those from Michigan, nor was the coal as fuel equal to coke from Pennsylvania, and the industry was short lived.

DOMESTIC USE.

Every coal in Ohio is used for domestic purposes and choice is largely a question of market conditions. The Sharon and Quakertown coals are most prized for this purpose of all the coals of Ohio, and they rank among the best in this country. The Middle Kittanning coal has a large sale for this use. It is among the strongest of the Ohio coals and hence has relatively little slack. It generates a large amount of heat and carries only a moderate percentage of sulphur, but unless the miners are careful shale or clay may be loaded with coal, which thus increases the ash and possibly forms clinker. The Pittsburgh coal also has a large market for domestic use. It is easily ignited, makes a good heat, and is moderate in ash and sulphur, but its tendency to fuse and cut off the draft is objectionable.

GAS MAKING.

Before the advent of natural gas various Ohio coals were used for gas making. Probably the coal from the Middle Kittanning bed had the most extensive market for this purpose, but this may have been due to its having been worked in a larger way than other Ohio coals. The coal is high in volatile matter, but the residue makes a very poor coke,

which of course operates against the bed. Probably the Pittsburgh coal is the best of its regularity, shows but slight changes from the large deposits of Ohio for making gas. It is high in volatile matter and makes better coke than any other Ohio coal of a similar quantity. When the natural gas supply in Ohio has failed, as it will in the near future, the better grades of Pittsburgh coal will, in all probability, find a large market for gas making.

STEAM RAISING.

Every coal in Ohio that has workable thickness under existing conditions is used for steam production, and whether one coal or another is used depends largely on the price. However, large purchasers are now taking into consideration the quality of the coal, and especially its heating value, sulphur, and ash. The following figures, taken almost wholly from the records of the Ohio Geological Survey, furnish data on these points:

Quality of Ohio coals.

Coal bed.	Ash.	Sul- phur.	B. t. u.
Clarion (17 samples). Lower Kittanning (9 samples). Middle Kittanning (65 sam-	10. 8 7. 9	4. 33 3. 26	11, 950 12, 580
ples) Upper Freeport (17 samples) Pittsburgh (32 samples)	7.4 9.0 9.1	3. 30 2. 54 3. 81	$12,560 \\ 12,870 \\ 12,560$
Pomeroy (6 samples) Meigs Creek (19 samples)	10. 6 11. 6	2. 42 4. 28	12, 500 11, 870 12, 240
		· .	1

However, the composition of Ohio coals varies considerably from place to place and in places from mine to mine. Thus the Clarion coal, which is important in only four counties in the southern part of the State, ranges in heat value (rejecting one sample taken from a weathered surface) from 11,130 to 12,530 B.t.u., in sulphur from 2.81 to 6.14, and in ash from 6.2 to 15.3 per cent. This coal is high in both sulphur and ash, and its heat value is not so high as that of most Ohio coals. Nevertheless, it finds a market for steam generation, and this market will doubtless improve as the better coals are worked out. The Lower Kittanning coal is more regular. Its quality is best in the northeastern part of the State, as the table of analyses shows, but unfortunately its quantity is not large.

The great Middle Kittanning bed, noted for Columbiana County southwestward to Ohio River. Its quality is shown in the following table:

Quality of the Middle Kittanning coal bed from Columbiana County southwestward to Ohio River.

County or field.	Ash.	[.] Sul- phur.	B. t. u.
Columbiana, Stark, Carroll, and Holmes (5 samples) Tuscarawas (16 samples) Coshocton (11 samples) Muskingum and northern Perry (10 samples) Hocking Valley (8 samples) Hocking Valley to Ohio River (8 samples)	6: 8 7. 3 6. 8 8. 4 6. 2 . 8. 2	2. 51 3. 85 3. 82 3. 72 1. 22 3. 21	12, 900 12, 800 12, 550 12, 310 12, 500 12, 430

According to the figures given above, this coal has the highest heat value in the northeastern part of the State and decreases to the southwest all the way to Ohio River, except in the Hocking Valley field, where this value is a little higher than in the adjacent areas on the north and south. The figures for the Hocking Valley field also show the lowest percentage of ash and a sulphur percentage less than half that of the next lowest.

The Middle Kittanning coal has long had an extensive market for steam purposes. It is open burning and therefore does not cut off the draft. However, unless the shale partings and pyrite are carefully sorted out, clinkers form, which reduce the draft and may ruin the grate bars. The coal is tough and strong and forms less slack than most Ohio coals. Its heat value is good, and it is moderate in both ash and sulphur.

The Upper Freeport coal shows a greater range in quality than the Middle Kittanning, as indicated below:

Quality of the Upper Freeport coal.

Counties.	Ash.	Sulphur.	B. t. u.
Guernsey and Noble (5 samples) Muskingum and Coshocton (4	7.8	3. 01	12, 720
samples) Lawrence and Gallia (8 sam-	7.8	3. 80	12, 540
ples	10. 3	1. 62	11, 710

The Upper Freeport coal is more distinctly a steam coal than any other in Ohio. In fact, steam making is its one great use. It does not make a good coke, is too high in sulphur for furnace use, and forms too much slack for domestic purposes. The coal from the Cambridge field is one of the best, viewed from the standpoint of heating value, and the sulphur and ash are not excessive.

As stated on the preceding page the Pittsburgh coal forms three distinct fields, and the average quality of the coal in each field is shown below:

Quality of the Pittsburgh coal.

Field.	Ash.	Sulphur.	B. t. u.
Belmont (24 samples)	8. 8	3.714.184.45	12, 780
Federal Creek (4 samples)	9. 5		12, 060
Swan Creek (4 samples)	10. 5		11, 720

These analyses show that this coal deteriorates toward the southwest. The Pittsburgh coal has a large market for steam making for both locomotives and stationary boilers. It is excellent for this purpose, though its tendency to fuse in burning may reduce the draft.

The Pomeroy coal is high in ash, averaging over 10 per cent, but it is lower in sulphur than the Pittsburgh coal, and has fair heating power. It also is well adapted to the generation of steam.

The Meigs Creek coal, the highest stratigraphically of the important beds in Ohio, ranks well in heating value, but it is high in both sulphur and ash and therefore is not the equal of most other Ohio coals for steam production.

BIBLIOGRAPHY.

Geological Survey of Ohio:

Reports of progress for 1869 (1871) and 1870 (1871). Volume I (1873), II (1874), III (1878), V (1884), VI

(1888), and VII (maps) (1893).

Bulletins 7 (1905), 9 (1908), 17 (1912), and 20 (1916). Geological map of Ohio (1909).

Ohio Mining Journal, 1883 to 1898.

Ohio State University Bulletin, volume 18, No. 32 (1914). United States Geological Survey:

Twenty-second Annual Report (1901).

Bulletins 65 (1881), 290 (1906) and 349 (1908).

Folios 69 (1900) and 184 (1912).

Mineral Resources of United States (1882-1915).

United States Bureau of Mines: Bulletins 22 (1913), 85 (1914), and 119 (1916).

ORIGINAL COAL CONTENT OF THE FIELDS.

By FRANK R. CLARK.

INTRODUCTION.

The coal tonnage of any field is hard to ascertain and may be very differently estimated, even by geologists or engineers using the same set of facts. The estimate herein made is based not on original field work by the author but on a careful study of the facts contained in the reports of the Ohio Geological Survey. The writer's estimate, 87,638,000,000 short tons, is so much higher than any heretofore published that it seems to require an explanation and a careful statement as to its basis and of the manner of its computation.

Three factors have contributed more or less to make the writer's estimate larger than that of others who have essayed to make an inventory of the available coal of Ohio. These factors are (1) the inclusion in the present estimate of the tonnage of coal contained in beds below drainage level, (2) the fixing of a minimum thickness considerably below that which is now considered to be the limit of workability, and (3) the estimation of the original tonnage before mining began rather than that which is still available in the ground. The estimates made by the United States Geological Survey are based on the principle that they should include all coal beds that ever will be mined, regardless of present mining conditions; consequently beds below drainage level, unless they lie at a depth of 5,000 or 6,000 feet, should be considered just as much as those exposed in outcrop, and thin beds should be included as well as thick beds, for sooner or later all will be required to help satisfy the world's demand for fuel. The fixing of a minimum thickness below that which is to-day considered the limit of workability is of course open to question. but the minimum limit fixed, 14 inches, was adopted for all high-rank coal after consideration of thin coal beds mined at present both in this country and abroad. Possibly beds even thinner than 14 inches may be worked when all the thick beds have been exhausted.

The estimate here given was made in 1912 in connection with a computation of the coal resources of the United States and was first published in the "Coal resources of the world" as a part of the proceedings of the Twelfth International Geological Congress at Ottawa, Canada, in 1913. The figures given in that report, 93,967,916,000 short tons, have been somewhat modified on account of new information regarding the absence of coal where it was for merly supposed to be present ¹ and by giving tonnage figures in round numbers to the nearest million.

DATA ON WHICH ESTIMATES ARE BASED.

The data used in making the estimate were taken from the Geological Survey of Ohio reports for 1869 and 1870 (two volumes), for 1873 to 1893 (vols. 1 to 7, inclusive), and from Coal Bulletin 9, 1908, Oil and Gas Bulletin 1, 1903, and Bulletin 20 (4th series), 1916. In addition to the data in these reports some information regarding the counties adjoining Ohio on the east was obtained from the reports published by the Geological Survey of Pennsylvania and by that of West Virginia.

Although the Ohio reports are voluminous, much of the material contained in them, especially in the earlier ones, is indefinite, because it does not indicate the exact locations of all the measured coal sections and because the maps do not show the outcrops of all the coal beds. At the time these estimates were made (1912) the only maps available were those (Nos. 1 to 10, inclusive) accompanying volume 7 (Reports for 1873-1893) and two others in Bulletin 9. These maps show the position of the base of the coal measures and the outcrops of the Middle Kittanning, Upper Freeport, Pittsburgh, Pomeroy, and Meigs Creek coal beds. They represent the probable area of the coal beds above drainage level, but they do not show how far below drainage any of the beds may extend.

All data obtained from the various sources named regarding the thickness of the coal beds (every recorded section being used), the regular or irregular habit of any particular bed, and the probable area underlain by each bed were properly tabulated under beds, townships, and counties.

METHODS OF COMPUTATION.

The nature of the data makes it necessary to divide the work of computation into two parts— (1) estimates of beds whose outcrops have been

¹ This zone of barren territory or "fault" in the Hocking Valley coal field is shown in Pl. III of this report.

mapped and (2) estimates of beds whose outcrops have not been mapped and whose areas had to be estimated from the facts recorded in the text. As the Lower Kittanning lies only a short distance below the Middle Kittanning, and the Lower Freeport only a short distance below the Upper Freeport, the outcrops of each group were assumed to be essentially parallel.

All the detailed sections of a particular coal bed were first averaged by townships. Then all these township averages and the sections in adjoining township of other counties were again averaged to obtain the average thickness for the county. The probable area underlain by the coal bed was carefully measured with a planimeter from the maps showing the coal outcrops. The part of the total area lying above drainage level was taken directly from the coal maps, and the part lying below drainage level was estimated on the assumption (in the absence of definite measurements) that a coal bed which is persistent along its outcrop and reasonably constant in thickness will have approximately the same average thickness below drainage level that it has above that level. In the absence of positive evidence that coal is not present it was also assumed that a bed may extend below drainage level toward the center of the main coal basin at right angles to the strike of the beds for a distance equal to that through which it is known to extend above drainage level. Such an assumption, though altogether arbitrary, is at least reasonable and conservative. Concerning it as well as the other assumptions differences of opinion may exist, because they can not be based on hard and fast rules. Obviously, however, there is no good reason for assuming that coal beds lying in relatively undisturbed areas are absent below drainage level simply because their presence has not been proved by mining or drilling. The making of an estimate where the bed lies above drainage level is also attended with difficulties, for here one must also assume that the coal is present or absent, and if the former that it continues at about the average thickness in areas concerning which little or no information is available. The determination of the average thickness of a coal bed as well as its areal extent was greatly facilitated at many points by records of deep borings published in the State reports. The coal beds which contribute more or less to the total coal of Ohio but which are not

shown in outcrop on any of the maps published before 1912 are the Sharon, Wellston (Quakertown), Lower Mercer, Upper Mercer, Tionesta, Brookville, Clarion, Wilgus, Brush Creek (coals 7a and 7b?), Jeffers, coal No. 10 (wanting in Pennsylvania), Waynesburg (coal No. 11), and Brownsville (coal No. 12). The determination of the probable areas underlain by each of these coal beds was very difficult and unsatisfactory. The areas were obtained with the aid of maps showing the outcrop of the base of the coal measures, the outcrops of the more important coal beds, the location of coal sections, the records of deep borings, and references in the text of the State reports.

The average thickness of each of the coal beds mentioned above in any unit of area (such as the county, township, or less) was obtained by averaging all the sections of coal affecting any one unit area in the same manner as that described for the more important beds.

With the area and thickness of the coal bed determined the next step was to determine the weight. Coal varies somewhat in weight, but the average of most bituminous coals with an ash content of not more than 8 per cent has a

specific gravity of about 1.3. This means that an acre-foot of coal will weigh about 1,800 short tons and that a square-mile-foot will weigh about 1,152,000 short tons. These figures multiplied by the average thickness of the bed expressed in feet gives the tonnage of the coal bed under an acre or a square mile of ground.

THE ESTIMATES.

The following table gives the tonnage by beds and counties. The first column gives the name of the coal bed; the second, the calculated average thickness in feet and inches; the third, the area in square miles considered to contain the coal bed with the average thickness shown in column 2; the fourth, the tons per square mile corresponding to each thickness given in column 2; the fifth, the product in round numbers to the nearest million of the figures in columns 3 and 4; and the sixth, the sum of all figures in column 5. This table contains the tonnage of 20 coal beds which contribute more or less to the fuel supply of the State, and one or more of the beds is considered to be present in 31 counties in eastern Ohio.

2, 690, 000, 000

2, 175, 000, 000

842,000,000

Estimated coal tonnage by beds and counties.

Athens County.

· · · · · · · · · · · · · · · · · · ·					
Name of coal bed.	Average thickness.	Area (sq. mi.).	Tons per square mile.	Tonnage by beds (in round num- bers).	Tonnage for all beds (in round numbers).
Pomeroy. Pittsburgh. Upper Freeport. Lower Freeport. Middle Kittanning. Lower Kittanning.	$\begin{array}{c ccc} 4 & 2 \\ 4 & 0 \\ 2 & 10 \\ 5 & 5 \end{array}$	25 115 330 130 430 420	$\begin{array}{c} 2,784,000\\ 4,800,000\\ 4,608,000\\ 3,264,000\\ 6,240,000\\ 2,304,000\end{array}$		6, 218, 000, 000
	Belmont (County.			
Waynesburg and Brownsville. Coal No. 10 Meigs Creek	3 4	60 130 385 475	1,920,000 3,840,000 4,320,000 5,664,000	115,000,000499,000,0001,663,000,0002,690,000,000	7, 984, 000, 000

43

11

83

475

515

5,664,000

3,744,000

224,000

90

Pittsburgh...

Upper Freeport...

Lower Freeport.....

THE COAL FIELDS OF OHIO.

Estimated coal tonnage by beds and counties-Continued.

Carroll County.

	Carro		bunty.			
Name of coal bed.	Avera thickno		Area (sq. mi.).	Tons per square mile.	Tonnage by beds (in round num- bers).	Tonnage for all beds (in round numbers).
Brush Creek ("Harlem" coal No. 7b) Upper Freeport Lower Freeport Middle Kittanning. Lower Kittanning. Brookville.	1 3	in. 58 1 0 9 5	15 260 250 370 370 110	$\begin{array}{c} 1,632,000\\ 4,224,000\\ 3,552,000\\ 4,608,000\\ 3,168,000\\ 2,784,000 \end{array}$	24,000,000 1,098,000,000 888,000,000 1,705,000,000 1,172,000,000 306,000,000	5, 193, 000, 000
· · · · · · · · · · · · · · · · · · ·	Columb	iana	County.		·	
Brush Creek. Upper Freeport. Lower Freeport. Middle Kittanning. Lower Kittanning. Clarion. Lower Mercer. Sharon.	2 4 2 2 2 3 2 2 2	$ \begin{array}{c} 11 \\ 4 \\ 3 \\ 6 \\ 3 \\ 4 \\ 0 \end{array} $	$\begin{array}{c} 200\\ 245\\ 175\\ 430\\ 500\\ 120\\ 175\\ 30\\ \end{array}$	$\begin{array}{c} 3,360,000\\ 4,992,000\\ 2,592,000\\ 2,880,000\\ 2,592,000\\ 3,744,000\\ 2,688,000\\ 2,304,000 \end{array}$	$\begin{array}{c} 672,000,000\\ 1,223,000,000\\ 454,000,000\\ 1,238,000,000\\ 1,296,000,000\\ 449,000,000\\ 470,000,000\\ 69,000,000\\ \end{array}$	}5, 871, 000, 000
	Coshoc	ton (County.			······
Upper Freeport. Middle Kittanning Lower Kittanning Brookville. Upper Mercer. Lower Mercer. Sharon.	$\begin{cases} 3 \\ 3 \\ 2 \\ 6 \\ 1 \\ 2 \\ 2 \end{cases}$	0 4 2 3 8 10 0 0	$5 \\ 195 \\ 195 \\ 190 \\ 2 \\ 20 \\ 35 \\ 10$	$\begin{array}{c} 3,456,000\\ 3,840,000\\ 3,648,000\\ 2,592,000\\ 7,680,000\\ 2,112,000\\ 2,304,000\\ 2,304,000\\ \end{array}$	$\begin{array}{c} 17,000,000\\749,000,000\\711,000,000\\492,000,000\\15,000,000\\42,000,000\\81,000,000\\23,000,000\end{array}$	}2, 130, 000, 000
	Galli	a Co	unty.		• •	<u>ر</u>
Pomeroy. Pittsburgh Jeffers (local name for Pittsburgh). Upper Freeport. Lower Freeport. Middle Kittanning Lower Kittanning. Clarion.	$2 \\ 3 \\ 3 \\ 4 \\ 2 \\ 3 \\ 2 \\ 2 \\ 2$	55731141	$90 \\ 40 \\ 90 \\ 45 \\ 30 \\ 425 \\ 300 \\ 130$	2,784,000 3,956,000 4,128,000 4,896,000 2,400,000 3,552,000 2,688,000 2,400,000	$\begin{array}{c} 251,000,000\\ 158,000,000\\ 372,000,000\\ 220,000,000\\ 72,000,000\\ 1,600,000,000\\ 806,000,000\\ 312,000,000 \end{array}$) 3, 791, 000, 000]
	Guern	sey (County.	· ·	·	· ·
Pittsburgh Brush Creek. Upper Freeport. Lower Freeport. Middle Kittanning. Lower Kittanning. Brookville. Lower Mercer.	1	8 0 5 10 11 11 9 5. 2	$\begin{array}{c} 20\\ 300\\ 370\\ 40\\ 30\\ 360\\ 360\\ 360\\ 35\\ 40\\ \end{array}$	$\begin{array}{c} 4, 224, 000\\ 2, 304, 000\\ 2, 784, 000\\ 6, 720, 000\\ 2, 208, 000\\ 3, 360, 000\\ 3, 168, 000\\ 2, 784, 000\\ 2, 496, 000\\ \end{array}$	$\begin{array}{c} 84,000,000\\ 691,000,000\\ 1,030,000,000\\ 269,000,000\\ 66,000,000\\ 1,210,000,000\\ 1,140,000,000\\ 97,000,000\\ 100,000,000\end{array}$	4, 6 87, 000, 000

Estimated coal tonnage by beds and counties-Continued.

÷.

뿬

Harrison County.

Name of coal bed.	Average thickness.	Area (sq. mi.).	Tons per square mile.	Tonnage by beds (in round num- bers).	Tonnage for all beds (in round numbers).
Coal No. 10. Meigs Creek. Pittsburgh. Brush Creek. Upper Freeport. Lower Freeport. Middle Kittanning. Lower Kittanning.	4 2	$\begin{array}{c} 30\\ 30\\ 110\\ 70\\ 295\\ 265\\ 315\\ 315\end{array}$	$\begin{array}{c} 2, 112, 000\\ 4, 800, 000\\ 5, 664, 000\\ 2, 784, 000\\ 3, 840, 000\\ 3, 456, 000\\ 4, 608, 000\\ 3, 456, 000\\ 3, 456, 000\\ \end{array}$	$\begin{array}{c} 63,000,000\\ 144,000,000\\ 623,000,000\\ 195,000,000\\ 1,133,000,000\\ 916,000,000\\ 1,452,000,000\\ 1,089,000,000\\ \end{array}$	5, 615, 000, 000
,	Hocking (County.			
Úpper Freeport Lower Freeport. Middle Kittanning. Lower Kittanning. Clarion. Brookville. Tionesta. Upper Mercer. Lower Mercer.	$\begin{array}{cccccccccccccccccccccccccccccccccccc$	$10\\10\\40\\45\\5\\10\\50\\20\\45$	$\begin{array}{c} 4,032,000\\ 3,840,000\\ 7,200,000\\ 2,592,000\\ 2,880,000\\ 2,304,000\\ 3,168,000\\ 1,536,000\\ 2,304,000\\ \end{array}$	$\begin{array}{c} 40,000,000\\ 38,000,000\\ 288,000,000\\ 117,000,000\\ 14,000,000\\ 23,000,000\\ 158,000,000\\ 31,000,000\\ 104,000,000\end{array}$) 813, 000, 00
· · · · · · · · · · · · · · · · · · ·	Holmes C	ounty.			<u></u>
Middle Kittanning. Lower Kittanning. Brockville. Tionesta. Upper Mercer. Lower Mercer. Quakertown. Sharon.	$\begin{array}{cccccccccccccccccccccccccccccccccccc$	$30 \\ 30 \\ 20 \\ 5 \\ 40 \\ 80 \\ 55 \\ 50$	$\begin{array}{c} 3, 840, 000\\ 3, 360, 000\\ 2, 304, 000\\ 2, 880, 000\\ 3, 648, 000\\ 3, 456, 000\\ 2, 304, 000\\ 2, 304, 000\\ 2, 304, 000\\ \end{array}$	$\begin{array}{c} 115,000,000\\ 101,000,000\\ 46,000,000\\ 14,000,000\\ 146,000,000\\ 276,000,000\\ 127,000,000\\ 115,000,000\\ \end{array}$	940, 000, 000
	Jackson C	ounty.		•	
Upper Freeport. Middle Kittanning. Lower Kittanning. Clarion Brook ville. Tionesta. Upper Mercer. Quakertown. Sharon.	$\begin{array}{cccccccccccccccccccccccccccccccccccc$	$ \begin{array}{c} 1\\ 40\\ 50\\ 80\\ 5\\ 5\\ 10\\ 120\\ 40\\ \end{array} $	5, 952, 000 2, 304, 000 3, 360, 000 4, 128, 000 2, 304, 000 2, 304, 000 1, 536, C00 3, 072, 033 2, 976, 000	$\begin{array}{c} 6,000,000\\ 92,000,000\\ 168,000,000\\ 330,000,000\\ 12,000,000\\ 12,000,000\\ 15,000,000\\ 369,000,000\\ 119,000,000\\ \end{array}$	}1, 123, 000, 000
	Jefferson (County.	· · · · · · · · · · · · · · · · · · ·		·
Coal No. 10 Pittsburgh Brush Creek Upper Freeport Lower Freeport Middle Kittanning Lower Kittanning Lower Mercer	$ \begin{array}{cccccccccccccccccccccccccccccccccccc$	$\begin{array}{c} 20\\ 110\\ 155\\ 130\\ 380\\ 395\\ 395\\ 50\\ \end{array}$	$\begin{array}{c} 1,728,000\\ 5,664,000\\ 3,648,000\\ 3,936,000\\ 4,608,000\\ 3,072,000\\ 2,880,000\\ 2,976,000\end{array}$	$\begin{array}{r} 35,000,000\\ 623,000,C00\\ 565,000,000\\ 512,000,000\\ 1,751,000,000\\ 1,213,000,000\\ 1,138,000,000\\ 149,000,000\end{array}$	5, 986, 000, 000

THE COAL FIELDS OF OHIO.

Estimated coal tonnage by beds and counties—Continued

Lawrence County.

·	24.10100	000000000			
Name of coal bed.	Average thickness	Area . (sq. mi.).	Tons per square mile.	Tonnage by beds (in round num- bers).	Tonnage for all beds (in round numbers)
Pomeroy. Jeffers (local name for Pittsburgh). Wilgus Upper Freeport. Lower Freeport. Middle Kittanning Lower Kittanning Clarion. Tionesta. Upper Mercer.	$ \begin{array}{cccccccccccccccccccccccccccccccccccc$	40 200 75 135 40 100 200 50 60	$\begin{array}{c} 2,784,000\\ 1,440,000\\ 2,034,000\\ 3,744,000\\ 3,168,000\\ 3,072,000\\ 2,976,000\\ 3,552,000\\ 1,920,000\\ 2,112,000 \end{array}$	$\begin{array}{c} 111,000,000\\ 29,000,000\\ 173,000,000\\ 505,000,000\\ 127,000,000\\ 307,000,000\\ 595,000,000\\ 178,000,000\\ 115,000,000\\ 253,000,000\\ \end{array}$	2, 393, 000, 000
	Licking (County.	•		<u> </u>
Lower Mercer	$\begin{vmatrix} 2 & 4 \\ 2 & 0 \end{vmatrix}$		2, 688, 000 2, 304, 000	13, 000, 000 35, 000, 000	} 48,000,000
	Mahoning	County.	<u></u>	· · · · · · · · · · · · · · · · · · ·	
Middle Kittanning. Lower Kittanning. Clarion. Upper Mercer. Lower Mercer. Sharon.	$\begin{vmatrix} 2 & 4 \\ 3 & 4 \end{vmatrix}$	70 50 175 50	2, 880, 000 2, 688, 000 3, 840, 000 2, 688, 000 2, 976, 000 2, 784, 000	$\begin{array}{c} 202,000,000\\ 188,000,000\\ 192,000,000\\ 470,000,000\\ 149,000,000\\ 278,000,000\end{array}$] 1, 479, 000, 000
	Medina	County.	· · · · · · · · · · · · · · · · · · ·		
Sharon	3 2	. 20	3, 648, 000	73, 000, 000	73; 000, 000
	Meigs C	ounty.			
Pomeroy Pittsburgh Lower Freeport. Middle Kittanning Lower Kittanning. Clarion.	$ \begin{array}{c ccccccccccccccccccccccccccccccccccc$	45 30 . 155 155	2, 784, 000 3, 840, 000 2, 496, 000 4, 320, 000 2, 592, 000 3, 744, 000	$\begin{array}{c} 278,000,000\\ 173,000,000\\ 75,000,000\\ 670,000,000\\ 402,000,000\\ 150,000,000\end{array}$	1, 748, 000, 000
	Monroe	County.			
Meigs Creek. Pittsburgh Upper Freeport.	$ \begin{array}{cccc} 3 & 9 \\ 4 & 0 \\ 3 & 5 \end{array} $	320	4, 320, 000 4, 608, 000 3, 936, 000	670, 000, 000 1, 475, 000, 000 768, 000, 000	2, 913, 000, 000
	Morgan	County.	<u>.</u>	·	•
Meigs Creek. Pittsburgh Upper Freeport. Lower Freeport. Middle Kittanning. Lower Kittanning.	$ \begin{array}{c ccccccccccccccccccccccccccccccccccc$	20 395 320 400	4, 224, 000 4, 992, 000 4, 416, 000 2, 592, 000 6, 240, 000 2, 784, 000	$\begin{array}{c} 359,000,000\\ 100,000,000\\ 1,744,000,000\\ 829,000,000\\ 2,496,000,000\\ 1,141,000,000 \end{array}$	6, 669, 000, 000
			_2, 734, 000		-

Ŧ,

THE COAL FIELDS OF THE UNITED STATES.

Estimated coal tonnage by beds and counties-Continued.

Muskingum County.

• Name of coal bed.	Average thickness.	Area (sq. mi.).	Tons per square mile.	Tonnage by beds (in round num- bers).	Tonnage for all beds (in round numbers).
Pittsburgh. "Norwich" (coal No. 7b). "New Concord" (coal No. 7a). Upper Freeport. Lower Freeport. Middle Kittanning. Lower Kittanning. Brookville. Lower Mercer. Quakertown (Wellston). Sharon	$ \begin{array}{cccccccccccccccccccccccccccccccccccc$	$\begin{array}{c} 10\\ 10\\ 30\\ 300\\ 75\\ 415\\ 15\\ 15\\ 15\\ 5\\ 5\\ 5\\ 5\end{array}$	$\begin{array}{c} 2, 880, 000\\ 2, 496, 000\\ 2, 304, 000\\ 4, 704, 000\\ 2, 400, 000\\ 3, 360, 000\\ 2, 304, 000\\ 2, 304, 000\\ 2, 304, 000\\ 2, 304, 000\\ 2, 304, 000\\ 2, 592, 000\\ \end{array}$	$\begin{array}{c} 29,000,000\\ 25,000,000\\ 69,000,000\\ 1,411,000,000\\ 1,633,000,000\\ 1,633,000,000\\ 1,394,000,000\\ 35,000,000\\ 35,000,000\\ 12,000,000\\ 13,000,000\\ \end{array}$	} }4, 836, 000, 000 } ⋅
	Noble Co	ounty.	·	<u>I</u>	·
Meigs Creek. Pittsburgh Upper Freeport. Middle Kittanning. Lower Kittanning.	$ \begin{array}{rrrrrrrrrrrrrrrrrrrrrrrrrrrrrrrrrrrr$	155 5 405 30 30	4, 992, 000 4, 320, 000 4, 896, 000 2, 592, 000 2, 304, 000	774,000,000 22,000,000 1,983,000,000 78,000,000 69,000,000	2, 926, 000, 000
	Perry Co	ounty.	<u> </u>	· · · ·	
Upper Freeport. Lower Freeport. Middle Kittanning. Lower Kittanning. Clarion. Tionesta. Upper Mercer.	$\begin{array}{cccc} 4 & 10 \\ 3 & 11 \\ 6 & 1 \\ 2 & 9 \\ 1 & 5 \\ 2 & 0 \\ 1 & 7 \end{array}$	$ \begin{array}{r} 60\\ 60\\ 120\\ 145\\ 80\\ 30\\ 20\\ \end{array} $	$\begin{array}{c} 5,568,000\\ 4,512,000\\ 7,008,000\\ 3,168,000\\ 1,632,000\\ 2,304,000\\ 1,824,000\end{array}$	$\begin{array}{c} 334,000,000\\ 271,000,000\\ 841,000,000\\ 459,000,000\\ 131,000,000\\ 69,000,000\\ 36,000,000\end{array}$	2, 141, 000, 000
	Portage C	county.		· · · · ·	-
Brookville. Lower Mercer Sharon		10 10 30	5, 184, 000 2, 304, 000 2, 496, 000	52, 000, 000 23, 000, 000 75, 000, 000	} 150, 000, 000
	Scioto Co	ounty.	· · · · · · · · · · · · · · · · · · ·	<u> </u>	· .
Clarion Tionesta Upper Mercer	1 9	10 20 15	4, 128, 000 2, 016, 000 2, 016, 000	41, 000, 000 60, 000, 000 30, 000, 000	} 131, 000, 000
	Stark Co	unty.			
Upper Freeport. Middle Kittanning. Lower Kittanning. Brookville. Lower Mercer. Quakertown. Sharon.	$ \begin{array}{cccccccccccccccccccccccccccccccccccc$	$5 \\ 100 \\ 100 \\ 150 \\ 50 \\ 20 \\ 135$	$\begin{array}{c} \textbf{3, 168, 000} \\ \textbf{3, 744, 000} \\ \textbf{3, 744, 000} \\ \textbf{2, 976, 000} \\ \textbf{2, 996, 000} \\ \textbf{2, 304, 000} \\ \textbf{3, 648, 000} \end{array}$	$\begin{array}{c} 16,000,000\\ 374,000,000\\ 374,000,000\\ 446,000,000\\ 125,000,000\\ 46,000,000\\ 46,000,000\\ 492,000,000\\ \end{array}$	}1, 873, 000, 000
	Summit C	ounty.	· .		
Quakertown	$\begin{array}{ccc} 2 & 6 \\ 3 & 2 \end{array}$	30 125	2,880,000 3,648,000	86, 000, 000 456, 000, 000	} 542, 000, 000

THE COAL FIELDS OF OHIO.

σ	Trumb	ull (County.		• *	
Name of coal bed.	Avera thickne		Area (sq. mi.).	Tons per square mile.	Tonnage by beds (in round num- bers).	Tonnage for all beds (in round numbers).
Sharon	<i>Ft.</i> 2	in. 0	10	2, 304, 000	23, 000, 000	23, 000, 000
	Tuscara	was	County.	·	·	
Upper Freeport Middle Kittanning Lower Kittanning Brookville Tionesta Upper Mercer	$\left\{egin{array}{c}3\\2\\2\end{array} ight\}$	$3 \\ 9 \\ 11 \\ 0 \\ 5 \\ 3 \\ 0$	85 325 325 45 65 25 5	$\begin{array}{c} 2, 592, 000 \\ 4, 320, 000 \\ 3, 360, 000 \\ 3, 456, 000 \\ 2, 784, 000 \\ 2, 592, 000 \\ 3, 456, 000 \end{array}$	$\begin{array}{c} 220,000,000\\ 1,404,000,000\\ 1,092,000,000\\ 156,000,000\\ 181,000,000\\ 65,000,000\\ 17,000,000\\ \end{array}$) 3, 135, 000, 000
	Vint	on C	ounty.	·	<u>.</u>	
Upper Freeport. Lower Freeport. Middle Kittanning. Lower Kittanning. Clarion. Brookville. Tionesta. Upper Mercer. Lower Mercer. Quakertown (Wellston).	3 3 1 3 2 2 2	$0 \\ 4 \\ 6 \\ 11 \\ 3 \\ 4 \\ 6 \\ 11 \\ 11 \\ 9$	20 10 115 115 110 90 15 75 130 85	3, 456, 000 3, 840, 000 4, 032, 000 2, 208, 000 3, 744, 000 2, 880, 000 3, 360, 000 3, 360, 000 3, 168, 000	$\begin{array}{c} 69,000,000\\ 38,000,000\\ 464,000,000\\ 254,000,000\\ 412,000,000\\ 346,000,000\\ 43,000,000\\ 252,000,000\\ 437,000,000\\ 269,000,000\end{array}$	2, 584, 000, 000
	Washin	gton	County.			•
Meigs Creek. Pittsburgh. Upper Freeport. Middle Kittanning.		0 5 2 2	100 120 120 440	$\begin{array}{c} 4, 608, 000 \\ 2, 784, 000 \\ 3, 648, 000 \\ 4, 800, 000 \end{array}$	461, 000, 000 334, 000, 000 438, 000, 000 2, 112, 000, 000	}3, 345, 000, 000
	Way	ne C	ounty.		<u> </u>	
Lower Mercer. Sharon	2 4	4 8	30 40		86, 000, 000 215, 000, 000	} 301, 000, 000
Total original tonnage in round numbers of all be Total coal mined in Ohio to end of 1915 Wasted in mining or rendered useless, estimated, Amount remaining and available, in round numb	in rour	nd n	umbers.			Short tons. 87, 638, 000, 000 723, 956, 352 362, 000, 000 86, 552, 000, 000

Estimated coal tonnage by beds and counties-Continued.

to this estimate, is contained in seven coal beds, the outcrops of which are shown on the coal maps described above. These beds, in the order of their tonnage, are as follows: Middle Kittanning, 22,926,000,000 tons; Upper Freeport, 16,732,000,000 tons; Lower Kittanning, 14,674,000,000 tons; Lower Freeport, 6,971,000,000 tons; Pittsburgh, 6,863,000,000 tons; Meigs Creek, 4,071,000,000 tons; and Pomeroy, 710,000,000 tons. The total for these

The principal part of the tonnage, according | per cent of the total tonnage of the State. The first three beds contain 54,332,000,000 tons, or more than 61 per cent of the total coal of the State.

From this showing it is evident that the total tonnage of those coal beds for which there are no outcrop maps is relatively small (only about 17 per cent of the entire estimate), and even if some errors have been made in estimating their areas and average thicknesses such errors will not greatly affect the total tonnage. beds is 72,947,000,000 tons, or more than 83 Furthermore, the Anthony, Bear Run, "Lost

95

73210°-17--5

Seam," Mahoning, Mason, and Vandusen coal beds, which are thin local beds in the southern counties that are not included in the figures, will tend to offset an overestimate of other beds.

Recent detailed work done in southern Ohio by the State Survey¹ materially affects the estimate for that area made in 1912. The recent investigations tend to reduce the total tonnage, although for a few beds the area and thickness were increased.

¹ Ohio Geol. Survey Bull. 20, 1916.

In the earlier reports certain beds were said to be persistent and of good thickness throughout large areas, whereas recent detailed work in the southern counties shows that these beds vary in thickness and are restricted to small areas. Therefore, if the earlier reports contain the same kind of error regarding the coal in other parts of the State, the present estimate may be too large, but any further reduction is unwarranted until further detailed work is completed.

Access to the coal fields 36 Acknowledgments for aid 33 Adams Township, coal in 76 Aid Township, coal in 76 Alexander Township, coal in 77 Allodonia, coal mined near 81, 85 Alloghony formation, sequence of beds in 42-45 Amsterdam, coal mined near 56 Analyses of Ohio coals 82-85 Anderson coal bed, description of 66	· 1
Adams Township, coal in. 74 Aid Township, coal in. 66 Alexander Township, coal in. 76 Alledonia, coal mined near 81,8 Alledpoing formation, sequence of beds in. 42-43 Amsterdam, coal mined near 66 Ansterdam, coal mined near 56 Analyses of Ohio coals. 82-83 Anderson coal bed, description of 67	5 İ
Aid Township, coal in. 66 Alexander Township, coal in. 76 Alledonia, coal mined near. 81,85 Anes Township, coal in. 66 Amsterdam, coal mined near. 56 Analyses of Ohio coals. 82-85 Anderson coal bed, description of. 67	, 1
Alexander Township, coal in. 70 Alledonia, coal mined near. 81,85 Alleghony formation, sequence of beds in. 42-45 Ames Township, coal in. 66 Amsterdam, coal mined near. 56 Analyses of Ohio coals. 82-85 Anderson coal bed, description of. 67)
Alledonia, coal mined near \$1,85 Alleghony formation, sequence of beds in 42-43 Ames Township, coal in 66 Amsterdam, coal mined near 56 Analyses of Ohio coals \$2-85 Anderson coal bed, description of 67	0
Allegheuy formation, sequence of beds in)
Ames Township, coal in	2
Amsterdam, coal mined near. 50 Analyses of Ohio coals. 82-83 Anderson coal bed, description of. 62	3
Amsterdam, coal mined near. 50 Analyses of Ohio coals. 82-83 Anderson coal bed, description of. 62)
Anderson coal bed, description of	3
	5
	2
Anthony coal bed, omission of, from tonnage estimate	3
Arches in the coal-bearing rocks	3 [
Athens County, Middle Kittanning coal in	5
tonnage in)
Upper Freeport coal in) [
Athens Township, Athens County, coal mined in)
Harrison County, coal mined in	5
Auburn Township, coal mined in 50)
Aurelius Township, coal in)

в.		
Barnesville, coal mined at		
Barton, coal at		
Barton coal bed, description of		
Bear Run coal bed, omission of, from tonnage estimate		
Beaver Township, coal mined in		
Bedford Township, Coshocton County, coal in		
Licking County, coal in 41		
Meigs County, coal in		
Tuscarawas County, coal mined in		
Bollaire, coal mined near		
Belmont and Federal Creek fields, Pittsburgh, coal between 68-69		
Belmont coal field, general features of 63		
map of		
Belmont County, Meigs Creek coal in		
Pittsburgh coal in		
tonnage in		
Uniontown coal in		
Washington coal in		
Waynesburg coal in		
Waynesburg "A" coal in		
Bergholz, coal mined at		
Berne Township, coal in		
Bethel Township, coal mined in 80		
Bibliography		
Bladen, coal mined near		
Bloom Township, Morgan County, coal in		
Scioto County, coal mined in		
Bloomfield Township, Jackson County, coal mined in 41, 46		
Blue Rock Township, coal in		
Bolivar, Tuscarawas County, coal mined at		
Bolivar coal, occurrence of		
Bowerston, coal near 58		
Brilliant, coal mined at 56, 66		
Bristol Township, coal in		
Broadwell, coal mined at		
Brookfield Township, coal mined in 76-77		
Brookville coal, tonnage of		
Brookville (No. 4) coal bed, description of		
Brown Township, coal mined in		
Brownsville (No. 12) coal, tonnage of		
Brush Creek coal, tonnage of		
Brush Creek limestone member, of the Conemaugh formation		
near Dexter, plate showing		
Brush Creek Township, coal mined in 51, 52, 59		
Butfalo Creek, coal mined on		

С.	Page.
Cadiz Township, coal mined in	67, 68, 75
Caldwell, coal near	
Cambridge, coal mined near	
Cambridge coal, occurrence of	58
Cambridge coal field, map of	
Canaan Township, coal in	
Canfield, coal mined near.	
Cannel coal, occurrence of 40), 41, 42, 45
Canton, coal mined at	
Carroll County, Barton coal in.	62
Harlem coal in	
Lower Kittanning coal in	
Mahoning coal in	
Middle Kittanning coal in	· · · 50
tonnage in	91
Upper Freeport coal in	57-58
Carrollton, coal near	58
Center Township, Guernsey County, coal in	58
Morgan County, coal in	78
Cheshire Township, coal mined in	72
Clarion coal, analyses of	
Clarion coal, quality of, for raising steam	87
tonnage of	2,93,94,95
Clarion (No. 4a) coal bed, description of	
Clark, Frank R., computation of the original coal content of	
fields by	
Clark Township, coal in	
Clay, deposit of	
Clay Township, Gallia County, coal in	
Muskingum County, coal in	
Tuscarawas County, coal mined in	
Clayton Township, coal mined in	
Clinton Township, coal mined in	
Coal No. 10, tonnage of	
Coal Run, coal mined at	
Coal Township, Jackson County, coal mined in	
Perry County, coal in	
Coke, use of coals for	
Colerain Township, coal in	
Columbiana County, Clarion coal in	
Lower Kittanning coal in	
Mahoning coal in	
Mason coal in	
Middle Kittanning coal in	
tonnage in .	
Upper Freeport coal in	
Composition of Ohio coals	
Condit, D. D., cited	
Conemaugh formation, coal bods in	
rocks of	
Congo, coal mined near	
Content of the fields, basis of estimate of	
computation of	
data for estimate of	
Corning, coal mined near	
quarry near, plate showing	
Coshocton, coal mined near	
Coshocton County, Brookville coal in.	
Lower Kittanning coal in	
Mercer coal in.	
Middle Kittanning coal in	
, tonnage in.	
D.	
Danford, coal mined at	
Decatur Township, coal mined in	
Deerfield, coal mined near	38

v

Page.
Dexter, Brush Creek limestone member of the Conemaugh for-
mation near, plate showing
Dillouvale, coal mined at
Domestic use of coals
Dover Township, coal mined in
Dunkard coal bed, character of 82
Dunkard group, coal beds of
sequence of beds in
Е.
East Liverpool, coal mined at
East Palestine, coal mined at
East Sparta, coal mined near
Elizabeth Township, Lawrence County, coal mined in 42,49
Elk Township, Noble County, coal mined in
Vinton County, coal mined in 40, 41, 44
Enoch Township, coal mined in
Extent of the coal fields
• F.
Fairfield Township, coal mined in
"Fault," Jumbo, location of
Fearing Township, coal in
Federal Creek and Belmont fields, Pittsburgh coal between 68-69
Federal Creek field, Pittsburgh coal in
Finley coal, occurrence of
Flint Ridge, cannel coal, occurrence of
"Flint vein," occurrence of
Flushing Township, coal mined in
Formations that bear coal
Franklin Township, Coshocton County, coal in
Monroe County, coal in
Summit County, coal mined in
Furnaces, blast, use of coals in
G.
Gallia County, Middle Kittanning coal in
Pomerov coal in

Gaina County, Middle Kittanning coai in		55
Pomeroy coal in		72
tonnage m	. 	91
Wilgus coal in		61
Gas making, use of coals for		86-87
German Township, coal in		68
Germantown, coal at		79
Glen Roy, coal in		40
Glencoe, coal mined near		64,74
Glenwood, coal mined at		62
Goshen Township, Belmont County, coal mined in		74,80
Tuscarawas County, coal mined in		50
Green Township, Gallia County, coal in		70
Harrison County, coal in		67,68
Hocking County, coal in		52
Greenfield Township, coal in		55
Groff coal, occurrence of		61
Guernsey County, Anderson coal in		62
Lower Kittanning coal in		48
Meigs Creek coal in		80
Middle Kittanning coal in		51
Pittsburgh coal in		
tonnage in		
Upper Freeport coal in		58-59
Guyan Township, coal in		

H.

	1
Hamden Furnace, coal mined near	57
Hamilton Township, Jackson County, coal mined in	41
Lawrence County, coal mined in	42
Hardy Township, coal in	41
Harlem coal, tonnage of	91
Har'em coal bed, description of	62
Harlem Springs, coal mined at	62
Harrison County, Anderson coal in	62 ·
Harlem coal in	62
Meigs Creek coal in	75
Pittsburgh coal in	67-68
tonnage in	92
Uniontown coal in	80
Harrison Township, Gallia County, coal mined in	70,71
Muskingum County, coal mined in	51, 52
Perry County, coal in	52

	Page.
Harrisville, coal mined near	80
Highland Township, coal in	51
Hocking County, Brookville coal in.	44
Lower Kittanning coal in	49 41
Middle Kittanning coal in	52-55
Quakertown coal in	40
tonnage in	92
Hocking Valley coal field, map of Middle Kittanning coal in	52
Holmes County, Lower Kittanning coal in	52–55 48
Mercer coal in	40
tonnage in	92
Homer Township, coal in	52, 69
Hopewell Township, coal mined in	41
Howenstein, coal mined near	48 43
Hunter, coal mined near	81
Ι.	
Iron making, use of coals for	86
Island Creek, coal mined on	61
J. Jackson, coal mined at	20
Jackson County, Brookville coal in	39 44
Clarion coal in	46
Lower Kittanning coal in	49
Mercer coal in	41
Middle Kittanning coal in production of coal in	55
Qua'ertown coal in	39 39-40
Sharon coal in	
Tionesta coal in	42
tonnage in	92
Upper Freeport coal in Jackson Hill coal bed. See Quakertown coal bed.	60
Jackson Township, Coshocton County, coal in	51
Noble County, coal mined in	77
Jacksonville, coal mined at	59
Jacobsburg, coal near	81
Jeffers coal, tonnage of Jefferson County, Harlem coal in	91,93 62
Lower Freeport coal in.	56
Lower Kittanning coal in	48
Mahoning coal in	61
Middle Kittanning coal in	86
Pittsburgh coal in tonnage in	65-67 92
Jefferson Township, Coshocton County, coal mined in	41
Jackson County, coal in	41
Noble County, coal mined in	76
Tuscarawas County, coal mined in	44 82
Joy, coal mined near	69
Jumbo fault, nature of	52
Justus, coal mined at	43-44 .
К.	
Kimbolton, coal near	48
	.0
L.	
Lafayette Township, coal mined in	51
Lafferty, shaft mine at, plate showing Lake Township, coal mined in	56 43
Lathrop, coal mined at	69
coke made at	70
Lawrence County, Brookville coal in	45
Clarion coal in coals of the Allegheny formation in	45-46 42
Lower Kittanning coal in.	42 49
Mercer coal in	42
Middle Kittanning coal in	55
Pomeroy coal in	72
Tionesta coal in	42 93
Upper Freeport coal in	60
Wilgus coal in	61

	Page.
Lawrence Township, Stark County, coal mined in	
Tuscarawas County, coal mined in	42
Leetonia, coal mined near	45,47
Liberty Township, Jackson County, coal mined in	39
Washington County, coal mined in	69,79
Lick Township, coal in	39,41
Licking County, Mercer coal in	41
tonnage in	
Lisbon, coal mined near	45,55
Little Ice Creek, coal mined on	
Location of the coal fields	
Lodi Township, coal in	
Lord, N. W., acknowledgment to	
Lore City, coal near	
"I ost Seam" coal bed, omission of, from tonnage estimate	atc 95-96
I owellville, coal mined near	38
Lower Freeport coal, analyses of	
coke from	
tonnage of 9	
Lower Freeport (No. 6a) coal bed, description of	55-57
Lower Kittanning coal, analyses of	83
coke from	
quality of, for raising steam	
tonnage of	0,91,92,93,94,95
Lower Kittanning (No. 5) coal bed, description of	
Lower Mercer coal, tonnage of	. 91,92,93,94,95
Lower New Lexington coal, occurrence of	
Ludlow Township, coal mined in	

М.

McArthur, Vinton County, coal mined near 41	,44,55
Macksburg, coal mined at	78
Madison Township, Columbiana County, coal mined in	61
Jackson County, coal mined in	46
Muskingum County, coal mined in	51, 52
Mahoning block coal, occurrence of	38
Mahoning coal bed, description of	61
omission of, from tonnage estimate	95 - 96
Mahoning County, Clarion coal in	45
coals of the Allegheny formation in	42
Mercer coal in	40
tonnage in	93
Mahoning sandstone member, quarry in, near Corning, plate	
showing	60
Malaga Township, coal in	68
Manchester Township, coal mined in	77
Marion Township, Morgan County, coal in	
Noble County, coal mined in	76
Martins Ferry, coal near	82
Mason coal bed, description of	61
omission of, from tonnage estimate	
Mason Township, coal mined in	
Massillon coal field, description of	
Mead Township, coal mined in 64-65	,74-75
Medina County, tonnage in	
Meigs County, Pomeroy coal in	
tonnage in	
Meigs Creek coal, analyses of	
quality of, for raising steam	
tonnage of 90,92,93	,94,95
Meigs Creek (No. 9) coal bed, description of	
Meigs Township, coal in	
Meigsville Township, coal mined in	
Mercer (Nos. 3 and 3a) coal beds, description of	
Middle Kittanning coal, analyses of	83
coke from	
gas from	
quality of, for raising steam	
tonnage of	
use of, for iron making	
Middle Kittanning (No. 6) coal bed, description of	
Middlebranch, coal at	
Midvale, coal mined near	
Millfield, coal mined at	59
Milton Township, coal mined in 39, 44, 46	
Mineral, coal in	
Mineral City, coal mined in	
Minerton, coal mined in	

,	
	Page.
Monorganela formation, sequence of beds in	62
Monroe County, Meigs Creek coal in	80
Pittsburgh coal in	68
tonnage in	93
Uniontown, coal in	81
Washington, coal in	82
Waynesburg, coal in	81
Monroe Furnace, Jackson County, coal mined at	42
Monroe Township, Carroll County, coal in	58
Perry County, coal mined in	
Moonville, coal mined at	55
Morgan County, Anderson coal in	62
Meigs Creek coal in	77–78
tonnage in	93
Mount Pleasant Township, coal in	66
Muskingum County, Anderson coal in	62
Brookville coal in	44
Lower Kittanning coal in	
	48
Meigs Creek coal in	80
Mercer coal in	41
Middle Kittanning coal in	51 - 52
Pittsburgh coal in	68
tonnago in	94
Upper Freeport coal in	59
• P.P.M	
N	
New Berlin, coal mined near	. 43
"New Concord" (No. 7a) coal, tonnago of	94
New Marshfield, coal in	52
New Philadelphia, coal mined near	50
New Straitsville, coal mined near	53
Newberry, J. S., cited	45
Newcastle Township, coal mined in	44
Newland coal, occurrence of	41
Newton Township, coal mined in	
Nimishillen Township, coal mined in	
Ministenen 1 Ownship, coar inneu in	50
Nineveh coal bed, character of	82
Noble County, Anderson coal in	
Meigs Creek coal in	76-77
Pittsburgh coal in	68
tonnage in	. 94
Norris coal, occurrence of	59
North Industry, coal mined near	43
"Norwich" (No. 7b) coal, tonnage of	94
0.	
•	
Ohio, map of In p	
Ohio River, coal mined in	
freight capacity of	
Ohio Township, coal in	70
Orton, Edward, acknowledgment to	35
eited	51, 53
Osnaburg Township, coal mined at	50
. Р.	
Palos, coal mined at	59
Pease Township, coal mined in	
Perry County, Brookville coal in	
Lower Freeport coal in	
Lower Kittanning coal in	
Middle Kittanning coal in	
Mercer coal in	
tonnage in	94
Upper Freeport coal in	59
Perry Township, Lawrence County, coal mined in	
Monroe County, coal mined in	
Muskingum County, coal mined in	
Pike Township, Perry County, coal mined in 48	
Stark County, coal in	
Pittsburgh coal, analyses of	
coke from 65,70	, 86, 87
gas from	
quality of, for raising steam	
strip pit on, plate showing	87.88
COLID PROVING PROVO VALVILANDO COLORISTI COLORISTO COLORISTO COLORISTO COLORISTO COLORISTO COLORISTO COLORISTICO COLORISTO COLORISTICO COLORISTO O COLORISTO COLORISTI COLORISTO COLORISTI COLORISTI COLORISTI COLORISTI COLORISTI COLORISTO COLORISTI COLORISTO COLORISTO COLORISTO COLORISTO COLORISTO COLORISTO COLORISTI COLORISTO COLORISTI COLORISTI COLORISTI COLORISTI COLORISTI COLORISTI COLORISTI COLORISTI COLORISTI COLORISTI COLORISTI COLORISTI COLORISTI COLORISTI	
	66
stripping of, with a steam shovel, plate showing	66 - 66
stripping of, with a steam shovel, plate showing tonnage of	66 66 3, 94, 95
stripping of, with a steam shovel, plate showing	66 66 3, 94, 95 62-71

vII

	Page.
Pomeroy, coal mined at	. 72
Pomeroy coal, analyses of	. 85
quality of, for raising steam	. 87,88
tonnage of	
Pomeroy coal field, map of	
Pomeroy (No. 8a) coal bed, description of	
Portage County, Sharon coal in	
tonnage in	. 94
Pottsville formation, general section of	
Production of the coal fields	. 35
Pultney Township, coal mined in	. 74
Q.	
Quaker City, coal near	. 68
Quakertown coal, analysis of	
tonnage of 9	2,94,95
use of, for iron making	. 86
Quakertown (No. 2) coal bed, description of	. 39-40

R

n.	
Range of the coals	85
Ray, F. A., acknowledgment to	35
Redfield, coal mined at	48
Rendville, coal mined near	53
Rich Hill Township, coal in	51,80
Richland Township, Belmont County, coal mined in	74
Vinton County, coal mined in	41,42
Rivers. See Streams.	
Robbinsville, coal at	49
Rockcamp, coal mined near	60
Roger coal, occurrence of	55
"Rooster" coal, occurrence of	53
Rome Township, coal in	69
Rose Township, coal mined in	50
Rush Run, coal mined at	56
Rutland, coal mined near	72
S.	

St. Clairsville, coal mined near	80
Salem Township, coal mined in	69,79
Salineville, coal mined at	57,61
Upper Freeport coal bed at, plate showing	56
Salisbury Township, coal in	71, 72
Salt Creek Township, coal in	62
Salt Lick Township, coal in	52
Sandy Township, Stark County, coal mined in	50
Tuscarawas County, coal mined in	48
Scioto County, Clarion coal in	46
Mercer coal in	41-42
Tionesta coal in	42
tonnage in	94
Scipio Township, coal in	70
Seneca Township, coal in	80
Sewickley coal bed, equivalent of	. 72
Sharon coal, analyses of	82
tonnage of	94,95
use of, for iron making 38,	
Sharon (No. 1) coal bed, description of	38-39
Sharon Township, coal mined in	77
Shawnee, coal mined near	53
Sheridan, coal mined at	55
Sherrodsville, coal mined at	58
Short Creek Township, coal mined in	67,75
Smith Township, coal in	74
Smithfield Township, coal mined in	66
Somermeier, E. E., acknowledgment to	35
Somerset Township, coal mined in 65,	
Sonora, coal mined at	
Stark County, Brookville coal in	
coals of the Allegheny formation in	42
Lower Kittanning coal in	47
Mercer coal in	40
Middle Kittanning coal in	50
Sharon coal in	
tonnage in	94
Starr Township, coal in	52
Stauffer, C. R., acknowledgment to	35
cited	81-82

Steam raising, use of coals for	87-88
Steubenville, coal mined at	55, 56
Steubenville Shaft coal, occurrence of	56
Stillwater, coal mined near	58
Stock Township, coal mined in	- 76
Stout, Wilbur, acknowledgment to	35
Streams, trenching of coal-bearing rocks by	36
Strip coal, occurrence of	61
Strip pit on Pittsburgh coal, plate showing.	
Stripping of Pittsburgh coal with a steam shovel, plate showing	66
Structure of the coal fields	36
Sugar Creek Township, coal mined in	38
Summerfield, coal mined near	76
Summit County, Sharon coal in	· 38
tonnage in	94
Sunfish Creek, coal mined on	81
Swan Creek field, Pittsburgh coal in	70-71
Swan Township, coal mined in	44,54
Symmes Township, coal in	59,60
T.	
Temperanceville, coal mined at	65
Tionesta coal, tonnage of	. 94, 95
Tionesta (No. 3b) coal bed, description of.	
Topography of the coal fields.	
Toronto coal in	48

Page.

Те Те Toronto, coal in. 48 Trimble Township, coal mined in. 52, 53, 59 Trumbull County, tonnage in . 95 Trenching of coal-bearing rocks by streams 36 Tuscarawas County, Brookville coal in. 44 Lower Kittanning coal in. 47-48 Mercer coal in. 40 Middle Kittanning coal in. 50-51 Tionesta coal in. 42 tonnage in. 95 Upper Freeport coal in. 58 Tuscarawas Township, coal mined in. 38 Tuscarawas Township, coal mined in..... 38

U.

.

	•
Uhrichsville, coal mined near	
Union Township, Belmont County, coal mined in.	64, 74, SO
Morgan County, coal in	
Muskingum County, coal in	51,62
Uniontown coal, analyses of	
Uniontown coal bed, description of	80-81
Upper Freeport coal, analyses of	
coke from	
quality of, for raising steam	
tonnage of	
Upper Freeport (No. 7) coal bed, description of	
plate showing	
Upper Mercer coal, tonnage of	
Upper Township, coal mined in	
Utley, coke made at	

v.

Valley Junction, coal mined near	50
Vandusen coal bed, omission of, from tonnage estimate	95-96
Vernon Township, Scioto County, coal mined in	42
Vinton County, Brookville coal in	44
Clarion coal in	46-47
Lower Kittanning coal in	49
Mercer coal in	41
Middle Kittanning coal in	55
Quakertown coal in	40
Tionesta coal in	42
tonnage in	95
Upper Freeport coal in	60
Vinton Township, coal mined in	46
Virginia Township, coal in	51
W.	

ward Township, coal mined in	52,53
Warren Township, Belmont County, coal in	73
Jefferson County, coal in	67
Warwick Township, coal mined in	

0

. P	age.
Washington coal, analysis of	85
Washington coal bed, character of	82
Washington "A" coal bed, character of	82
Washington County, Meigs Creek coal in	78-79
tonnage in	95
Washington coal in	82
Washington Township, Belmont County, coal mined in	35,75
Hocking County, coal in	41
Jackson County, coal mined in	39,41
Lawrence County, coal mined in	16, 49
Washingtonville, coal mined near	47
Waterford Township, coal in	79
Waterloo coal, occurrence of	60
Waterloo Township, coal mined in 52, 5	53,60
Wayne County, Sharon coal in	38
tonnage in	95
Wayne Township, Belmont County, coal in	75
Muskingum County, coal in	59
Waynesburg coal, analyses of	85
tonnage of	90
Waynesburg coal bed, description of	81
Waynesburg "A" coal bed, character of	82

1

7

敗

Ĵ,

· ·	Page.
Webster block coal, occurrence of	41
Wellston, coal mined near	39, 40, 46
Wellston coal bed. See Quakertown coal bed.	
West Point, coal mined at	57
Whan coal, occurrence of	55
Wheeling Township, coal in	
White-cap, occurrence of	38
Wilgus coal, tonnage of	
Wilgus coal bed, description of	61
Wilkesville Township, coal mined in	46,60
Windsor Township, coal in	
Winter's coal, occurrence of	44
Witch Hazel, coal mined at	67
У.	•
York Township, Athens County, coal mined in	52, 59-60
Belmont county, coal in	65,75
Z.	
Zaleski, Vinton County, coal mined near	41, 44, 55
Zanesville, coal mined at	44, 48, 59
1. A second sec second second sec	

IX