## **CLIMATE VARIATION AND ITS** EFFECTS ON OUR LAND AND WATER



## Part B. Current Research by the Geological Survey



**GEOLOGICAL SURVEY CIRCULAR 776-B** 

## WORKSHOP ON EARTH SCIENTISTS' PERSPECTIVES OF CLIMATE CHANGE

Convened near Denver, Colorado, December 7-9, 1976

### WORKSHOP COMMITTEE & EDITORIAL BOARD

David S. Fullerton, committee, editor, Denver, Colo. Keith A. Howard, convener, editor, Menlo Park, Calif. Richard F. Madole, committee, Denver, Colo. Harold E. Malde, committee, Denver, Colo. Mark F. Meier, editor, Tacoma, Wash. Steven S. Oriel, convener, editor, Denver, Colo. Kenneth L. Pierce, chairman of Workshop, Denver, Colo. George I. Smith, editor, Menlo Park, Calif.

## **GUEST SPEAKERS**

Alan D. Hecht, National Science Foundation, Washington, D.C. Stephen H. Schneider, National Center for Atmospheric Research, Boulder, Colo.

## PARTICIPANTS

David P. Adam, Menlo Park, Calif. Thomas A. Ager, Reston, Va. J. Platt Bradbury, Denver, Colo. Farrel A. Branson, Denver, Colo. Walter Dean, Denver, Colo. Robert W. Fleming, Denver, Colo. Norman O. Frederiksen, Reston, Va. Irving Friedman, Denver, Colo. James V. Gardner, Menlo Park, Calif. Edward J. Gilroy, Reston, Va. Thomas D. Hamilton, Menlo Park, Calif. Darrell G. Herd, Menlo Park, Calif. Thor N. V. Karlstrom, Flagstaff, Ariz. Denis Marchand, Menlo Park, Calif. C. Daniel Miller, Denver, Colo. Robert N. Oldale, Woods Hole, Ma. Richard Z. Poore, Menlo Park, Calif. Gerald M. Richmond, Denver, Colo. John N. Rosholt, Jr., Denver, Colo. Robert W. Rowland, Reston, Va. Meyer Rubin, Reston, Va. Eugene M. Shoemaker, Flagstaff, Ariz. Robert S. Sigafoos, Reston, Va. John D. Sims, Menlo Park, Calif. Joshua I. Tracey, Jr., Reston, Va. Raymond M. Turner, Tucson, Ariz.

Carl M. Wentworth, Jr., Menlo Park, Calif. Issac J. Winograd, Reston, Va. Thomas C. Winter, Denver, Colo. Jack A. Wolfe, Menlo Park, Calif.

## CONSULTANTS

Henry L. Berryhill, Jr., Corpus Christi, Tex.
G. Brent Dalrymple, Menlo Park, Calif.
Maurice J. Grolier, Reston, Va.
Bruce B. Hanshaw, Reston, Va.
David M. Hopkins, Menlo Park, Calif.
Richard J. Janda, Menlo Park, Calif.
Arthur H. Lachenbruch, Menlo Park, Calif.
Clifford A. Kaye, Reston, Va.
Walter B. Langbein, Reston, Va.
Harry F. Lins, Reston, Va.
John O. Maberry, Denver, Colo.
Nicholas C. Matalas, Reston, Va.
John C. Reed, Reston, Va.
Ray E. Wilcox, Denver, Colo.
Paul L. Williams, Denver, Colo.

# Climate Variation and Its Effects on Our Land and Water

Part B. Current Research by the Geological Survey

By George I. Smith, Editor

## **GEOLOGICAL SURVEY CIRCULAR 776-B**

A product of the Workshop on Earth Scientists' Perspectives of Climate Change,

convened near Denver, Colorado, December 7-9, 1976

United States Department of the Interior CECIL D. ANDRUS, Secretary



Geological Survey W. A. Radlinski, *Acting Director* 

## PREFACE

The enormous impact on society of climatic variation is being recognized increasingly by both the public and government. Numerous recent publications as diverse as the public press, governmental documents, scientific journals, and special volumes of learned societies have dealt with the subject. Despite this heightened awareness of human vulnerability to shifts of climate, solutions to the political and scientific problems involved continue to be elusive.

Climate changes constantly. The reasons for climatic variability are not well understood, however, despite the formulation of many attractive and reasonable hypotheses. Perhaps of even greater concern is the growing realization that we do not yet fully understand the numerous subtle ways in which changing climate affects us. These are problems that merit more concentrated scientific attention.

Climate is generally considered primarily of interest to atmospheric scientists. Yet all scientists who have dealt with the earth, and even with other planetary bodies, have had to consider climatic problems. That past changes of climate on Earth have exceeded those measured by meteorologists is well recorded in rocks and surface features studied by earth scientists. The detailed histories of parts of the Earth's crust developed in studies of resource and environmental problems document beyond doubt that many of the differences in rocks and fossils found in local stratigraphic sequences were caused by changes in climate and their geological consequences. The rates at which geologic processes modify the landscape and impact man's use of the land are affected by climatic changes. And water supplies are obviously affected by changing climatic patterns.

In the course of their studies of the Earth and its geologic history, scientists of the Geological Survey have thus also contributed to a better understanding of past climatic changes. They are also fully aware of their obligation to help apply that knowledge of climatic history to the recognition of present and future climatic trends and to their probable future impact on human activities.

For these reasons, a workshop was convened near Denver on December 7-9, 1976, by scientists of the Geological Survey to explore the role of earth science in addressing national needs regarding information on climate. This three-part report is an outgrowth of the discussions by members of the workshop. Part A explores the roles and methods of the earth sciences in climatic research. Part B summarizes the types of climate-oriented work now being carried out by earth scientists of the Geological Survey. Part C proposes a research strategy designed to increase our understanding of the earth-science aspects of climatic variation.

U.E. McKelvery

Director U.S. Geological Survey

## CONTENTS

## Page

Summary	1
Introduction	2
Past traditions and present responsibilities	2
Current research	3
I. Present climate-related processes	
and indices	6
II. Short-term changes in climate	12
III. Long-term changes in climate	21
IV. Areal distributions of past climate	28
V. Dating and correlation methods	30
Selected bibliography	34

## Climate Variation and Its Effects on Our Land and Water

Part B. Current Research by the Geological Survey

By George I. Smith, Editor

## SUMMARY

The U.S. Geological Survey is one of the world's major institutions of earth-science research, with responsibilities for gathering information on the Nation's resources and physical environment. Geology and hydrology, two of the major disciplines in the Survey, are intimately tied to climatic processes. Many of the research investigations undertaken by the Geological Survey, therefore, have been producing information on past and present climates and their effects.

The Survey was established almost a century ago, in large part because of the need for better understanding of the West where the landscape presents a natural laboratory that displays the varied effects of geologic and climatic processes. About half of today's programs in the Survey are concerned with processes that occur at or near the Earth's surface, and information related to climate is either required or generated as a byproduct. Most water-resource investigations collect data having climatic significance, and about 15 percent of the geologic investigations make identifiable contributions. Although primarily concerned with other objectives, approximately 1,500 Survey scientists are presently involved in studies that relate to our present climate, past climates, and climate's effect on land and water resources.

Current research that is generating data of climatic significance in the Geological Survey has great breadth and depth. Processes related to present climate that are under study involve glaciers, runoff, ground water, plant and animal communities, erosion, evaporation, lakes, water chemistry, isotope ratios, permafrost, weathering and soil formation, sedimentation, estuaries and near shore environments, and more. Geological techniques and criteria that provide data on climates of the past include paleoecology, isotope geology and hydrology, tree-ring study, stratigraphy, glaciology, pedology, geochemistry, geomorphology, and study of near-surface thermal profiles. An extensive capability for dating and correlating the climatic events, variations, and environments indicated by these criteria rounds out the Geological Survey's ability to contribute to studies of past climate variations.

This Circular presents a summary of the <u>types</u> of work in progress in the Geological Survey and gives brief <u>examples</u> of the rationale and results of about 50 selected efforts. Many of these efforts are described in detail by one or more of the several hundred technical publications by Survey authors listed at the end of this report. The studies that are related to climate are divided into five categories: I. present climate-related processes and indices that provide baseline data for climatic interpretation; II. geologically short-term changes in climate; III. geologically longer term climate changes, IV. the areal distributions of past climates; and V. dating and correlation methods.

## INTRODUCTION

The U.S. Geological Survey is one of the world's major institutions of research. earth-science with responsibilities for gathering information on the Nation's resources and physical environment. Geology and hydrology, two of the major disciplines in the Survey, are intimately tied to climatic processes, and many of the research investigations undertaken by the Geological Survey, therefore, have been producing information on past and present climates and their effects. These investigations, however, are mostly undertaken for specific mission objectives, and the climatic aspects of the work have previously lacked strong focus and visibility. As a first step in better identifying and coordinating the climatic work within the Survey, a USGS Workshop on "Earth Scientists' Perspectives of Climatic Change" was convened near Denver, Colorado, December 7-9, 1976.

This Circular is a product of that workshop. Because of its diverse subject matter, it is divided into three parts that are bound separately. Part A helps provide a focus and perspective by exploring the role of earth science in climatic research. Part B (this report) summarizes the types of climate-oriented research now being carried out by the Geological Survey. Part C recommends the establishment of a specific program of climatic research which would serve to expand the Survey's present efforts and also provide maximum coordination of the climate-related work undertaken for other reasons.

## PAST TRADITIONS AND PRESENT RESPONSIBILITIES

The Geological Survey was established almost a century ago, in large part because of the need for better understanding of the West where the landscape presents a natural laboratory that displays the varied effects of geologic and climatic processes. Among the eminent members of the new agency was a nucleus of earth scientists dedicated to documenting and understanding the effects on the landscape of the present climate and the evidence of past changes. Examples of this early work illustrate the beginnings of a tradition in the Survey to understand climatic effects.

John Wesley Powell and N. S. Shaler published reports that could have largely prevented the dust bowls of the 1930's had they been heeded. Powell understood and forcefully advocated as early as 1878 that water was of overriding importance in the development and management of the western lands, and that any "improvements" in rainfall are likely to be parts of cycles and thus temporary. Unfortunately, climatic change that was favorable to farming happened to follow plowing of the high plains, and his arguments were ignored as the wishful conviction spread that "rain follows the plow." Less than 15 years later, Shaler demonstrated that the formation of soil, so necessary to agriculture, requires geologic intervals of time. He advocated that inasmuch as its destruction occurs rapidly after tillage, both man and his government have a duty to succeeding generations to protect and conserve the soil-an obligation that was largely avoided until the early part of the present century.

• G. K. Gilbert recognized the value of monitoring subtle landscape changes by use of photographs in the 1880's and he set up camera stations that could be (and have been) reoccupied by later generations for that purpose.

• I. C. Russell and G. K. Gilbert published reports between 1885 and 1890 that described the Pleistocene histories of Lakes Lahontan, Mono, and Bonneville in the Great Basin and provided some of the first field evidence of the relation between lake expansion and the times of glaciation in adjacent mountains. • T. C. Chamberlin and Frank Leverett were part of the group that first mapped and described the stratigraphy of the glacial succession in the midcontinental U.S. Before 1900 they had named and defined the Wisconsin, Illinoian, and Kansas Glaciations and the Sangamon, Yarmouth, and Aftonian Interglaciations.

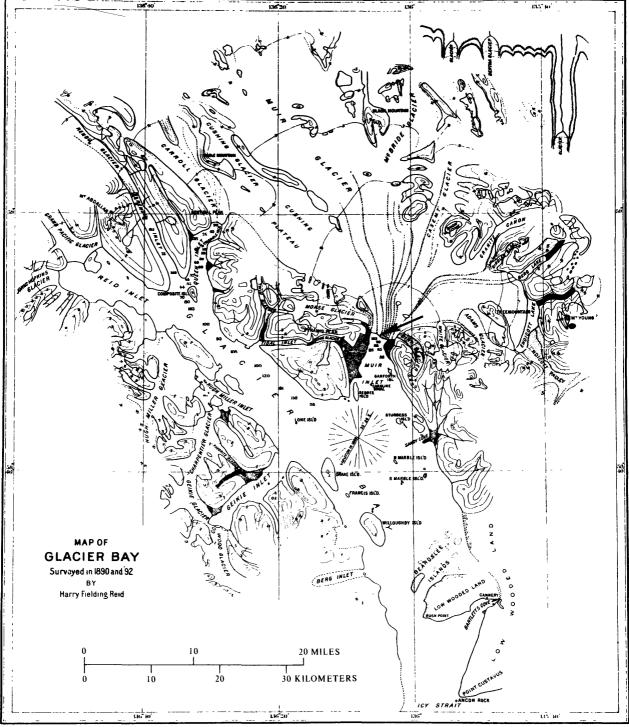
Since the inception of the Geological Survey, therefore, its scientists have been studying the impact of climate on geologic and hydrologic processes. The Survey's responsibilities for doing so began with the Organic Act of 1879, which broadly authorized the new agency to undertake the "...classification of the public lands, and examination of the geological structure, mineral resources, and products of the national domain." Subsequent acts and the separation of portions of the Survey that became new entities (the Forest Service, the Bureau of Reclamation, the Bureau of American Ethnology, the Grazing Service which is now incorporated in the Bureau of Land Management, the Bureau of Mines, and the Geophysical Laboratory of the Carnegie Institution) have led to present-day Survey responsibilities focusing on the Nation's energy, mineral, land, and water resources. Today the Survey's principal mission is to collect the factual information and develop the expertise that will provide a reliable basis for (1) the identification and evaluation of the Nation's land, water, mineral, and energy resources, and (2) policy- and decision-making on the part of the Administration, the Congress, State and local governments, and the general public. Clearly, an increased knowledge of the effects of climate change on the Nation's land and water resources serves both parts of this mission.

## CURRENT RESEARCH


About half of the current programs in the Geological Survey contribute some information on present or past climates. Their concerns are with processes that occur at or near the earth's surface, and information related to climate is either required or generated as a Most water-resource byproduct. investigations involve collecting and data of climatic interpreting significance, and about 15 percent of the Survey's geologic investigations are making identifiable contributions to the subject. We estimate that about 1,500 professional hydrologists, geologists, mathematicians, chemists. paleontologists, biologists. limnologists, and representatives of other sciences in the Geological Survey are presently involved in studies that relate to our present climate, past climates, and climate's effect on land and water resources.

Much of the Geological Survey's ability to contribute to studies of long-term climate variation stems from capability for dating and its correlating geologic events of the last few million years. The Survey has radiometric dating facilities at each of its three major centers (Reston, Va., Denver, Colo., and Menlo Park, Calif.), and several of the techniques available, including carbon-14, potassium-argon, uranium series, and fission track, provide ages useful for Quaternary Approximately 25 Survey studies. scientists and technicians, excluding supporting staff, produce and interpret more than 2,000 age measurements each year using these four techniques alone.

In addition to radiometric dating, a number of other methods are being developed or used by about 100 scientists. Techniques based on tree rings, varves, annual snow layering of glaciers, archaeology, paleomagnetism, and fossils are relatively well established, although refinements in them continue. Other techniques using hydration, superhydration, obsidian thermoluminescence, amino-acid racemization, lichenometry, mineral alteration, soil development, rock weathering, and rind-thickness methods are in varying stages of development.



Survey geologist H. F. Reid began studies in the 1890's designed to monitor climatic cycles as expressed by changes in existing glaciers. Reid's map of Glacier Bay, Alaska, in 1890-91 (left), when compared with a 1973 Landsat photograph (right), shows that in eight decades the terminus of the Muir Glacier (arrows) has receded about 34 km.



Activities in the Geological Survey that require or produce information on climate
Reduction of natural hazards
Landslides
Glacier-related hazards
Floods
Ground subsidence
Earthquakes and faults
Land resource utilization
Classification of Federal lands
Urban studies
Land use information
Fragile environments
Water supply and utilization
Surface-water resources
Ground-water resources
Water quality and geochemistry
Effects of water management
strategies
Mineral and energy supply and utilization
Geothermal resources
Environmental effects of energy
production
Mineral resources
Regulation of exploration, develop-
ment, and production from
onshore and offshore Federal lands
Special concerns
Management of radioactive waste
Siting constraints on nuclear power reactors
Environmental impact analysis

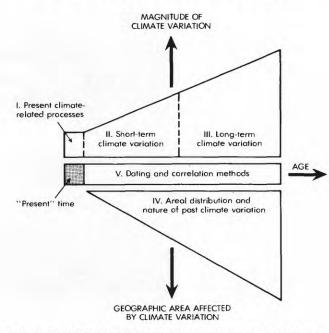
Advances in the methods of correlating deposits that are physically separate and lithologically different are continuing. Tephrochronology, the most precise and highly developed basis for correlation of widespread volcanic ash deposits, is the main concern of about 10 research scientists in the Stable-isotope evidence of Survey. climate or climatically related events is being produced in three laboratories and used by 10 or 20 research projects. Quantitative application of geomorphic evidence of correlation is used to varying extents by dozens of projects and programs.

The breadth and depth of current research makes it impractical to describe each program and project that is generating data of climatic significance. What follows is a summary of the <u>types</u> of work in progress and brief <u>examples</u> of the rationale and results of selected efforts. Many of these efforts are described in detail by one or more of the technical publications listed in the bibliography at the end of this report.

Studies now being carried out that are related to climate can be conveniently divided into five categories: I. present climate-related processes and indices that provide data for climatic baseline interpretation; II. geologically short changes in climate; III. term term geologically longer climate changes; IV. the areal distributions of past climates; and V. dating and The relation correlation methods. between these categories is illustrated by the diagram below.

> I. PRESENT CLIMATE-RELATED PROCESSES AND INDICES

#### Our present climate is reflected in



Categories of Geological Survey research related to climate.

a number of natural processes that are observable directly or indirectly. Some processes almost instantly are responsive to the climate of the moment-the weather-whereas others integrate and average the effects of weather and climate over longer periods. Response times range from minutes to several thousand years. The value of studying the more rapidly responding phenomena is twofold. They provide a statistical basis for estimating the likelihood that a given short-term variation in a climate or a climate-related event will happen in a given area, and thus help decisionmakers to avoid hazards and make the best use of our land and water resources. They also serve as the means by which the geologic consequences of climate and climate change can be observed and quantitatively related to the climatic elements that caused them, so the past climates can be interpreted quantitatively when evidence of them occurs in the geologic record.

Current projects that concentrate on climate-related processes and indices mostly fall into one or more of the following categories:

- Periodic or continuous measurement of streamflow at 1,100 gaging stations in 50 states.

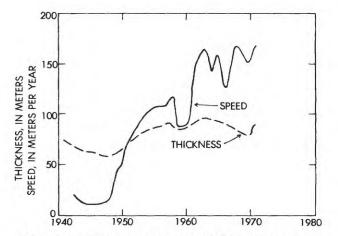
- Systematic measurements of depths to ground water, and monitoring and recording their variations.

- Comparison of historic climate patterns with the ages and growth rings of trees, the age distributions of selected species of plants, and documented changes in the natural vegetation and the composition and amount of airborne pollen.

- Comparison of the amount of precipitation with the amount of runoff.

- Development of mathematical expressions that relate stream and river channel geometry to flow volumes.

- Measurement of erosion rates by



Climatic variations are expressed by fluctuations of glaciers, but it is necessary to understand the dynamic response mechanism of glaciers: how changes in thickness translate into changes in the rate of ice deformation and the speed of sliding on the bed. After many years of thinning, the Nisqually Glacier, Washington, began thickening in 1945-46. This was one of the first recorded observations of a response to the world-wide cooling trend that began in the mid-1940's. During the ensuing decade, as shown by this diagram, the speed of flow also increased. The wave of thickening travelled rapidly downglacier causing the terminus to advance 520 meters between 1953 and 1966.

determining volumes of sediment and dissolved materials that are removed, carried, and deposited by running water.

- Studying the initiation, growth, and stabilization of a variety of erosional landforms in relation to major climatic events.

Identification for future comparative purposes of remote areas that have geological and biological characteristics comparable to less remote areas being affected by man.
Measurement and calculation of evaporation from lakes and reservoirs as a function of water temperature, air humidity, wind, and solar radiation.

- Study of the relation of lake hydrology, limnology, and water chemistry to regional hydrology and climate.

- Measurement and mapping of changes in the terminus positions and dimensions of glaciers which respond to climate. - Measurement of the - hydrologic balance of existing glaciers, and relating those measurements and physical changes in glaciers to climate.

- Determination of the physical processes involved in glacier flow and volume changes so that measurements of them can be related to climate.

- Computer modeling the relations between water velocity and volume, sediment load, slope of flow, channel geometry, and sediment deposition.

- Measurement of the annual and regional variations in the stable-isotope composition of surface and ground water, ice, and vegetation in different climatic settings.

- Measurement of the variations in the stable-isotope composition of rain and snow during and between storms, between areas, and between years.

- Measurement of the variations in the stable-isotope composition of evaporating water in closed-basin lakes as functions of weather, evaporation, and crystallizing salts.

- Studying climate-related current movements, salinity variations, and sedimentation patterns in delta, estuary, bay, and near-shore marine environments.

- Determining the ecologic limits of marine faunas and floras, and the natural climatic events that cause recorded stress or wholesale mortalities.

- Monitoring thermal profiles in permafrost areas.

- Studying the rates, mechanisms, and types of weathering and soil formation caused by present climates.

- Measurement of variations in temperature, moisture, and other variables in the near-surface parts of deposits where climatically controlled soil-forming reactions occur.

- Monitoring throughout much of the world of seasonal and yearly changes in glaciers, vegetation, and albedo by study of Landsat pictures and other types of satellite imagery.

The total impact of the contributions made by above-listed types of projects can be better assessed by more detailed descriptions of a few.

• Data on the fluctuations of 114 U.S. glaciers over the five-year period 1970-75 show some are advancing, some are retreating, and some are stationary. The data illustrate the complexity of relating areal differences and short-term changes in climate to glacier activity.


A series of "hydrologic benchmark" stations. established in areas relatively unaffected by and permanently protected from man's activities, allow observation of for continuing ground-water level, streamflow, water chemistry, sediment transport, and channel geometry in relation to long term climatic records. The benchmark stations are intended to aid recognition of the relative importance of climatic events and the activities of man on surficial processes.

• The "Vigil Network" consists of areas where systematic repeated observations of changes in the landscape are made through use of relatively simple instruments. Changes in landforms and vegetation can be related to meteorologic and hydrologic records and the activities of man.

• Aircraft and spacecraft photography and imagery are being used to compile

South Cascade Glacier, Washington, is the main site for glaciological research by the Geological Survey. The elevations of about 100 points on the surface of the South Cascade Glacier were determined in 1970 and again in 1976 by the simultaneous use of theodolite and laser measuring devices as shown here. Changes in the level of the horizontally located points give the change in the average thickness and volume of the glacier. Between 1970 and 1976 the glacier thickened, and the observed mass change was corroborated by measured differences between the snow that accumulated and the ice that melted.





Left: The dust storm of February 23, 1977 in the western great plains, as seen from the GOES-1 Weather Satellite about seven hours after the period of most intense surface erosion (3 p.m. local time). Two large plumes can be seen, which in these pictures are gray in contrast to the lighter clouds and much darker gray ground surface. The white arrow points to one source area of the southernmost plume in the Clovis-Portales region of eastern New Mexico. This plume extends almost across the entire central part of the state of Texas. The black arrow points to another large plume that originated in eastern Colorado, and that at the time of this picture had reached southern Oklahoma. Right: During a seven hour period on February 23, this barbed wire fence was almost completely buried by sand and silt that was eroded from a large field to the right. Similar drifts buried wheat fields downwind from severely eroded areas. The drifts are composed of the coarser sand and silt that was moved during the windstorm; the silt and clay was carried away in suspension and provided the material for the plume that rose to heights of thousands of feet only a few hours after the windstorm began. Note relatively undamaged rangeland in the background (arrow). The degree of erosion depended on soil type, vegetative cover, and soil moisture; in general, irrigated fields suffered less than areas where dry farming was being practiced.

land-use and land cover maps and related data of the entire United States. When processed to separate the different wavelengths of reflected light, they indicate what percentage of solar radiation that reaches the ground is returned to the atmosphere or to space. In populated areas, land uses influence the percentage and wavelengths of reflected energy and change the energy With the quantitative balance. definition of these characteristics, in conjunction with solar and atmospheric data, it is possible to determine the net radiation, radiation temperature. and albedo of both populated and unpopulated areas. These are essential data in evaluating the thermal interaction between the atmosphere and ground surfaces, and they allow estimates to be made of the impact on climate caused by man's alteration of the landscape.

• Study of the precipitation that fell at the stations on the slopes of the Sierra Nevada, California, and in areas to the east during the 1968-69 season shows that the stable-isotope composition of precipitation is chiefly controlled by the temperatures at condensation levels and by trajectories of air masses relative to the large mountain range. Large variations in the deuterium content of precipitation occurred during storms and between storms. However, correlations exist between the isotopic composition of the precipitation and the location and



The content of oxygen-18 in calcite deposited as crusts beneath existing glaciers records the oxygen-isotope composition of the ice. Temperate glaciers, like the Blackfoot Glacier in Glacier National Park, Montana, dissolve carbonate minerals on the uphill side (dark areas of photograph) of irregularities in the carbonate bedrock and deposits calcite on the downhill side (light areas) where the pressure at the ice-rock interface lessens, the meltwater freezes, and the remaining solution concentrates to the point of resaturation. Isotopic analyses of carbon and oxygen in bedrock calcite and subglacially redeposited calcite show that the carbon-13 content of the subglacial calcite reflects that of the parent bedrock whereas the oxygen-18 content is that of the glacier ice. Subglacial calcite that originated beneath Pleistocene continental ice sheets is therefore also expected to reflect the oxygen-isotopic composition of the Pleistocene snow, a function of prevailing air temperatures and stormtracks. Photograph by Bernard Hallet, Stanford University, California.

elevation of the station, the amount of precipitation, the month in which the storm occurred, and the early-versus-late stages of the same storm. Significant variations also occurred in the precipitation of successive years, as shown by snow cores over a period of five years.

• Owens Lake, California, which is normally dry, was flooded in 1969 as a result of an uncommonly large amount of rain and snow the previous winter. During 1970 and 1971, as the lake dried up and salts crystallized, observations of the types of minerals, the chemical composition of the brine, and the isotopic composition of both provided a basis for interpreting the mineralogy and isotopic composition of salts that crystallized in Pleistocene lakes and the climates in which they formed.

Arroyo cutting is caused by runoff from intense summer rains. Near Santa Fe, New Mexico, the development of arroyos has been measured by repeated surveys and photography, and the rainfall and resulting discharge that caused the arroyo growth have also been measured. Measured discharges accounted for up to 30 percent of the rain that fell in the drainage area, total flow times during erosional episodes could have been as brief as 30 minutes, and headward cutting rates approached 3 m/yr. In Arizona, headward cutting rates have been measured that exceed 30 m/yr.

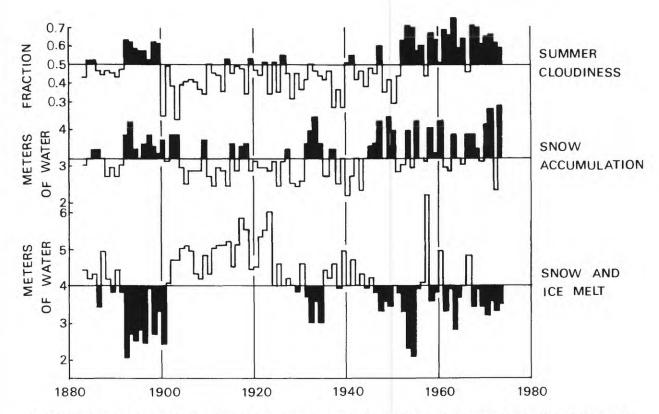
Study of time-sequential aerial photographs, in conjunction with weather and streamflow records going back to the 19th century, has helped evaluate the degree to which recent timber harvest and road construction have influenced the erosional impacts of infrequent high magnitude floods in the Redwood National Park of northwestern California. The results have been used in drafting forest practices legislation and in resolving controversies concerning physical protection of the park, and they provide baseline data on the relation between climate-related

events—floods—and erosion in similar areas.

Sclerochronology, the marine counterpart of dendrochronology, is the study of the density bands of stony corals. It shows promise of providing a means of detecting and dating past environmental variations in shallow warm coastal seas. For example, a patch reef off southeast Florida was almost entirely killed by an abnormal influx of cold water during the winter of 1969-70. Cores from the tops of large dead corals, as well as from those that survived the winter, show that stress caused by periods of cold decreases the thickness of the annual growth bands as detected by X-radiography. Atmospheric temperature data from a nearby weather station confirm that stress bands in the corals for the years 1970, 1964, 1958, and 1942 can be explained by abnormally cold winter air temperatures. Some coral heads may have lived as long as 400 to 500 years; the history of cold periods is expected to be recorded in them.

### II. SHORT-TERM CHANGES IN CLIMATE

Short-term changes in geologically recent climate are here considered to be those occurring during the last several decades to a few thousand years. They provide data on the magnitude, rate, frequency, and duration of infrequent weather events and changes in climate that are representative of those that can occur within the framework of our present "interglacial" climate. These changes provide the records of climatic phenomena that occurred over longer periods of time than modern instrumental records provide and become the basis for estimating the probability and consequences of climate variations that could occur without prolonged shift in atmospheric circulation patterns. An added benefit stemming from some of these studies is that they help identify climate-related hazards that increased in recent times as a result of man's



Reconstruction by computer modeling of the annual accumulation, ablation, and mass balance of glaciers in the North Cascades of Washington shows that the period of pronounced glacier recession, which began before 1884, ended about 1945. A decrease in the summer air temperature of 0.5 degrees (C), or an increase in winter snow accumulation of 10 percent (0.35 mm), would have caused these glaciers to grow instead of losing mass during this period. Winter snow accumulation since 1945 has been greater and summer ablation less than the 1884-1975 average, meaning that the glaciers are now "healthy." The greater cloud cover shown during this period is probably responsible for more stable glacier balances during this period. The newly developed computer program that calculates cloud cover as well as the other variables shown above only requires data on low-altitude precipitation, temperature, and streamflow.

activities rather than from a change in the climate itself.


Current projects that focus on historic and geologically short-term variations in climate and supply data on them, mostly fall under one or more of the following program categories:

- Calculating, on the basis of stream-flow gaging data, the likelihood of past and future stream flows of all magnitudes, including those not actually represented by historic records.

- Documenting, by use of photographs made several decades apart, the climatically caused changes that have occurred in plant populations, in geomorphic features, in the extent of erosion, in the lengths of glaciers, and in the levels of rivers and lakes.

- Deriving, from tree growth rings, a history of past changes in precipitation, available ground water, or growth-season temperatures.

- Differentiating between the damage caused by high magnitude weather events that is a natural response versus an excessive response as a consequence of man's activities. Establishing, by means of stratigraphic fossiliferous sequences, the patterns of past climate-sensitive in changes biota-pollen, seeds, leaves, wood, the bones and shells of animals, and the remains of man.




Arroyos, which grow headward by progressive erosion, have been forming in the American Southwest since the 1880's, a circumstance seemingly initiated and perpetuated by the prevailing arid and semiarid climate. Under this climate, the dense ground cover needed to promote infiltration of rainfall and to impede erosion cannot develop. These two photographs document the rapidity of this destructive form of erosion. The left photograph was taken in 1915 by N. H. Darton; arroyo cutting was underway as shown by the bank of an arroyo in the middle distance (arrow), but the area invaded by arroyos was still comparatively small. The right photograph was taken in the same time of the year by H. E. Malde in 1970; arroyo cutting had expanded into the area where Darton had stood, and the grassland of the middle distance had become more barren.

Compiling, in areas where sedimentary processes were responsive climate, to age-controlled stratigraphic records of climatic variations indicated by changes in the sediments and by discontinuities in their deposition. Systematically measuring, in geothermally stable areas and over a period of years, the changes in near-surface temperature profiles that reflect past variations in mean annual air temperatures.

- Reconstructing the periods of changing sediment load carried by rivers by study of stratigraphic variations in nearshore marine sediments.

Determining past wind directions at low altitudes by study of stabilized sand dunes, and at high altitudes by the downwind path followed by volcanic ash plumes.
Establishing geologically recent decreases in the distribution of permafrost by determining the areal



distribution of young geomorphic features that indicate its former existence.

- Using geomorphological techniques of reconstructing past environments by study of the preserved landforms such as glacial moraines, lake shorelines, abandoned river channels, and inactive sand dunes. - Collaborating with archaeological investigations.

- Determining chronological variations in the stable isotope composition of old glacier ice, lake deposits, or tree rings to reconstruct past changes in the climatically determined isotopic ratios of the precipitation. Examples of such studies:


The technique of repeat photography affords one of the best methods for recording historic changes in erosional features, in lake and configuration, and in stream vegetation. For example, approximately 200 photographs taken in Utah and Arizona between 1869 and 1937 have been studied and the sites re-photographed. Among the results are indications that the widespread dying of oaks now occurring in Arizona is a phenomenon that began only after 1935, and that some parts of Utah are undergoing an invasion by junipers while the more arid western mountains of the state are not. Other plant population changes that are documented involve burroweed, jumping cholla,

velvet mesquite, saguaro, and several grasses. Rainfall change is strongly implicated as a force in producing vegetation changes at many sites. The recent photographs will also provide a future basis for judging alteration in the landscape—an especially important consideration where the rate of environmental modification is increasing in response to man-induced changes in weather or climate.

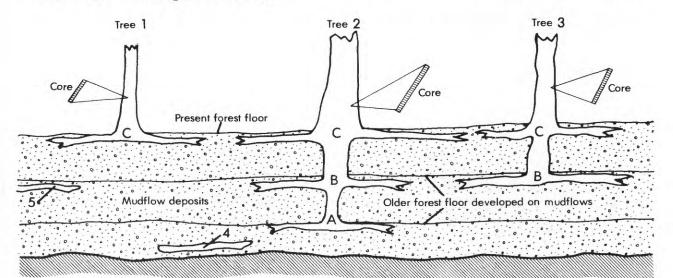
• Height-growth studies of certain desert plants may be used to extend rainfall and runoff records beyond the historic period for which these values are available. Among columnar desert plants, such as the saguaro, there is a close relationship between height



The South Cascade Glacier, in the North Cascades, Washington, is the main site for glaciological research by the Geological Survey. This glacier is about 3 km long and ranges from 1610 to 2100 m in altitude. Studies using carbon-14, tree rings, and lichens indicate that it grew from a small glacier to its present size about 5,000 years ago. Its largest extent was reached during the 16th century in response to an average increase of snow accumulation (or decrease of melting) of 0.9 m more than today. Continuing studies show, however, that this is small compared to recent year-to-year fluctuations. Photograph by Austin Post.



From mid-October 1972 through mid-February 1973, mudflows from the rugged Santa Lucia Range repeatedly invaded the community of Big Sur, Calif. The flows were generated by intense winter rains falling on steep slopes that had been denuded by fire in August 1972. Damage from mudflows and floodwater occurred in areas marginal to the lower courses of three creeks where California State Highway I was blocked by mud; structures and automobiles were heavily damaged, as shown in the photograph by R. W. Kopf, and one life was lost. The only other historic mudflows in these basins occurred during the winters of 1908-10 after a 1907 forest fire. However, during the prehistoric period 1370-1800, at least three periods of mudflow activity occurred on the average of once every 140 years. These are documented by the ages of successive root systems of redwood trees that developed higher on the tree after the previous root system was buried by mud. As illustrated by the diagram, cores were taken from trees 1, 2, and 3, and the rings counted to determine the minimum ages of the trees. For tree I (only one root horizon), this dated the top mudflow; for trees 2 and 3, ring counting dated the minimum ages of lowest (original) root systems. Division of the number of root horizons into this minimum age gave a minimum recurrence interval of mudflows. Carbon-14 dates of wood fragments 4 and 5 indicate the maximum ages of those flows.



and age. The seedling establishment of these plants fluctuates in response to shifts in the climate in which they grow, and curves representing the age composition of plant populations can be used to identify those times when favoring conditions plant establishment existed. Our knowledge of climatic fluctuation in the desert has been extended back about 200 years by study of old plant communities. Other desert plants, not known in the United States but common in Baja California, are slower growing and longer lived, and future work with these plants as subjects may reconstruct the desert climate through the past four centuries.

• Pollen and macrofossil analyses of a swamp in the Sierra Nevada and a landslide pond on the San Francisco Peninsula, complemented by radiocarbon age determinations, suggest that conditions in central California were cooler and perhaps more moist between 350 B.C. and 0 A.D. and between 650 A.D. and 900 A.D. than at present. The Sierra Nevada swamp has also yielded a drowned tree stump that suggests that there was a century-long drought about a thousand years ago.

Reconstruction of climatic events can be derived from studies of the ages of trees growing on land surfaces established that were during climate-related events. Trees of the same species as in the surrounding forests may start to grow within 2 to 5 years after a new deposit becomes physically stable. Young alluvial, glacial, and landslide terrace, deposits are therefore accurately dated by sampling a large number of trees growing on them, with the oldest trees indicating a close minimum age of that surface.

• Clues to the relative hydrologic regimes that prevailed in the southwestern states during each of the last 20 centuries come from tree rings, fossil pollen, stratigraphic

relations, sediment character, soil development, and archaeological evidence. Studies of these types of evidence suggest that four regional hydrologic cycles of about the same duration affected this area. Long periods of drought are expressed by many discontinuities in alluvial chronologies, soils, sediment structures and sizes indicative of intermittent stream flow, high percentages of pollen from arid archaeological floras. and discontinuities in cultural styles. Moist cycles are indicated by fewer stratigraphic breaks in the alluvium, sediment structures and sizes that result from continuous stream flows, lower percentages of pollen from arid floras, and cultural continuity. Shorter term climatic cycles are indicated by variations in the numbers of minor stratigraphic breaks and in the widths of tree rings. The past record of continuing change makes it untenable to assume the indefinite persistence of this century's range of climatic and hydrologic fluctuations. Eventual climatic changes of the magnitudes recorded in the past must be considered in long-range planning for the future.

-Studies in the Black Mesa region, Arizona, show that juniper and pinyon forests buried by alluvium of various ages have ring patterns that are cross-datable with established dendrochronological records. These allow accurate dating of episodes of alluvial deposition and nondeposition, and the striking synchroneity of such events throughout the region probably means that climatically induced hydrologic changes were the primary controls. The overall record suggests a primary 500-600 year hydrologic cycle with periods of predominant alluvial deposition caused by relatively moist climates, alternating with periods of nondeposition. erosion, and soil formation caused by




Along many river in the eastern United States, mature trees survive on surfaces flooded more than once a year, but low flow must prevail for several years for seedlings to grow sufficiently to survive even minor floods. Clustered ages of mature trees thus date long periods of low flow, a condition commonly associated with drought. Floods are dated precisely by determining the ages of trees that have continued to grow since they were damaged by these floods. The bark on flood-plain trees often is damaged during floods by floating debris or ice; this leaves a scar within the upstream side of the trunk that preserves a record of the age, river level, and sometimes even the season of that event for the life of the tree. The inclined segment of the lower left trunk shown in this photograph is all that remains of the original tree which was felled (but not killed) by an extreme flood of the Potomac River in 1889. After the flood, the two vertical trunks started to grow. The age of the vertical trunk--and the flood--is determined by counting rings in a core taken with a borer as shown here.

one or two centuries of predominant drought that coincided with the most rapid changes in prehistoric cultures. If the modern arroyo cutting episode that began after the 1850's throughout the southwest represents a drought similar to those associated with the past 500-600 year hydrologic cycles, the present drought should terminate and reverse itself near the beginning of the 21st century. A more specific estimate, based on pattern matching of the higher frequency tree-ring record and the longer term geologic and hydrologic records, predicts that the current major drought interval in the Southwest will culminate around 1990 and that an initial return to wetter conditions will follow within 50 years!

Examination of the annual growth rings in pinyon pine and juniper roots in the Piceance Creek area of Colorado indicate that erosion rates have varied over the last 800 years, presumably in response to climatic change. The minimum rates of erosion are indicated by the height of the once-buried roots of known ages above the present ground surface. Average calculated erosion rates are mostly near 0.5 mm/yr. Preliminary analysis suggests that 200-300 years ago, erosion rates were higher than at any other 100-year interval during the last 800 years.

Alluvial deposits having structures indicative of fast-flowing streams are found along the east side of the Rocky Mountains in Colorado. Most are of the same age as the Pleistocene glaciations that occurred at higher elevations in the mountains, but some are younger. One extensive unit, whose structures are indicative of fast-flowing streams and thus a moist climate, was deposited between 4,500 and 1,500 years ago. In prairie areas to the east, the climate cooled and effective moisture increased during the same period; the evidence for this consists of stratigraphic sequences that show where bogs formed over sand dunes and fossil pollen sequences that show where forests replaced prairies.

• Sediments that have accumulated during the past several hundred years



Dramatic changes in the vegetation of southwestern North America during historic time may be related, at least partly, to changes in climate, although the effects of grazing cattle and the other activities of man are difficult to separate from purely climatic effects. These two photographs, taken in 1903 (upper photograph) and 1961, are of one of the ungrazed Melisas Islands in the bay at Guaymas, Sonora, Mexico. The giant cactus, <u>Pachycereus pringlei</u>, has greatly increased in number during the 58-year period, and this increase serves as a basis for comparing vegetation changes in nearby grazed areas. Photographs by D. T. MacDougal (1903) and J. R. Hastings (1961). in the shallow marine waters south of Texas contain thin sand layers that probably were deposited during and after hurricanes. These sand layers are dated by use of lead- and uranium-isotope techniques, and their distribution is a probable indicator of hurricane frequencies in the past. Hurricane formation is directly related to sea surface temperatures which must approach or exceed about 30 degrees (C) for periods of weeks or months each year to permit strong cyclonic circulation to develop in tropical areas.

Repeated measurements of temperature profiles in holes drilled in permafrost allow the reconstruction of changes in mean ground surface temperatures over the last century or more. Near Barrow, Alaska, for example, measurements of this type show that ground temperatures rose about 3 degrees (C) between the mid-1800's and mid-1900's. In general, historical weather records in such remote places are inadequate for the detection of such changes, and many areas suitable for measurements of this type are not represented by historical records of any sort.

## III. LONG-TERM CHANGES IN CLIMATE

Studies of long-term changes in climate include the larger amplitude changes that produced the Pleistocene ice ages, as well as the climates that preceded and followed them. These studies document the magnitudes, frequencies, durations, and rates of climatic change. They also allow investigation of the possible synchroneity of globally documented climate changes, of similarities in the characteristics of past changes, and of rates of change. In addition, these studies document the limits of variation that have been allowed by the physical properties of the earth's atmosphere.

Projects now active in the Geological Survey that produce information on climates and changes in climate in the geologic past mostly use the following approaches:

- Collection and interpretation of dated stratigraphic evidence of past changes in sedimentation resulting from changes of climatically responsive continental surface processes; both exposed and buried stratigraphies are used. These studies are primarily concerned with deposits or erosion indicative of past glaciers, ground ice, lakes, running water, and wind. - Collection and interpretation of sediment cores from continental shelf and deep-sea areas. These studies are concerned with both nearby continental climatic events, as expressed by variations in the sizes and compositions of locally derived clastic fragments, and global climatic events as indicated by criteria that record worldwide changes in the oceans.

- Study of stratigraphically controlled and age-controlled sequences of sediments that contain fossils that can be related to existing biota and the climates that support them.

- Measurement on steep mountains and at all latitudes of the differences between the present and past elevation and latitude limits of climate-sensitive geological processes and biological communities.

- Study of the present and past distributions of landforms that develop in climatically distinctive environments; examples are U-shaped valleys and cirques carved by glaciers, patterned ground and other structures produced by frost action, extinct lake shorelines, streamless valleys, stream and coastal terraces, sand dunes, and wind-eroded landforms. - Identification of periods characterized by climates that resulted in erosion, nondeposition, or soil formation.

- Measurement of variations in the stable-isotope composition of dated samples of ice in glaciers and permafrost, organic remains, ground water, stalacites, and saline and other minerals that reflect the isotopic composition of the locally precipitated waters.

- Correlating major volcanic eruptions, as evidenced by globally widespread volcanic ash layers, with the other geologic records that indicate changes or aberrations in climate.

Examples:

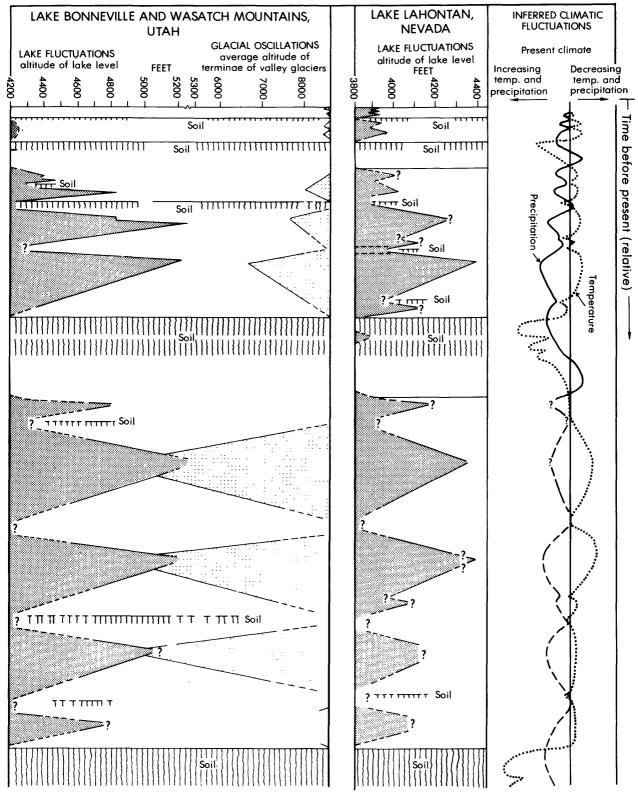
A temperate climate prevailed in Alaska, northeastern Siberia, and the intervening continental shelves-collectively called Beringia-until shortly before the beginning of the Pleistocene Epoch, although earlier glaciation began in the mountains of Alaska and probably in the Siberian mountains of Kamchatka and the Koryak region 10 million years ago. The oldest recorded effects of severe frost action in lowland areas are in sedimentary rocks that are 2 million years old, and the earliest known evidence of permafrost in these areas is in deposits about 1 million years old. Forest vegetation probably covered most of Beringia throughout Pliocene time; tundra did not appear there until near the beginning of Pleistocene time although it seems to have emerged several million years earlier at latitude 80 degrees N in the Arctic Islands of Canada. The Arctic Ocean was ice-free and the water well mixed until shortly before the beginning of the Pleistocene Epoch. The present stratified and ice-covered regime of this area seems to have originated about 2.2 million years ago.

• Fossilized remains of sea otters in marine deposits of the Barrow area, Alaska, indicate a high sea-level stand, probably the one that occurred during the last interglacial period. Sea otters are strictly limited by the southern extent of winter sea ice, and the fossils indicate that winter ice did not cover all of the Arctic Ocean during the interglacial period. Warmer water mollusks associated with these vertebrate fossils corroborate the conclusion.

Sequences of glacial deposits, outwash, and alluvium along the south flank of the Brooks Range and the coastal mountains of Alaska reveal a long history of glacier fluctuation dating back at least to middle Pleistocene time. These deposits commonly also contain abundant organic material which allows events of the last 40.000 years to be dated quite accurately by carbon-14 methods. Much of the organic material can be identified in terms of species, and this allows the climatically sensitive biological communities that coexisted in the area at that time, composed of such elements as plants, insects, mammals, and mollusks, to be reconstructed.

• Studies of altitudes of cirque floors in the Kigluaik Mountains, Alaska, indicate that the regional snowline was at least 75 m lower than the present snowline during a late prehistoric glacial advance, 150 m lower during an earlier Holocene glacial advance, and 300 m lower during the last glacial maximum. Similar studies in the Indian Mountains, Alaska, indicate that the snowline was at least 450 m lower at the time of the last maximum glaciation. These data suggest that relative to the present, mean annual temperatures lowered by no more than 2 degrees (C) in the Kigluaik Mountains and 3 degrees (C) in the Indian Mountains during the most extreme glacial times.

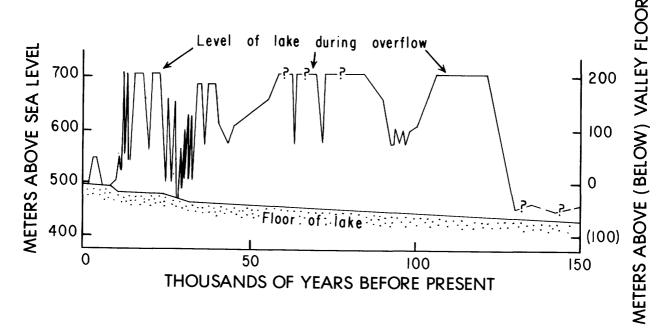
• Each of the five major river valleys in the Cascade Range that drain the slopes of Mount Rainier contains deposits formed during multiple glaciations. A glaciation that probably occurred more than 600,000 years ago produced an icecap that mantled much of the Cascade Range, and valley glaciers



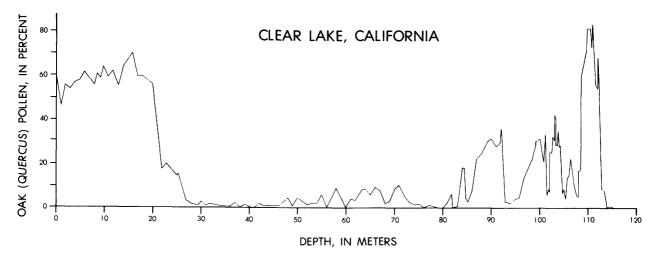
The levels of two large lakes in the Great Basin during the last part of the Pleistocene changed at the same times as did the lengths of mountain glaciers in the range east of one of them. Increases in the depth of the lakes and lengths of the glaciers indicate times having "pluvial" (wetter than at present) climates, and reversals indicate periods having climates more like the present. Soils mark times of stable land surfaces when weathering of exposed glacial and lake deposits--a slow process--could develop without the soils being buried by new deposits or eroded and destroyed. reached lengths of as much as 120 km. Icecaps and valley glaciers as long as 105 km again formed in the region during two distinct later episodes. During the last major glaciation, the valley glaciers were only 25 to 65 km long, and as they were retreating upvalley during a late phase of this episode, rigorous climatic conditions caused them to expand again briefly before retreating and nearly disappearing. Glacier development occurred again between 4,500 and 2,500 years ago, and during most of the time between the early 17th and late 19th century, they were larger than at present.

• Lassen Volcanic National Park, California, was mostly covered by an icecap glacier during much of the last ice age and at least once before that time. Glacial deposits surround Lassen Peak, but Lassen Peak itself, a volcanic dome that formed about 11,000 years ago, has deposits only from the small glaciers that formed later. The altitudinal distribution of glaciers that existed before and after the creation of Lassen Peak suggests that the regional snowline during the earlier. glaciation was near 2100 m and near 2500 m during the later one. These elevation differences indicate that mean annual temperatures during these two glacial episodes differed by about 2 degrees (C).

Valley glaciers in the Front Range, • Colorado, advanced to their maximum extents about 21,000 years ago, began to wane 14,500 to 13,000 years ago, and disappeared about 8,000 years ago. Carbon-14 dates on the organic materials first deposited in the lakes, bogs, and kettle ponds (depressions caused by the melting of large blocks of buried glacier ice) that formed at the edges of retreating glaciers, give minimum ages of deglaciation. The composition of the overlying sediments, and the plant remains in them, show that complete revegetation of the glaciated areas



The level of Searles Lake in California fluctuated during the last 150,000 years in response to climate changes. The wet (pluvial) interval between 130,000 and 32,000 years, when the lake stood mostly at high levels, is correlated with the glacial advances in northeastern North America known as early Wisconsin. The similar interval 24,000 to 10,500 years ago, correlated with the late Wisconsin glaciation, saw the lake expand and then contract at least five times. During the last 1,500 years of this period, six changes from one extreme to the other occurred, allowing 250 years or less for each climatic reversal.



The varying percentages of fossil pollen in cores taken from the bottom of Clear Lake, Calif. indicate changes in the ratios of plant types along the shores and in the surrounding mountains as the lake mud was being deposited. This diagram shows the changes in the percentage of oak pollen in the upper 115 m of one core. Oak, which is now a common tree in the area, dominates the fossil pollen remains in the upper 20 m of core and in parts of the lower 35 m; pine pollen replaces oak in most of the intervening zone. These changes in forest type, caused by climate change, apparently occurred during transitions from glacial to interglacial periods. The change near 20 m probably took place about 10,000 years ago, the changes below 80 m probably reflect the last interglacial.

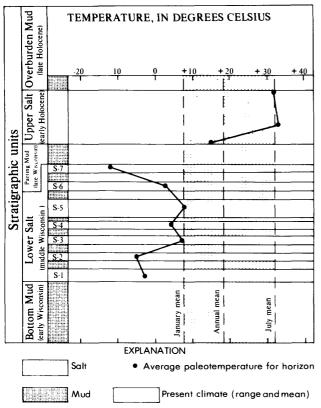
commonly occurred at least 3,000 to 4,000 years after the ice disappeared. (Land surfaces that have been glaciated are analogous in many ways to surfaces that have been bulldozed, and the time required for natural processes to develop soils and restore vegetation to its normal state in similar areas would presumably be comparable.)

The past expansions of mountain glaciers commonly required increases in the amount of regional snowfall and annual meltwater runoff. For example, a Pleistocene glacier in northern Yellowstone National Park covered about 3,400 km<sup>2</sup>, averaged 700 m in thickness, and had a maximum flow line 150 km long. Comparison of this reconstructed glacier with those of modern glaciers in analogous climatic environments leads to the conclusion that there was an annual flow of about 3 km<sup>3</sup> of ice from the glacier accumulation area to its ablation area where an equal amount melted. The present drainage from the land area that used to be covered by glacier ice is about  $1.5 \text{ km}^3/\text{yr}$ . During glacial times, therefore, the amount of meltwater flowing from the glacier was

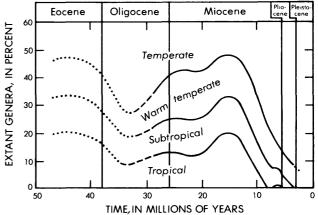
about twice the amount of water now draining from the same area.

Pleistocene lake deposits exposed near Clear Lake, California contain fossil cones of the foxtail pine, a subalpine species now found growing in colder areas, and fossil pollen that show that the deposits represent a period. The present glacial distribution of vegetational types represented by these fossils suggest that mean annual temperatures in the Clear Lake area during that glacial stage were about 7 degrees (C) lower than now and that precipitation was slightly higher than now.

• Much of the suburban development on the peninsula south of San Francisco is built on stream deposits about 20,000 years old. When these deposits were formed, sea level was much lower than now, and San Francisco Bay was a large alluviating valley that drained through the Golden Gate to form a large delta to the west. In the southern bay area, fossil ground squirrels of a type now known to live only north of California and in the northernmost Sierra Nevada have been found in these ancient river deposits, along with fossils of extinct mammoth, ground sloth, and camel. This squirrel is known to be limited to cooler climates and to areas of summer green grass, suggesting the absence of the present Mediterranean climate in the bay area during that part of Pleistocene time and the more common occurrence of summer rain. Associated wood, pollen, freshwater mollusks, and fish also



Crystallization temperatures have been estimated for salt layers beneath the surface of Searles Lake, Calif., using mineral assemblages and deuterium/hydrogen ratios. Seven salt layers that were deposited during short periods of aridity in the Middle Wisconsin interpluvial period (estimated to have extended from 32,500 to 24,000 carbon-14 years ago) are separated by six layers of mud that represent deeper lakes and less arid periods that lasted as long as 3,000 years. The reconstructed depositional temperatures indicate a distinct trend, with the arid periods near the middle of this interval being the warmest and those at the beginning and end of this time being the coldest. During Middle Wisconsin time, therefore, the local climate fluctuated every few thousand years between aridity and nonaridity, yet a trend of gradual warming followed by gradual cooling was superimposed on these shorter period fluctuations.



Changes in the percentage of marine fossils indicate coastal water temperatures during most of Tertiary time in the vicinity of the present San Joaquin Valley, Calif. Water temperatures both reflect and influence local atomospheric temperatures. During the Eocene, for example, about 20 percent of the mollusks were of types most closely related to forms now living in tropical waters, and smaller percentages were of types related to subtropical and warm temperate forms; by the end of Pliocene time, these percentages had shrunk to near zero and temperate forms had replaced them as shallow sea temperatures in this part of the world lowered in response to the growing ice sheets nearer the poles.

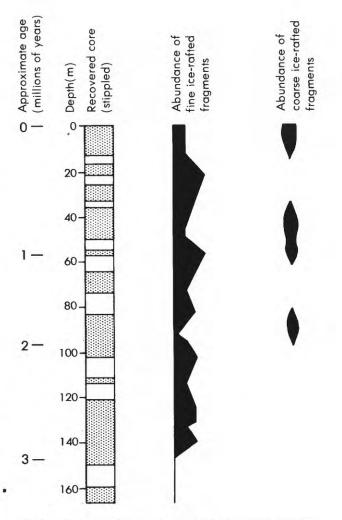
indicate much cooler and moister climates.

The latest Tertiary and the Quaternary nonmarine alluvial and lake deposits of the eastern San Joaquin Valley of California record a long history of cyclical deposition, land stability with soil formation, and erosion. Fifteen episodes of terrace and alluvial fan aggradation have been identified, most of which can be related to climatic oscillations. The sequence sediments can be correlated of indirectly with glacial events in the adjacent Sierra Nevada. Radiometric ages from the San Joaquin Valley sequence show that lakes formed in the basin at the same time that fans were growing as a result of climates conducive to glacial expansion. At least eight major lacustrine units have been identified; four of them are younger than 600,000 years, and the youngest, dated by carbon-14 methods, was deposited between 27,000 and 9,000 years ago.

Fluctuations in the oxygen-18 and carbon-13 content of ground waters in the southern Great Basin are recorded in a swarm of calcite veins in the Death Valley region. Veins ranging in age from 1.0 to 1.8 million years have been dated using uranium-234/uranium-238 techniques. Hydrogeologic field relations indicate that these veins are low-temperature ground-water deposits precipitated that were under closed-system conditions by ground waters of nearly constant chemical composition. The results provide a record of large-amplitude low-frequency fluctuations in oxygen-18 in these that can be related to waters long-period climatic oscillations of the southern Great Basin.

During pluvial (wet) periods of the Pleistocene. the climates in south-central Asia and North America appear to have produced comparable increases in streamflow. Wind-eroded lake beds in the Seistan Basin of southwestern Afghanistan and adjacent parts of Iran and Pakistan, observed by a Survey scientist while on a technical aid mission, indicate an early or middle Pleistocene lake as large as 65,000 square kilometers. The inflow needed to offset Pleistocene evaporation from the lake is estimated at seven to nine times the flow of present rivers. These values are similar to the late Pleistocene streamflow calculated for the Owens River, California, where the latitude and the topographic and hydrographic settings are similar.

• The growth of continental ice sheets during Pleistocene time caused sea-level fluctuations that are recorded in the regional stratigraphic relations of shallow marine sediments. The continental shelf off south Texas is a slowly subsiding area with a high rate of sedimentation that favors the preservation of surf-planed terraces, river channels, and other indications of lowered sea levels. High-resolution seismic profiles from this area provide a record of sea-level changes caused by



Cores taken from the sea floor by the Ship DSDP Glomar Challenger provide a nearly continuous record of sedimentation for long periods of time. The upper 150 m of this core from the North Atlantic (DSDP Site 410, lat 45 degrees N, long 30 degrees W), studied by Survey scientists, contains sand-size mineral grains (larger than 0.06 mm) that are interpreted as material that fell to the sea floor from icebergs as they melted. The abrupt beginning of this material at a level dated by fossils and paleomagnetic techniques as about 3 million years old is interpreted to mean that the polar ice sheets, which had been enlarging for several million years but chiefly at high elevations, finally expanded into areas that were at sea level. When they reached the coast, large blocks of them calved into the sea to produce icebergs. The larger glacier fragments in sediments younger than about 2 million years may mean more abundant bergs or more intense erosion by the glaciers before reaching the sea.

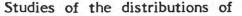
the waxing and waning of polar ice sheets. Four regional unconformities, dating back approximately 130,000 years, represent erosion when sea level

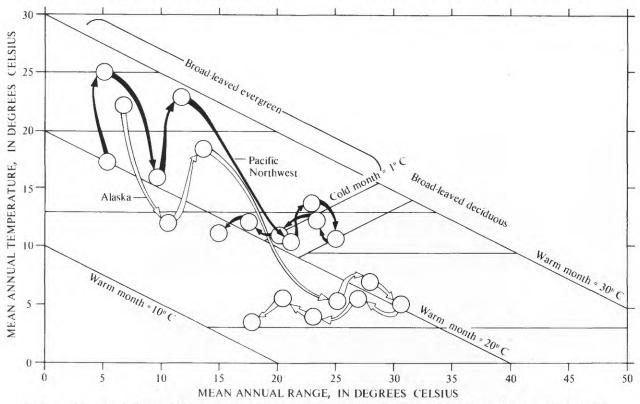


The striking landforms shown in this photograph are evidence of large lakes that existed in Searles Valley, Calif., during Pleistocene time. The towers, mostly 15 to 25 m high, are composed of calcium carbonate deposited by algae that lived in the upper few meters of the lake waters. The white salt flat visible several kilometers beyond the towers is the remnant of the last enlarged lake, a result of the more arid climate that now prevails.

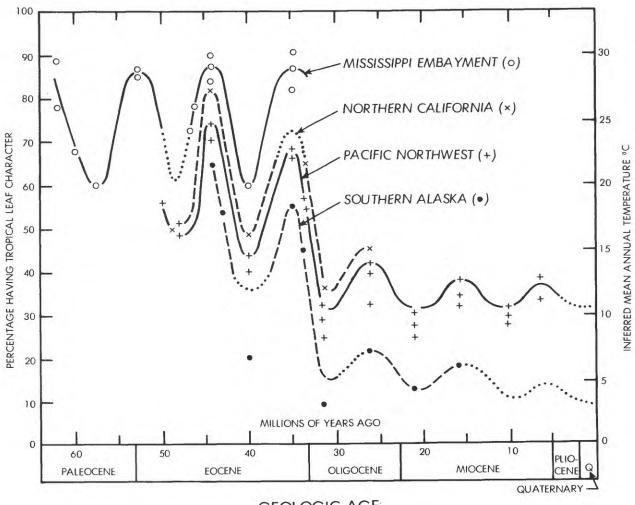
lowered. The sediments above the oldest unconformity represent the rising of sea level after the climax of the preceding glacial event, eventually reaching a sea level comparable to today. Deposits from the next transgression indicate a less complete glacial recession. The youngest sediments represent deposition since the last interglacial, about 30,000 years ago.

**IV.AREAL DISTRIBUTIONS OF PAST CLIMATES** 





Evidence from fossil leaves allows reconstruction of the progression of climates that characterized areas during the Tertiary. For example, the mean temperature of the cold month determines the areas that support broad-leaved evergreen or broad-leaved deciduous trees. Other physical characteristics of the fossils allow subdivisions of these two forest types into categories that indicate the mean annual temperature, the annual range in monthly temperatures, and the approximate mean temperature of the warm month of the year. The arrows on this graph show how forest types, and therefore climates, of Alaska and the Pacific Northwest areas progressed from early Tertiary time to the present. The circles represent fossil leaf localities having known relative age relations but they are not separated by equal time intervals.

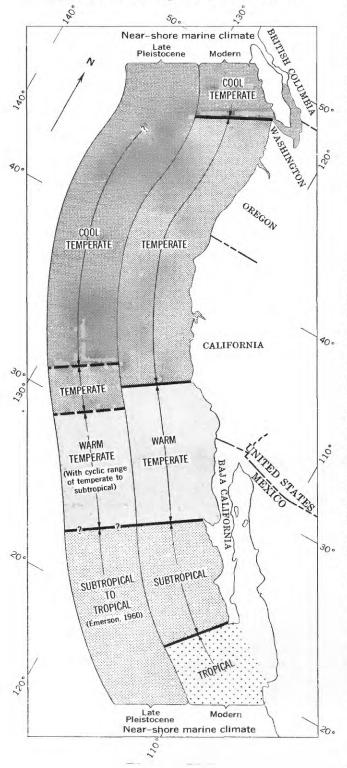


## GEOLOGIC AGE

The shape of fossil leaves is a sensitive indicator of climate environment almost regardless of botanical classification. Changes in the percentages of fossil leaves having tropical characteristics show that climatic cycles about 10 million years long affected widely separated areas in early Tertiary time. Tropical climates existed in some middle-latitude areas during Paleocene and Eocene time, and a major cooling occurred during Oligocene time.

past climates not only allow comparisons of contemporaneous past climates in the two hemispheres, the several climatic belts, and the different continents, but also can show the degree of global synchroneity during climate change. This information contributes both to an understanding of how climate works and to ecologic reconstruction of regions that provide a perspective on possible future environments. In addition, this knowledge is essential to the correct reconstruction of areas favorable for prospecting for certain resources, such as evaporite minerals, coal, or oil shale whose deposition was made possible by favorable climates as well as geologic settings.

Examples of climatic synthesis made by Geological Survey personnel follow: Beringia-that is, Alaska, northeastern Siberia. and the intervening continental shelves-has played a strategic role in the evolution of northern climate and biota. Climatic fluctuations during the early part of the Wisconsin glaciation are poorly but this cold cycle understood, culminated in a period of extremely severe climate between 20,000 and 13,000 years ago that has been studied through a variety of geologic evidence. Glaciers covered the mountain ranges bordering the Pacific Ocean and southwestern Bering Sea, as well as



large areas in the Brooks Range of Alaska and the mountains of Chukotka in Siberia. The climate of central and Beringia was strongly northern continental and very dry. Persistent barometric highs over the polar sea ice resulted in strong northeast winds in regions north of the Arctic Circle, and the ice fields of southern Alaska produced strong and persistent katabatic southwest winds in central Alaska. Tundra-steppe vegetation covered most of unglaciated Beringia. Forests persisted only in a few unglaciated enclaves in Kamchatka and possibly in an area on what is now the continental shelf near the modern Yukon River Delta.

#### V. DATING AND CORRELATION METHODS


The value of the record indicating past changes in climate is greatest where the ages, rates, and durations of those changes are known. Some techniques provide absolute ages, others provide relative ages, and still others allow regional correlation of key strata. The main techniques available are listed in Part A of this Circular. though others can be applied where the geologic setting is favorable. The following are examples of some of the lesser known methods being studied or used by Survey personnel.

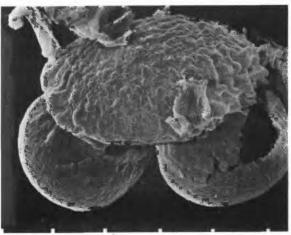
• Two experimental dating methods are being used in a study of faulted alluvial fan gravels north of the Idaho National Engineering Laboratory. One method is based on the amount of water that has diffused through the glass in

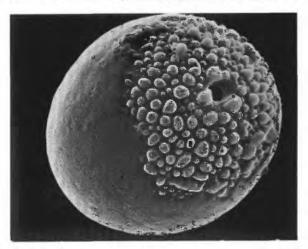
Comparisons of "marine climates"—near-shore water temperatures—during glacial periods of the late Pleistocene versus modern times are indicated by fossil and living mollusks along the northeastern Pacific Ocean. Not only did the boundaries of marine climate zones change but the widths of the zones changed. The greatest reduction in width was in the "temperate" zone during glacial periods. This may be because the upwelling waters along the presently "temperate" coastal areas come from the Gulf of Alaska, and they may have been substantially cooler during glacial periods because much larger glaciers existed along the south coast of Alaska at that time. volcanic ash fragments and collected in its cavities to date a volcanic ash that is interbedded with the gravels. The superhydration age of 250,000 years, is thought to be accurate within a factor of about two. The other method uses the stratified caliche rinds that coat the boulders in the soil that has developed on the fan surface. The technique depends on the growth of thorium-230 from uranium-234 to date the successive layers in caliche rinds. Uranium-series ages on the outer rind (the youngest), middle, and inner are 17,500+/-5,000, 67,000+/-10,000, and 133,000+/-30,000 years. Independent controls for evaluating the uranium-series dates come from the facts that the age of the youngest caliche layer is on the order of tens of thousands of years (because it is similar to rinds on nearby glacial outwash of this age), the fan material is probably a few hundred thousand years old (based on the age of the ash), and the caliche layers must increase in age inward.

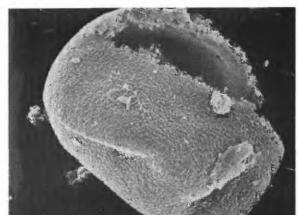
• Another experimental method of dating deposits consists of measuring the thickness of <u>weathering rinds</u> on rock fragments within the soil B-horizons. Climate and individual rock properties also affect weathering rind development, but the rind thicknesses indicate relative ages and very approximate estimates of absolute age. More than 6,300 measurements of the thickness of weathering rinds developed on andesitic and basaltic cobbles in Quaternary deposits at 70 sites in the western U.S. provide a means of


Fossil pollen found in a core from the mud at the bottom of Clear Lake, Calif. Photographs were made by scanning electron microscope, which enormously enlarges the image, thus allowing better identification and more detailed correlation between the deposits of this and other areas. Distances between white squares at base of pictures from top to bottom, are 0.03, 0.01, 0.003, and 0.01 mm. Top, an alga, <u>Pediastrum</u>; upper middle, a <u>Pinus</u> (pine) pollen grain; lower middle, a chrysomonad cyst; and bottom, a <u>Brasenia</u> (water lily) pollen grain. Upper three samples are about 3,000 to 4,000 years old, bottom is about 11,500 years old.











These scanning electron microscope photographs are of a fossil freshwater diatom and a fossil tooth from a mouse that were found together in a diatomite in northeastern California that underlies a basalt flow dated as 4.9+/-0.5 million years old. The picture on the left is of a diatom (Melosira sp. cf. M. islandica) that is a sensitive indicator of climate and is the most abundant species in the diatomite (the white squares at the base of the picture are 0.003 mm apart). Its modern counterparts are now most abundant in cool freshwater lakes such as the modern Great Lakes and Great Slave Lake of Canada. The presence of the ancestral form in rocks of this age documents a marked climatic cooling (and probably an increase in effective moisture) relative to conditions indicated by diatoms in somewhat older sediments in Northern California. Did this change in climate occur in other parts of the world? The two pictures on the right provide evidence that it did. They are side and top views of a tooth from a meadow mouse (white squares at base of these two pictures are 0.3 mm apart). This mouse (Mimomys (Cseria) sp.) is a member of a group known as the microtine rodents that was probably the most rapidly evolving, diversifying, and dispersing of the megascopic living organisms during most of the last 5 million years. Repeated waves of faunally distinct rodents left Asia and migrated rapidly to both North America and Europe, and their fossilized remains provide a means of correlating widely separated strata of continental sediments. The illustrated teeth are nearly identical to mice teeth found in Europe in deposits formed immediately after the end of the desiccation of the Mediterranean Sea, which also suggests a cooling or more humid climatic shift.

estimating the usefulness of this technique. The thickness of weathering rinds on fragments from the dated glacial sequence near West Yellowstone appears to be approximately a logarithmic function of age. Using the form of this function, calibrated using deposits known to be about 140,000 years old, the ages of glacial deposits in other nearby areas have been estimated. Their ages appear to fall into discrete intervals of time: 15,000 to 25,000 years, 30,000 to 45,000 years, 60,000 to 70,000 years, and near the calibration age of 140,000 years. These intervals correspond closely to those characterized by large global ice volumes according to the marine oxygen isotope record.

 Annual layers in lake sediments (varves), where they can be

unambiguously identified, provide a powerful tool for precise time-series calibration and basin-wide correlation. Geochemical cycles that were probably climatically induced caused layering in many of the lake deposits of the Green River Formation of Eocene age, and investigations are underway aimed at developing a precise varve-calibrated time-series. It will provide terrestrial documentation of the magnitude and frequency of very short term climatic variation during the Eocene as well as allow exploration of the technique as an interbasin correlation method.

• Short-lived radioactive isotopes (lead-210 and radium-226) are being used experimentally to obtain ages of shallow marine sediments. Excess radioactive lead-210 is produced and accumulated in the atmosphere and waters of the world because of a series of favorable nuclear and chemical properties of the elements in the uranium-238 radioactive family. The lead-210 isotope, with a half-life of 22.3 years, is formed from the decay of its radon-222 grandparent which diffuses into the atmosphere because of its properties as a noble gas. After lead is formed, it is precipitated into the hydrosphere and adsorbed on suspended sediment fragments that are eventually deposited. This scenario produces a constant flux of lead-210 in the accumulating sediments. By knowing the extent of disequilibrium at the time of sedimentation, the age of any horizon in the sediment column less than two hundred years old can be determined with a resolution of approximately one year in areas of rapid sedimentation (5 cm/yr). Radium-226 has a half-life of about 1,500 years and is useful for dating events up to 10,000 years old. It follows a geochemical cycle similar to that of lead-210; however, the element is more often associated with organisms, and sediments rich in organic remains are better suited for radium dating than is terrigenous material.

The following is a list of selected publications concerned with past and present climates and the methods used by earth scientists to study them. All are writen in part or entirely by present or past members of the U.S. Geological Survey, although not all of the listed authors are members of the Survey because many Survey scientists collaborate with colleagues from other institutions. The selections are divided into broad categories that conform to those used in this publication describing Survey work, and those categories are further subdivided by subject mater, area, technique, or subdiscipline. Within each subdivision, the publications are listed alphabetically by senior author.

This bibliography is by no means complete. The selections are limited to those published since 1964. Abstracts, open-file reports, theses, and articles in guidebooks published by local or informal organizations are not included. Most maps and reports that describe surficial deposits primarily for engineering or resource planning purposes are also omitted (even though they are of value in the reconstruction of past climates) as are most publications that consist primarily or systematically collected data on surface water flow and ground water levels (even though they provide the data base for many of the listed Many papers publications). that constitute significant contributions have undoubtedly been overlooked during compilation, and many studies in progress have to date been described only in the summaries of "Geological Survey Research" published annually by the Agency.

# Contents of Bibliography

# I. PRESENT CLIMATE-RELATED PROCESSES AND INDICES

- A. Geologic and geomorphic processes in subaerial environments
- B. Geologic and geomorphic processes in rivers, streams, lakes, estuaries, swamps, and related environments
- C. Geochemical and geophysical processes
- D. Botanical and zoological indices
- E. Floods, landslides, and other natural hazards
- F. Surface and ground water
- G. Glaciers, snow pack and snow cover
- H. Land use
- I. Satellite imagery
- J. Climatology and meteorology
- **II. SHORT-TERM CHANGES IN CLIMATE** 
  - A. Stratigraphic records--glacial
  - B. Stratigraphic records--nonglacial
  - C. Geomorphic records
  - D. Hydrologic and sea-level records
  - E. Biological records
- **III. LONG-TERM CHANGES IN CLIMATE** 
  - A. Quaternary glacial deposits--Alaska
  - B. Quaternary glacial deposits--western U.S.
  - C. Quaternary glacial deposits--northeastern U.S.
  - D. Quaternary nonglacial deposits and features
  - E. Pre-Quaternary deposits
  - F. Deposits and features on Mars
- IV. AREAL DISTRIBUTIONS OF PAST CLIMATES
  - A. North America
  - B. Other areas
- V. DATING AND CORRELATION METHODS
  - A. Dating--radiometric
  - B. Dating--nonradiometric
  - C. Correlation techniques and principles--geologic
  - D. Correlation techniques and principles--geophysical
  - E. Correlation techniques and principles--tephrochronological
  - F. Correlation techniques and principles--biological and paleontological

## I. PRESENT CLIMATE-RELATED PROCESSES AND INDICES

A. Geologic and geomorphic processes

in subaerial environments

- Branson, F. A., and Owen, J. B., 1970, Plant cover, runoff, and sediment yield relationships on Mancos shale in western Colorado: Water Resources Research, v. 6, no. 3, p. 783-790.
- Denny, C. S., 1967, Fans and pediments: Am. Jour. Sci., v. 265, p. 81-105.
- Ferrians, O. J., Jr., and Hobson, F. D., 1973, Mapping and predicting permafrost in North America: A review, 1963-1973, in Permafrost: North American contribution to the Second International Conference: Washington, D.C., Natl. Acad. Sci., p. 479-498.
- Hack, J. T., 1965, Geomorphology of the Shenandoah Valley, Virginia and West Virginia, and the origin of the residual ore deposits; U.S. Geol. Survey Prof. Paper 484, 84 p.
- Hadley, R. F., and Branson, F. A., 1965, Surficial geology and microclimatic effects on vegetation, soils and geomorphology in the Denver, Colorado area, Trip 10, in Guidebook for one-day field conferences, Boulder area, Colorado-Internat. Assoc. Quaternary Research, 7th Cong., U.S.A., 1965: Lincoln, Nebr., Nebraska Acad. Sci., p. 56-63.
- Hadley, R. F., 1967, Pediments and pediment-forming processes: Jour. Geol. Education, v. 15, p. 83-89.
- Hunt, C. B., 1973, Thirty-year photographic record of a shale pediment, Henry Mountains, Utah: Geol. Soc. America Bull., v. 84, no. 2, p. 689-695.
- Hunt, C. B., and Washburn, A. L., 1966, Patterned ground: U.S. Geol. Survey Prof. Paper 494-B, p. 104-133.
- Krinsley, D. B., 1972, Dynamic processes in the morphogenesis of salt crusts within the Great Kavir, north-central Iran: Internat. Geol. Cong., 24th session, Montreal, Sect. 12, Quaternary Geology Proc., p. 167-174.
- Krinsley, D. B., Woo, C. C., and Stoertz, G. E., 1968, Geologic characteristics of seven Australian playas, in Neal, J. T., ed., Playa surface morphology: Miscellaneous investigations: Bedford Mass., Air Force Cambridge Res. Labs. Environ. Res. Papers 283, p. 59-103.
- Lachenbruch, A. H., 1966, Contraction theory of ice-wedge polygons: A qualitative discussion, in Proceedings of International Conference on Permafrost, Lafayette, Indiana, 1963: Washington, D. C., Natl. Acad. Sci., Natl. Res. Council Pub. 1287, p. 63-71.
- LaMarche, V. C., Jr., 1968, Rates of slope degration as determined from botanical evidence, White Mountains, California: U.S. Geol. Survey Prof. Paper 352-1, p. 341-377.
- Leopold, L. B., 1973, River channel change with time: an example: Geol. Soc. America Bull., v. 84, p. 1845-1860.

- Leopold, L. B., 1976, Reversal of erosion cycle and climatic change: Quaternary Research, v. 6, p. 557-562.
- Leopold, L. B., Emmett, W. W., and Myrick, R. M., 1966, Channel and hillslope processes in a semiarid area in New Mexico: U.S. Geol. Survey Prof. Paper 352-G, p. 193-253.
- Lustig, L. K., 1965, Clastic sedimentation in Deep Springs Valley, California: U.S. Geol. Survey Prof. Paper 352-F, p. 131-192.
- Malde, H. E., 1973, Geologic bench marks by terrestrial photography: Jour. Research, U.S. Geol. Survey, v. 1, no. 2, p. 193-205.
- Malde, H. E., and Scott, A. G., 1977, Observations of contemporary arroyo cutting near Santa Fe, New Mexico, U.S.A.: Earth Surface Processes, v. 2, p. 39-54.
- Marchand, D. E., 1971, Rates and modes of denudation, White Mountains, eastern California: Am. Jour. Sci., v. 270, p. 109-135.
- McCauley, J. F., Grolier, M. J., and Breed, C. S., 1977, Yardangs, in Doehring, D. O., ed., Geomorphology in arid regions: Eighth Ann. Geomorphology Symposium., New York State Univ. at Binghamton, Proc., p. 233-269.
- McKee, E. D., 1966, Significance of climbing-ripple structure, in Geological Survey research 1966: U.S. Geol. Survey Prof. Paper 550-D, p. D94-D103.
- McKee, E. D., 1966, Structures of dunes at White Sands National Monument, New Mexico (and a comparison with structures of dunes from other selected areas): Sedimentology, v. 7, no. 1, Spec. Issue, 69 p.
- McKee, E. D., and Douglass, J. R., 1971, Growth and movement of dunes at White Sands National Monument, New Mexico: U.S. Geol. Survey Prof. Paper 750-D, p. 108-114.
- McKee, E. D., Douglass, J. R., and Rittenhouse, S., 1971, Deformation of lee-side laminae in eolian dunes: Geol. Soc. America Bull., v. 82, p. 359-378.
- Péwé, T. L., 1966, Ice-wedges in Alaska--Classification, distribution, and climatic significance, in Proceedings of International Conference on Permafrost, Lafayette, Indiana, 1963: Washington, D. C., Natl. Acad. Sci.-Natl. Research Council Pub. 1287, p. 76-81.
- Péwé, T. L., 1968, Loess deposits of Alaska, in Proceedings of the 23d International Geologic Conference, 1968, Sec. 8, Genesis and classification of sedimentary rocks: Prague, Academia, p. 297-309.
- Péwé, T. L., 1974, Geomorphic processes in polar deserts, in Smiley, T. L., and Zumberge, J. H., eds., Polar deserts: Tucson, Univ. Arizona Press, p. 33-52.
- Schumm, S. A., 1967, Rates of surficial rock creep on hillslopes in western Colorado: Science, v. 155, jo. 3762, p. 560-561.
- Schumm, S. A., 1968, Speculations concerning paleohydrologic control of terrestrial sedimentation: Geol. Soc. America Bull., v. 79, p. 1573-1588.

- Schumm, S. A., and Chorley, R. J., 1966, Talus weathering and scarp recession in the Colorado Plateaus: Zeitschr. Geomorphologie, new ser., v. 10, no. 1, p. 11-36.
- B. Geologic and geomorphic processes in rivers, streams,

lakes, estuaries, swamps, and related environments

- Burkham, D. E., 1976, Flow from small watersheds adjacent to the study reach of the Gila River Phreatophyte Project, Arizona: U.S. Geol. Survey Prof. Paper 655-I, 119 p.
- Burkham, D. E., 1976, Hydraulic effects of changes in bottom-land vegetation on three major floods, Gila River, in southeastern Arizona: U.S. Geol. Survey Prof. Paper 655-J, 14 p.
- Carlston, C. W., 1965, The relation of free meander geometry to stream discharge and its geomorphic implications: Am. Jour. Sci., v. 263, p. 864-885.
- Carlston, C. W., 1969, Downstream variations in the hydraulic geometry of streams: Special emphasis on mean velocity: Am. Jour. Sci., v. 267, p. 499-509.
- Culbertson, J. K., Scott, C. H., and Bennett, J. P., 1972, Summary of alluvial- channel data from Rio Grande conveyance channel, New Mexico, 1965-69: U.S. Geol. Survey Prof. Paper 562-J, 49 p.
- Doyle, W. H., Jr., 1972, Sediment transport in a Mississippi River distributary-Bayou Lafourche, La.: U.S. Geol. Survey Water-Supply Paper 2008, 48 p.
- Dury, G. H., 1965, Theoretical implications of underfit streams, U.S. Geol. Survey Prof. Paper 452-C, 43 p.
- Folger, D. W., 1972, Characteristics of estuarine sediments of the United States: U.S. Geol. Survey Prof. Paper 742, 94 p.
- Hanson, R. L., and Dawdy, D. E., 1976, Accuracy of evapotranspiration rates determined by the water-budget method, Gila River flood plain, southeastern Arizona: U.S. Geol. Survey Prof. Paper 655-L, 35 p.
- Harbeck, G. E., Jr., 1966, Annual variability in lake evaporation: Internat. Assoc. Sci. Hydrology Pub. 70, p. 294-303.
- Harbeck, G. E., Jr., 1967, Status of evaporation measurements in the United States: Internat. Assoc. Sci. Hydrology Pub. 78, p. 285-291.
- Harbeck, G. E., Jr., and Meyers, J. S., 1970, Present day evaporation measurement techniques: Am. Soc. Civil Engineers Proc., v. 96, Jour. Hydraulics Div., no. HY 7, p. 1381-1390.
- Harbeck, G. E., Jr., Meyers, J. S., and Hughes, G. H., 1966, Effect of an increased heat load on the thermal structure and evaporation of Lake Colorado City, Texas: Texas Water Devel. Board Rept. 24, 37 p.
- Hardison, C. W., and Moss, M. E., 1972, Accuracy of low-flow characteristics estimated by correlation of base-flow measurements, with a section on Outline of derivations by E. J. Gilroy: U.S. Geol. Survey Water- Supply Paper 1542-B, p. B1-B55.

- Knochenmus, D. D., 1967, Shoreline features as indicators of high lake levels, in Geological Survey Research 1967, Chap. C: U.S. Geol. Survey Prof. Paper 575-C, p. C236-C241.
- Langbein, W. B., and Leopold, L. B., 1966, River meanders—theory of minimum variance: U.S. Geol. Survey Prof. Paper 422-H, 15 p.
- Lutz, G. A., Hubbell, D. W., and Stevens, H. H., Jr., 1975, Discharge and flow distribution, Columbia River estuary: U.S. Geol. Survey Prof. Paper 433-P, 31 p.
- Maddock, Thomas, Jr., 1969, The behavior of straight open channels with movable beds: U.S. Geol. Survey Prof. Paper 622-A, 70 p.
- McQuiry, R. S., 1973, Summary of turbulence data from rivers, conveyance channels, and laboratory flumes: U.S. Geol. Survey Prof. Paper 802-B, 66 p.
- Meade, R. H., 1969, Errors in using modern stream-load data to estimate natural rates of denudation: Geol. Soc. America Bull., v. 80, p. 1265-1274.
- Meade, R. H., and Emery, K. O., 1971, Sea level as affected by river runoff, eastern United States: Science, v. 173, p. 425-428.
- Rantz, S. E., 1972, Runoff characteristics of California streams: U.S. Geol. Survey Water-Supply Paper 2009-A, 38 p.
- Reed, L. A., 1976, Sediment characteristics of five streams near Harrisburg, Pa., before highway construction: U.S. Geol. Survey Water-Supply Paper 1796-M, 29 p.
- Schumm, S. A., 1967, Meander wavelength of alluvial rivers: Science, v. 157, p. 1549-1550.
- Simons, C. E., 1976, Sediment characteristics of streams in the eastern Piedmont and western Coastal Plain regions of North Carolina: U.S. Geol. Survey Prof. Paper 1798-O, p. 1-32.

C. Geochemical and geophysical processes

- Friedman, I., Smith, G. I., and Hardcastle, K. G., 1976, Studies of Quaternary saline lakes; II, Isotopic and compositional changes during desiccation of the brines in Owens Lake, California, 1969-1971: Geochim. Cosmochim. Acta, v. 40, no. 5, p. 501-511.
- Gold, L. W., and Lachenbruch, A. H., 1973, Thermal conditions in permafrost—A review of North American Literature, in Permafrost, North American contribution to the Second International Conference: Washington, D.C., Natl. Acad. Sci., p. 3-23.
- Lachenbruch, A. H., Greene, G. W., and Marshall, B.
   V., 1966, Permafrost and the geothermal regimes, in Wilimavsky, N. J., ed., Environment of the Cape Thompson region, Alaska: Oak Ridge, Tenn., U.S. Atomic Energy Comm., p. 149-163.
- Lachenbruch, A. H., and Marshall, B. V., 1969, Heat flow in the Arctic: Arctic, v. 22, p. 300-311.
- Marchand, D. E., 1974, Chemical weathering, soil development, and geochemical fractionation in a part of the White Mountains, Mono and Inyo Counties, Calif.: U.S. Geol. Survey Prof. Paper 352-J, p. 379-424.

Matsuo, Sadao, Friedman, Irving, and Smith, G. I., 1972, Studies of Quaternary saline lakes: I. Hydrogen isotope fractionation in saline minerals: Geochim. Cosmochim. Acta, v. 36, no. 4, p. 427-435.

Smith, P. B., and Emiliani, C., 1968, Oxygen isotopic analysis of some Recent tropical Pacific benthonic Foraminifera: Science, v. 160, no. 3834, p. 1335-1336.

D. Botanical and zoological indices

- Adam, D. P., and Mehringer, P. J., Jr., 1975, Modern pollen surface samples— An analysis of subsamples: Jour. Research, U.S. Geol. Survey, v. 3, no. 6, p. 733-736.
- Branson, F. A., and McQueen, I. S., 1970, Plant communities and associated soil and water factors on shale-derived soils in northeastern Montana: Ecology, v. 51, no. 3, p. 391-407.
- Branson, F. A., Miller, R. F., and McQueen, I. S., 1965, Plant communities and soil moisture relationships near Denver, Colorado: Ecology, v. 46, no. 3, p. 311-319.
- Hastings, J. R., and Turner, R. M., 1965, The changing mile-An ecological study of vegetation change with time in the lower mile of an arid and semiarid region: Tucson, Arizona Univ. Press, 317 p.
- Karlstrom, T. N. V., 1969, Introduction, and regional setting and geology, in Karlstrom, T. N. V., and Ball, George, eds., The Kodiak Island Refugium, Its geology, flora, fauna, and history: Toronto, Ryerson Press, p. 2-6, 20-54.
- McIntyre, I. G., and Pilkey, O. H., 1969, Tropical reef corals: Tolerance of low temperatures on the North Carolina continental shelf; Science, v. 166, no. 3903, p. 374-375.

E. Floods, landslides, and other natural hazards

- Bailey, J. F., Patterson, J. L., and Paulhus, J. L.
  H., 1975, Hurricane Agnes rainfall and floods:
  U.S. Geol. Survey Prof. Paper 924, 403 p.
- Burkham, D. E., 1970, Precipitation, stream flow and major floods at selected sites in the Gila River drainage basin above Coolidge Dam, Arizona: U.S. Geol. Survey Prof. Paper 655-B, 33 p.
- Burkham, D. E., 1976, Effects of changes in an alluvial channel on the timing, magnitude, and transformation of flood waves, southeastern Arizona: U.S. Geol. Survey Prof. Paper 655-K, 25 p.
- Campbell, R. H., 1975, Soil slips, debris flows, and rainstorms in the Santa Monica Mountains and vicinity, southern California: U.S. Geol. Survey Prof. Paper 851, 51 p.
- Chin, E. H., Skelton, John, and Guy, H. P., 1976, Mississippi River basin flood: Compilation and analyses of meteorologic, streamflow, and sediment data: U.S. Geol. Survey Prof. Paper 937, 137 p.
- Cooley, M. E., Aldridge, B. N., and Euler, R. C., 1977, Effects of the catastrophic flood of December 1966, north rim area, eastern Grand

Canyon, Arizona: U.S. Geol. Survey Prof. Paper 980, 43 p.

- Edelen, G. W., Jr., and Miller, J. G., 1976, Floods of March-April 1973 in Southeastern United States: U.S. Geol. Survey Prof. Paper 998, 283 p.
- Frank, David, Meier, M. F., and Swanson, D. A., 1977, Assessment of increased thermal activity at Mount Baker, Washington, March, 1975-March, 1976, with contributions by James W. Babcock, Marvin O. Fretwell, Steven D. Malone, Charles L. Rosenfeld, Ronald L. Shreve, and Ray E. Wilcox: U.S. Geol. Survey Prof. Paper 1022-A, p. 1-49.
- Frank, David, Post, Austin, and Friedman, J. D., 1975, Recurrent geothermally induced debris avalanches on Boulder Glacier, Mount Baker, Washington: Jour. Research, U.S. Geol. Survey, v. 3, no. 1, p. 77-87.
- Glancy, P. A., and Harmsen, Lynn, 1975, A hydrologic assessment of the September 14, 1974, flood in Eldorado Canyon, Nev.: U.S. Geol. Survey Prof. Paper 930, 28 p.
- Hansen, W. R., 1973, Effects of the May 5-6, 1973, storm in the greater Denver area, Colorado: U.S. Geol. Survey Circ. 689, 20 p.
- Helley, E. J., and LaMarche, V. C., Jr., 1973, Historic flood information for northern California streams from geological and botanical evidence: U.S. Geol. Survey Prof. Paper 485-E, 16 p.
- McKee, E. D., Crosby, E. J., and Berryhill, H. L., Jr., 1967, Flood deposits, Bijou Creek, Colorado, June 1965: Jour. Sed. Petrology, v. 37, p. 829-851.
- Nilsen, T. H., Taylor, F. A., and Brabb, E. E., 1976, Recent landslides in Alameda County, Calif. (1940-71): An estimate of economic losses and correlations with slope, rainfall, and ancient landslide deposit; U.S. Geol. Survey Bull. 1398, 21 p.
- Nilsen, T. H., Taylor, F. A., and Dean, R. M., 1976, Natural conditions that control landsliding in the San Francisco Bay region--An analysis based on data from the 1968-69 and 1972-73 rainy seasons: U.S. Geol. Survey Bull. 1424, 35 p.
- Nilsen, T. H., and Turner, B. L., 1975, Influence of rainfall and ancient landslide deposits on recent landslides (1950-71) in urban areas of Contra Costa County, Calif.: U.S. Geol. Survey Bull. 1388, 18 p.
- Post, Austin, and Mayo, L. R., 1971, Glacier dammed lakes and outburst floods in Alaska: U.S. Geol. Survey Hyd. Atlas 455, 3 sheets, 10 p.
- Reid, J. K., and others, 1975, Summary of floods in the United States during 1969: U.S. Geol. Survey Water-Supply Paper 2030, 173 p.
- Richardson, Donald, 1968, Glacier outburst floods in the Pacific Northwest: U.S. Geol. Survey Prof. Paper 600-D, p. 79-86.
- Rostvedt, J. O., and others, 1972, Summary of floods in the United States during 1968: U.S. Geol. Survey Water-Supply Paper 1970-B, 73 p.
- Schroeder, E. E., Grozier, R. U., Hahl, D. C., and Hulme, A. E., 1974, Floods of September-October 1967 in south Texas and northeastern Mexico: U.S. Geol. Survey Water-Supply Paper 1880-B, 111 p.

- Schwarz, F. K., Hughes, L. A., Hansen, E. M., Petersen, M. S., and Kelly, D. B., 1975, The Black Hills-Rapid City flood of June 9-10, 1972, a description of the storm and flood: U.S. Geol. Survey Prof. Paper 877, 47 p.
- Scott, K. M., and Gravlee, G. C., Jr., 1968, Flood surge on the Rubicon River, California—Hydrology, hydraulics, and boulder transport: U.S. Geol. Survey Prof. Paper 422-M, 40 p.
- Snipes, R. J., and others, 1974, Floods of June 1965 in Arkansas River basin, Colorado, Kansas, and New Mexico: U.S. Geol. Survey Water-Supply Paper 1850-D, 97 p.
- Stewart, J. H., and LaMarche, V. C., Jr., 1967, Erosion and deposition produced by the flood of December, 1964, on Coffee Creek, Trinity County, California: U.S. Geol. Survey Prof. Paper 422-K, 22 p.
- Williams, G. P., and Guy, H. P., 1973, Erosional and depositional aspects of Hurricane Camille in Virginia, 1969: U.S. Geol. Survey Prof. Paper 804, 80 p.

#### F. Surface and ground water

- Benson, M. A., and Carter, R. W., 1973, A national study of the streamflow data-collection program: U.S. Geol. Survey Water-supply Paper 2028, 44 p.
- James, I. C., II, Bower, B. T., and Matalas, N. C., 1975, Relative importance of variables in water resources planning, Selected works in water resources: Champaign, Ill., Internat. Water Resource Assoc., p. 221-229.
- Krimmel, R. M., and Tangborn, W. V., 1974, South Cascade Glacier, The moderating effect of glaciers on runoff: Western Snow Conf., 42d, Anchorage 1974, p. 9-13.
- Langbein, W. B., 1968, Hydrological bench marks, in Hydrological decade rept. 8: World Meteorol. Organization, 8 p.
- Leopold, L. B., 1964, Water in the world: UNESCO Courier, 17th year, July-Aug., p. 11-13.
- Leopold, L. B., 1972, Hydrologic research on instrumented watersheds: Internat. Assoc. Sci. Hydrol., no. 97, p. 135-150.
- Leopold, L. B., and Davis, K. S., 1966, Water: New York, Inc. (LIFE Sci. Library), 200 p.
- Leopold, L. B., and Tilson, Seymour, 1966, The water resource: Internat. Sci. and Technology, no. 55, p. 24-34.
- Luzier, J. E., and Skrivan, J. A., 1975, Digital-simulation and projection of water-level declines in basalt aquifers of the Odessa- Lind area, east-central Washington: U.S. Geol. Supply Water-Supply Paper 2036, 48 p.
- Mayo, L. R., Zenone, Chester, and Trabant, D. C., 1977, Reconnaissance hydrology of Portage Glacier Basin Alaska, 1972,: U.S. Geol. Survey Hyd. Inves. Atlas HA-583.
- Meier, M. F., 1969, Glaciers and water supply: Am. Water Works Assoc. Jour., v. 61, no. 1, p. 8-12.
- Rasmussen, L. S., and Tangborn, W. V., 1976, Hydrology of the North Cascades region, Washington: Part II. A proposed hydrometeorological streamflow prediction method: Water Resources Research, v. 12, no. 2, p. 187-202.

- Tangborn, W. V., and Rasmussen, L. A., 1977, Application of a hydrometeorological model to the South- Central Sierra Nevada of California: Jour. Research, U.S. Geol. Survey, v. 5, no. 1, p. 33-48.
- Winograd, I. J., and Thordarson, William, 1975, Hydrogeologic and hydrochemical framework, southcentral Great Basin, Nevada-California, with special reference to the Nevada test site: U.S. Geol. Survey Prof. Paper 712-C, 126 p.

G. Glaciers, snow pack and snow cover

- Dean, Willard, 1974, Maclure Glacier, California: Western Snow Conf., 42d, April 16-20, 1974, proc., p. 1-8.
- Krimmel, R. M., 1970, Gravimetric ice thickness determination, South Cascade Glacier, Washington: Northwest Sci., v. 44, no. 3, p. 147-153.
- Krimmel, R. M., Meier, M. F., and Tangborn, W. V., 1973, Water flow through a temperate glacier: The Role of Snow and Ice in Hydrology Symposium, Banff 1972, IAHS Pub. 107, v. 1, p. 353-370.
- Hamilton, T. D., 1965, Comparative glacier photographs from northern Alaska: Jour. Glaciology, v. 5, no. 40, p. 479-487.
- Hodge, S. M., 1974, Variations in the sliding of a temperate glacier: Jour. Glaciology, v. 13, no. 69, p. 349-369.
- Hodge, S. M., 1976, Direct measurements of basal water pressures—A pilot study: Jour. Glaciology, v. 16, no. 7, p. 205-218.
- Meier, M. F., 1973, Hydraulics and hydrology of glaciers with discussion: Internat. Assoc. Sci. Hydrol., no. 107, p. 353-370.
- Meier, M. F., 1974, New ways to monitor the mass and areal extent of snowcover, in Proceedings of the COSPAR Symposium on Approaches to Earth Survey Problems through Use of Space Techniques, Konstanz 1973: Berlin, Akad.—Verlag, p. 241-250.
- Meier, M. F., Alexander, R. H., and Campbell, W. J., 1966, Multispectral sensing tests at South Cascade Glacier, Washington: Symposium on remote sensing of environment (ONR and AFCRL), 4th, 1966, Proc., Michigan Univ., p. 145-159.
- Meier, M. F., Kamb, Barclay, Allen, C. R., and Sharp, R. P., 1974, Flow of Blue Glacier, Olympic Mountains, Washington: Jour. Glaciology, v. 13, no. 68, p. 187-212.
- Meier, M. F., and Post, Austin, 1969, What are glacier surges? <u>In</u> Seminar on the causes and mechanics of glacier surges, St. Hilaire, Quebec, 1968: Canadian Jour. Earth Sci., v. 6, no. 4, pt. 2, p. 807-816.
- Meier, M. F., and Tangborn, W. V., 1965, Net budget and flow of South Cascade Glacier, Washington (with French and German abstracts): Jour. Glaciology, v. 5, no. 41, p. 547-566.
- Meier, M. F., Tangborn, W. V., Mayo, L. R., and Post, Austin, 1971, Combined ice and water balances of Gulkana and Wolverine glaciers, Alaska, and South Cascade glacier, Washington, 1965 and 1966 hydrologic years: U.S. Geol. Survey Prof. Paper 715-A, 23 p.

- Post, A. S., 1965, Alaskan glaciers: Recent observations in respect to the earthquake-advance theory: Science, v. 148, p. 366-368.
- Post, Austin, 1967, Effects of the March 1964 Alaska earthquake on glaciers: U.S. Geol. Survey Prof. Paper 544-D, 42 p.
- Post, Austin, 1969, Distribution of surging glaciers in western North America: Jour. Glaciology, v. 8, no. 53, p. 229-240.
- Post, Austin, 1972, Periodic surge origin of folded medial moraines on Bering piedmont glacier, Alaska: Jour. Glaciology, v. 11, no. 62, p. 219-226.
- Post, Austin, 1975, Preliminary hydrography and historic terminal changes of Columbia Glacier, Alaska: U.S. Geol. Survey Hydrol. Inv. Atlas, Map HA-559, 3 sheets.
- Post, Austin, Richardson, Don, Tangborn, W. V., and Rosselot, F. L., 1971, Inventory of glaciers in the North Cascades, Washington: U.S. Geol. Survey Prof. Paper 705-A, 26 p.
- Richardson, Don, 1973, Effect of snow and ice on runoff at Mount Rainier, Washington, in The Role of Snow and Ice in Hydrology Symposium, Banff 1972: Internatl. Assoc. Hydrologic Sci., IAHS Pub. 107, v. 2, p. 1172-1185.
- Tangborn, W. V., 1966, Glacier mass budget measurements by hydrologic means: Water Resources Research, v. 2, no. 1, p. 105-110.
- Tangborn, W. V., 1968, Mass balances of some North Cascade glaciers as determined by hydrologic parameters, 1920-65: Internat. Assoc. Sci. Hydrol., Bern Gen. Assembly, Pub. 79, p. 267-274.
- Tangborn, W. V., Krimmel, R. M., and Meier, M. F., 1975, A comparison of glacier mass balance measurements by glaciologic, hydrologic and mapping methods, South Cascade Glacier, Washington: Internat. Assoc. Hydrol. Sci., Moscow Gen. Assembly 1971, IAHS-AISH Pub. 104, p. 185-196.
- Tangborn, W. V., and others, 1977, Combined ice and water balances of Maclure Glacier, California, South Cascade Glacier, Washington, and Wolverine and Gulkana Glaciers, Alaska, 1967 hydrologic year: U.S. Geol. Survey Prof. Paper 715-B, 20 p.
- Veatch, F. M., 1969, Analysis of a 24-year photographic record of Nisqually Glacier, Mount Rainier National Park: U.S. Geol. Survey Prof. Paper 631, 52 p.

#### H. Land use

- Jenner, C. B., 1977, Land use effects on the urban temperature field: A simulation experiment: U.S. Geol. Survey Prof. Paper, in press.
- Mansue, L. J., and Anderson, P. W., 1974, Effects of land use and retention practices on sediment yields in the Stony Brook basin, New Jersey: U.S. Geol. Survey Water-Supply Paper 1798-L, 33 p.
- Nicholas, F. W., and Lewis, J. E., 1978, Relationships between aerodynamic roughness and land use in Baltimore, Maryland: U.S. Geol. Survey Prof. Paper, in press.

- Pease, R. W., Jenner, C. B., and Lewis, J. E., 1978, The impact of land use on climate: An analysis of the Washington-Baltimore area that couples remote sensing with numerical simulation: U.S. Geol. Survey Prof. Paper, in press.
- Reed, W. E., and Lewis, J. E., 1978, Land use information and air quality planning: U.S. Geol. Survey Prof. Paper, in press.
- Wolman, M G.., and Schick, A. P., 1967, Effects of reconstruction on fluvial sediment, urban and suburban areas of Maryland: Water Resources Research, v. 3, p. 451-464.

#### I. Satellite imagery

- Alexander, R. H., Lewis, J. E., Lins, H. F., Jenner, C. B., Outcalt, S. I., and Pease, R. W., 1976, Applications of Skylab data to land use and climatological analysis, Final Report: U.S. Geol. Survey Skylab/EREP Inv. no. 469.
- Anderson, R. R., Carter, Virginia, and McGinness, John, 1973, Mapping Atlantic coastal marshlands, Maryland, Georgia, using ERTS-1 imagery: U.S. Natl. Aeronautics and Space Adm., Spec. Pub. no. 327, p. 603-613.
- Krimmel, R. M., and Meier, M. F., 1975, Glacier applications of ERTS images: Proc. Symposium on Remote Sensing in Glaciology, Cambridge, England, 1974: Jour. Glaciology, v. 15, no. 73, p. 391-402.
- Meier, M. F., 1973, Evaluation of ERTS imagery for mapping and detection of changes of snowcover on land and on glaciers: Symposium on Significant Results Obtained from ERTS-1, New Carrollton, Maryland, Proc., v. 1, p. 863-875.
- Meier, M. F., 1974, Applications of ERTS imagery to snow and glacier hydrology, in Proceedings of the COSPAR Symposium on Approaches to Earth Survey Problems Through Use of Space Techniques, Konstanz 1973: Berlin, Akad.-Verlag, p. 329-334.
- Meier, M. F., 1975, Application of remote sensing techniques to the study of seasonal snowcover, in Proceedings of the Symposium on Remote Sensing in Glaciology, Cambridge, England, 1974: Jour. Glaciology, v. 15, no. 73, p. 251-265.
- Meier, M. F., and Evans, W. E., 1975, Comparison of different methods for estimating snowcover in forested, mountainous basins using LANDSAT (ERTS) images: Workshop on Operational Applications of Satellite Snowcover Observations, Lake Tahoe, Aug. 18-20, 1975, U.S. Nat. Aeronaut. Space Admin. Spec. Pub.
- Morrison, R. B., and Cooley, M. E., 1973, Application of ERTS-1 multispectral imagery to monitoring the present episode of accelerated erosion in southern Arizona: U.S. Natl. Aeronaut. Space Admin. Spec. Pub. no. 327, p. 283-290.
- Morrison, R. B., and Cooley, M. E., 1973, Assessment of flood damage in Arizona by means of ERTS-1 imagery: U.S. Natl. Aeronautics and Space Adm. no. 327, p. 755-760.
- Morrison, R. B., and Hallberg, G. R., 1973, Mapping Quaternary landforms and deposits in the midwest and great plains by means of ERTS-1 multispectral imagery: U.S. Natl. Aeronautics and Space Adm.

Spec. Pub. no. 327, p. 353-361.

- Pease, R. W., Lewis, J. E., and Outcalt, S. I., 1976, Urban terrain climatology and remote sensing: Am. Geographers Annals, v. 66, no. 4, p. 557-569.
- Pease, R. W., and Nichols, D. A., 1976, Energy balance maps from remotely sensed imagery: Photogramm. Eng. and Remote Sensing, v. 42, no. 11, p. 1367-1373.
- Williams, R. S., Jr., and Carter, W. D., editors, 1976, A new window on our planet: U.S. Geol. Survey Prof. Paper 929, 362 p.

J. Climatology and meteorology

- Adam, D. P., 1973, Ice ages and the thermal equilibrium of the earth: Jour. Research, U.S. Geol. Survey, v. 1, p. 587-596.
- Adam, D. P., 1975, Ice ages and the thermal equilibrium of the earth, 11: Quaternary Research, v. 5, p. 161-171.
- Adam, D. P., 1975, The tropical cyclone as a global climatic stabilizing mechanism: Geology, November, 1975, p. 625-626.
- Ferrians, O. J., Jr., 1965, Permafrost map of Alaska: U.S. Geol. Survey Misc. Geol. Inv. Map I-445, scale 1:2,500,000.
- Friedman, Irving, and Smith, G. I., 1970, Deuterium content of snow cores from Sierra Nevada area: Science, v. 169, p. 467-470.
- Friedman, Irving, and Smith, G. I., 1972, Deuterium content of snow as an index to winter climate in the Sierra Nevada area: Science, v. 176, p. 790-793.
- Giusti, E. V., and Lopez, M. A., 1967, Climate and stream flow of Puerto Rico: Caribbean Jour. Sci., v. 7, p. 87-93.
- Hamilton, T. D., 1965, Alaskan temperature fluctuations and trends; Analysis of recorded data: Arctic, v. 18, p. 105-117.
- Kaye, C. A., and Stuckey, G. W., 1973, Modal tidal cycle of 18.6 year—Its importance in sea-level curves of the east coast of the United States and its value in explaining long-term sea level changes: Geology, v. 1, p. 141-144.
- Meier, M. F., 1965, Glaciers and climate, in Wright, H. E. and Frey, D. G., eds., The Quaternary of the Unites States: Princeton, N. J., Princeton Univ. Press, p. 795-805.
- Péwé, T. L., 1966, Paleoclimatic significance of fossil ice wedges: Biul. Peryglacjalny, no. 15, p. 65-72.
- Péwé, T. L., 1966, Permafrost and its effect on life in the North: Oregon State Univ. Press, 40 p.
- Péwé, T. L., 1973, Ice wedge casts and past permafrost distribution in North America: Geoforum, no. 15, p. 15-26.
- Péwé, T. L., and Reger, R. D., 1972, Modern and Wisconsinan snowlines in Alaska: Proc. Internat. Geol. Cong. programme, no. 24, p. 187-197.

#### **II. SHORT-TERM CHANGES IN CLIMATE**

A. Stratigraphic records--glacial

- Carrara, P. E., 1975, The ice-cored moraines of the Akudnirmuit Glacier, Cumberland Peninsula, Baffin Island, N.W.T., Canada: Arctic and Alpine Research, v. 7, p. 61-67.
- Carrara, P. E., and Andrews, J. T., 1972, The Quaternary history of northern Cumberland Peninsula, Baffin Island, N.W.T., Part 1; The late- and Neoglacial deposits of Akudnirmuit and Boas Glaciers: Canadian Jour. Earth Sci., v. 9, p. 403-414.
- Carrara, P. E., and Andrews, J. T., 1975, Holocene glacial/periglacial record, northern San Juan Mountains, southwestern Colorado: Zeitschr. Gletscherlennde und Glazialgeologie, v. 11, p. 155-174.
- Koteff, Carl, 1974, The morphologic sequence concept and deglaciation of southern New England: Chap.
  4, in Coates, D. R., ed., Glacial geomorphology: Binghamton, New York, State Univ. N.Y. Pubs. in Geomorphology, p. 121-144.
- Madole, R. G., 1972, Neoglacial facies in the Colorado front range; Arctic and Alpine Research, v. 4, no. 2, p. 119-130.
- Ovenshine, A. T., 1967, Provenance of recent glacial ice in lower Glacial Bay, southeastern Alaska, in Geological Survey research 1967, Chap. D: U.S. Geol. Survey Prof. Paper 575-D, p. D198-D202.
- Sigafoos, R. S., and Hendricks, E. L., 1972, Recent activity of glaciers of Mount Rainier, Washington: U.S. Geol. Survey Prof. Paper 387B, 24 p.

B. Stratigraphic records--nonglacial

- Ahlbrandt, T. S., 1974, Dune stratigraphy, archaeology, and the chronology of the Killpecker Dune field, in Wilson, Michael, ed., Applied geology and archaeology: The Holocene history of Wyoming: Wyoming Geol. Survey Rept. Inv. 10, p. 51-57.
- Bouma, A. H., and Bryant, W. R., 1969, Rapid delta growth in Matagorda Bay, Texas, in Coastal lagoons, a symposium—UNAM-UNESCO, Mexico, D.F., 1967 (A. Ayala Castanares and F. B. Phleger, eds.): Mexico, D.F., Univ. Nac. Autonoma Mexico, p. 171-189.
- Brice, J. C., 1966, Erosion and deposition in the loess-mantled Great Plains, Medicine Creek drainage basin, Nebraska: U.S. Geol. Survey Prof. Paper 352-H, p. 255-339.
- Denny, C. S., 1965, Alluvial fans in the Death Valley region, California and Nevada: U.S. Geol. Survey Prof. Paper 466, 62 p.
- Detterman, R. L., 1970, Early Holocene warm interval in northern Alaska: Arctic, v. 23, no. 2, p. 130-132.
- Detterman, R. L., Reed, B. L., and Rubin, Meyer, 1965, Radiocarbon dates from Iliamna Lake, Alaska, in Geological Survey Research 1965: U.S. Geol. Survey Prof. Paper 525-D, p. D34-D36.
- Fornald, A. T., 1965, Recent history of the upper Tanana River lowland, Alaska: U.S. Geol. Survey Prof. Paper 525-C, p. 124-127.

Hopkins, D. M., 1965 Chetvertichnye morskie transgressii Alyaska (with English abs.), in F.
G. Markov and others, eds., Anthropogene period in the Arctic and subarctic: Nancho-Issled. Inst. Geologii Arktiki Trudy, v. 143, p. 131-154.

Karlstrom, T. N. V., Gumerman, G. J., and Euler, R. C., 1974, Paleoenvironmental and cultural changes in the Black Mesa region, northeastern Arizona: Geol. Soc. America Rocky Mtn. Sec. Guidebook no. 27, p. 768-792.

McCulloch, David and Hopkins, D. M., 1966, Evidence for an early Recent warm interval in northwestern Alaska: Geol. Soc. America Bull., v. 77, no. 10, p. 1089-1107.

McKee, E. D., and Moiola, R. J., 1975, Geometry and growth of the White Sands dune field, New Mexico: Jour. Research, U.S. Geol. Survey, v. 3, no. 1, p. 59-66.

- Scott, K. M., 1973, Scour and fill in Tujunga Wash—A fanhead valley in urban southern California—1969: U.S. Geol. Survey Prof. Paper 732-B, 29 p.
- Thorson, R. M., and Hamilton, T. D., 1977, Geology of the Dry Creek site; a stratified early man site in interior Alaska: Quaternary Research, v. 7, p. 149-176.

C. Geomorphic records

- Burkham, D. E., 1972, Channel changes of the Gila River in Safford Valley, Arizona, 1846-1970: U.S. Geol. Survey Prof. Paper 655-G, 24 p.
- Bull, W. B., 1965, The Tumey Gulch fanhead trench, western Fresno County, California, in Guidebook for Field Conference 1, Northern Great Basin and California-Internat. Assoc. Quaternary Research, 7th Cong., U.S.A.: Lincoln, Nebr., Nebraska Acad. Sci., p. 137-139.
- Bull, W. B., 1968, Alluvial fans: Jour. Geol. Education, v. 16, no. 3, p. 101-106.
- Dickinson, R. G., 1965, Landslide origin of the type Cerro Till, southwestern Colorado, in Geological Survey Research 1965: U.S. Geol. Survey Prof. Paper 525-C, p. C147-C151.

Foster, H. L., and Holmes, G. W., 1965, A large transitional rock glacier in the Johnson River area, Alaska Range, in Geological Survey Research 1965: U.S. Geol. Survey Prof. Paper 525-B, p. B112-B116.

- Hack, J. T., 1965, Postglacial drainage evolution and stream geometry in the Ontonagan area, Michigan: U.S. Geol. Survey Prof. Paper 504-B, 40 p.
- Holmes, G. W., Foster, H. L., and Hopkins, D. M., 1966, Distribution and age of the Pingos of interior Alaska, in Proceedings of International Conference on permafrost, Lafayette, Indiana, 1963: Washington, D.C., Natl. Acad. Sci.- Natl. Res. Council Pub. 1287, p. 88-93.

Holmes, G. W., Hopkins, D. M., and Foster, H. L., 1968, Pingos in central Alaska: U.S. Geol. Survey Bull. 1241-H, 40 p.

Krinsley, D. B., 1968, Geomorphology of three Kavirs in northern Iran, in Neal, J. T., ed., Playa surface morphology: Miscellaneous Investigations: Bedford, Mass., Air Force Cambridge Res. Labs., Environ., Res. Papers 283, p. 105-130. D. Hydrologic and sea-level records

- Helley, E. J., and LaMarche, V. C., Jr., 1968, December 1964, A 400-year flood in northern California, in Geological Survey Research 1968, Chap. D: U.S. Geol. Survey Prof. Paper 600-D, p. D34-D37.
- Scholl, D. W., Craighead, F. C., Sr., and Stuiver, Minze, 1969, Florida submergence curve revised: Its relation to coastal sedimentation rates: Science, v. 163, p. 562-564.

Schumm, S. A., 1968, River adjustment to altered hydrologic regimen— Murrumbridgee River and paleochannels, Australia: U.S. Geol. Survey Prof. Paper 598, 65 p.

Shepart, F. P., Curray, J. R., Newman, W. A., Bloom, A. L., Newell, N. D., Tracey, J. I., Jr., and Vech, H. H., 1967, Holocene changes in sea level: Evidence in Micronesia: Science, v. 157, p. 542-544.

Wait, R. L., 1968, Submergence along the Atlantic coast of Georgia, in Geological Survey research 1968, Chap. D: U.S. Geol. Survey Prof. Paper 600-D, p. 38-41.

Van Denburgh, A. S., 1975, Solute balance at Abert and Summer Lakes, southcentral Oregon: U.S. Geol. Survey Prof. Paper 502-C, 29 p.

E. Biological records

- Adam, D. P., 1967, Late-Pleistocene and recent palynology in the central Sierra Nevada, California, in Quaternary paleocology-Internat. Assoc. Quaternary Research, 7th Cong., 1965, Proc., V. 7: New Haven, Conn., Yale Univ. Press, p. 275-301.
- Adam, D. P., 1975, A late Holocene pollen record from Pearson's Pond, Weeks Creek landslide, San Francisco Peninsula, California: Jour. Research U.S. Geol. Survey, v. 3, no. 6, p. 721-731.
- Andrews, J. T., Carrara, P. E., King, F. B., and Stuckenrath, R., 1975, Holocene environmental changes in the alpine zone, northern San Juan Mountains, Colorado: Evidence from bog stratigraphy and palynology: Quaternary Research, v. 5, p. 173-197.
- Bukry, David, 1970, Coccolith intrusion in the Black Sea since the Ice Age: Oceanus, v. 15, no. 4, p. 21-22.
- Carrara, P. E., and Andrews, J. T., 1973, Problems and application of lichenometry to geomorphic studies, San Juan Mountains, Colorado: Arctic and Alpine Research, v. 5, p. 373-384.
- Hastings, J. R., and Turner, R. M., 1965, The changing mile: Tucson, Arizona Univ. Press, 317 p.
- LaMarche, V. C., Jr., 1966, An 800-year history of stream erosion as indicated by botanical evidence, in Geological Survey research 1966: U.S. Geol. Survey Prof. Paper 550-D, p. D83-D86.
- Post, A., and Streveler, G., 1976, The tilted forest; glaciological-geologic implications of vegetated neoglacial ice at Lituya Bay, Alaska: Quaternary Research, v. 6, no. 1, p. 111-117.

Sercelj, Alojz, and Adam, D. P., 1975, A late Holocene pollen diagram from near Lake Tahoe, Eldorado County, California: Jour. Research U.S. Geol. Survey, v. 3, no. 6, p. 737-745.

- Sigafoos, R. S., and Hendricks, E. L., 1969, The time interval between stabilization of Alpine Glacial deposits and establishment of tree seedings: U.S. Geol. Survey Prof. Paper 650-B, p. B89-B93.
- Sigafoos, R. S., and Sigafoos, M. D., 1966, Flood history told by tree growth: Nat. History, v. 75, no. 7, p. 50-55.
- Turner, R. M., 1974, Quantitative and historical evidence of vegetation changes along the upper Gila River, Arizona: U.S. Geol. Survey Prof. Paper 655-H, 20 p.
- Williams, A. S., 1975, Late-glacial-postglacial vegetational history of the Pretty Lake region, northeastern Indiana: U.S. Geol. Survey Prof. Paper 686-B, 23 p.

#### **III. LONG-TERM CHANGES IN CLIMATE**

A. Quaternary glacial deposits--Alaska

- Detterman, R. L., and Reed, B. L., 1973, Surficial deposits of the Iliamna quadrangle, Alaska: U.S. Geol. Survey Bull. 1368-A, 64 p.
- Fernald, A. T., 1965, Glaciation in the Nabesna River area, upper Tanana River valley, Alaska, in Geological Survey research 1965: U.S. Geol. Survey Prof. Paper 525-C, p. C120-C123.
- Ferrians, O. J., Jr., and Nichols, D. R., 1965, Resume of Quaternary geology of the Copper Riiver basin, in Guidebook for Field Conference F. Central and south central Alaska—Internat. Assoc. Quaternary Research, 7th Cong., U.S.A., 1965: Nebraska Acad. Sci., p. 93-114.
- Hamilton, T. D., 1969, Glacial geology of the lower Alatna Valley, Brooks Range, Alaska, in Schumm, S. A., and Bradley, W. C., eds., United States contributions to Quaternary research: Geol. Soc. America, Spec. Paper 123, p. 181-223.
- Hamilton, T. D., and Porter, S. C., 1975, Itkillik Glaciation in the Brooks Range, Alaska: Quaternary Research, v. 5, p. 471-497.
- Holmes, G. W., and Lewis, C. R., 1965, Quaternary geology of the Mount Chamberlin area, Brooks Range, Alaska: U.S. Geol. Survey Bull. 1201-B, 32 p.
- Hopkins, D. M., and Einarsson, Thorleifur, 1966, Pleistocene glaciation on St. George, Pribilof Islands: Science, v. 152, no. 3720, p. 343-345.
- Karlstrom, T. N. V., 1965, Resume of the Quaternary geology of the Upper Cook Inlet area and Matanuska River valley, in Guidebook for Field Conference F, Central and south central Alaska--Internat. Assoc. Quaternary Research, 7th Cong., U.S.A., 1965: Lincoln, Nebr., Nebraska Acad. Sci., p. 114-141.
- McCulloch, D. S., 1967, Quaternary geology of the Alaskan shore of Chukchi Sea, in Hopkins, D. M., ed., The Berring land bridge: Stanford, Calif., Stanford Univ. Press, p. 91-120.
- Péwé, T. L., 1965, Resume of Quaternary geology of the Delta River area, Alaska Range, in Guidebook for Field Conference F, Central and south central Alaska--Internat. Assoc. Quaternary Research, 7th Cong., U.S.A., 1965: Lincoln, Nebr., Nebraska Acad. Sci., p. 55-93.

- Péwé, T. L., 1965, Resume of the Quaternary geology of the Fairbanks area, in Guidebook for Field Conference F, Central and south central Alaska--Internat. Assoc. Quaternary Research, 7th Cong., U.S.A., 1965: Lincoln, Nebr., Nebraska Acad. Sci., p. 6-36.
- Péwé, T. L., Burbank, Lawrence, and Mayo, L. R., 1967, Multiple glaciation of the Yukon-Tanana upland, Alaska: U.S. Geol. Survey Misc. Geol. Inv. Map 1-507.
- Sainsbury, C. L., 1967, Quaternary geology of western Seward Peninsula, Alaska, in Hopkins, D. M., ed., The Bering Land Bridge: Stanford, Calif., Stanford Univ. Press, p. 121-143.
- Sainsbury, C. L., 1967, Upper Pleistocene features in the Bering Strait area, in Geological Survey research 1967, Chap. D: U.S. Geol. Survey Prof. Paper 575-D, p. D203-D213.
- Trainer, F. W., and Waller, R. M., 1965, Subsurface stratigraphy of glacial drift at Anchorage, Alaska: U.S. Geol. Survey Prof. Paper 525-D, p. 167-174.
- Yeend, Warren, 1971, Glaciation of the Ray Mountains, Central Alaska: U.S. Geol. Survey Prof. Paper 750-D, p. 122-126.

B. Quaternary glacial deposits--western U.S.

- Armstrong, J. R., Crandell, D. R., Easterbrook, D. J., and Noble, J. B., 1965, Late Pleistocene stratigraphy and chronology in southwestern British Columbia and northwestern Washington: Geol. Soc. America Bull., v. 76, no. 3, p. 321-330.
- Crandell, D. R., 1967, Glaciation at Wallowa Lake, Oregon, in Geological Survey research 1967, Chap. C: U.S. Geol. Survey Prof. Paper 575-C, p. C145-C153.
- Crandell, D. R., 1969, Surficial geology of Mount Rainier National Park, Washington: U.S. Geol. Survey Bull. 1288, 41 p.
- Crandell, D. R., 1969, The geologic story of Mount Rainier: U.S. Geol. Survey Bull. 1292, 43 p.
- Crandell, D. R., Mullineaux, D. R., and Waldron, H. H., 1965, Day 7, September 12, in Guidebook for Field Conference J, Pacific Northwest-Internat. Assoc. Quaternary Research, 7th Cong., U.S.A.: Lincoln, Nebr., Nebraska Acad. Sci., p. 51-59.
- Crandell, D. R., and Miller, R. D., 1974, Quaternary stratigraphy and extent of glaciation in the Mount Rainier region, Washington: U.S. Geol. Survey Prof. Paper 847, 59 p.
- Easterbrook, D. J., Crandell, D. R., and Leopold, E.
  B., 1967, Pre-Olympia Pleistocene stratigraphy and chronology in the central Puget Lowland, Washington: Geol. Soc. America Bull., v. 78, no. 1, p. 13-20.
- Janda, R. J., 1965, Minaret Summit, in Guidebook for Field Conference II, Northern Great Basin and California--Internat. Assoc. Quaternary Research, 7th Cong., U.S.A., 1965: Lincoln, Nebr., Nebraska Acad. Sci., p. 89-91.

- Janda, R. J., and Wahrhaftig, Clyde, 1965, Minerat Summit to Convict Lake, in Guidebook for Field Conference I, Northern Great Basin and California— Internat. Assoc. Quaternary Research, 7th Cong., U.S.A., 1965: Lincoln, Nebr., Nebraska<sup>-</sup>Acad. Sci., p. 91-93.
- LaMarche, V. C., Jr., 1965, Distribution of Pleistocene glaciers in the White Mountains of California and Nevada, in Geological Survey research 1965: U.S. Geol. Survey Prof. Paper 525-C, p. C144-C146.
- Madole, R. F., 1969, Pinedale and Bull Lake glaciation in upper St. Urain drainage basin, Boulder County, Colorado: Arctic and Alpine Research, v. 1, p. 279-287.
- Madole, R. F., 1976, Bog stratigraphy, radiocarbon dates, and Pinedale to Holocene glacial history in the Front Range, Colorado: Jour. Research, U.S. Geol. Survey, v. 4, no. 2, p. 163-169.
- Madole, R. F., 1976, Glacial geology of the Front Range, Colorado, in Mahoney, W. C., ed., Quaternary stratigraphy of North America: Stroudsburg, Pa., Dowden, Hutchinson, and Ross, p. 297-318.
- Matthes, F. E., 1965, Glacial reconnaissance of Sequoia National Park, California: U.S. Geol. Survey Prof. Paper 504-A, 58 p.
- Mullineaux, D. R., Waldron, H. H., and Rubin, Meyer, 1965, Stratigraphy and chronology of late interglacial and early Vashon glacial time in Seattle area, Washington: U.S. Geol. Survey Bull. 1194-O, 10 p.
- Richmond, G. M., 1965, Quaternary stratigraphy of the Durango area, San Juan Mountains, Colorado, in Geological Survey research 1965: U.S. Geol. Survey Prof. Paper 525-C, p. C137-C143.
- Richmond, G. M., 1969, Development and stagnation of the last Pleistocene icecap in the Yellowstone Lake Basin, Yellowstone National Park, U.S.A.: Eiszetalter u. Gegewart, v. 20, p. 196-203.
- Richmond, G. M., 1975, A partial Quaternary chronology from Yellowstone National Park, in Report 2 on the session in Salzburg, Austria: Intern. Geol Correlation Prog., Project 73/1/24, Quaternary glaciations in the Northern Hemisphere, p. 144-147.
- Richmond, G. M., 1976, Pleistocene stratigraphy and chronology in the mountains of western Wyoming, in Mahoney, W. C., ed., Quaternary stratigraphy of North America: Stroudsburg, Pa., Dowden, Hutchinson, and Ross, p. 353-379.
- Richmond, G. M., 1976, Surficial geologic history of the Canyon Village quadrangle, Yellowstone National Park, Wyoming, for use with Map I-652: U.S. Geol. Survey Bull. 1427, 35 p.
- Richmond, G. M., Fryxell, Roald, Neff, G. E., and
  Weis, P. L., 1965, The Cordilleran Ice Sheet of the Northern Rocky Mountains, and related Quaternary history of the Columbia Plateau, in The Quaternary of the United States: Princeton, N. J., Princeton Univ. Press, p. 231-242.
- Richmond, G. M., and Murphy, J. F., 1965, Geologic map of the Bull Lake East quadrangle, Fremont County, Wyoming: U.S. Geol. Survey Geol. Quad. Map GQ-431.
- Richmond, G. M., Murphy, J. F., and Denson, N. M., 1965, Glacial chronology of the Wind River

Mountains, Pt. C in Guidebook for Field Conference E, Northern and Middle Rocky Mountains—Internat. Assoc. Quaternary Research, 7th Cong., U.S.A., 1965: Lincoln, Nebr., Nebraska Acad. Sci., p. 28-37.

- Richmond, G. M., and Pierce, K. L., 1971, Surficial geologic map of the Mount Hancock quadrangle, Yellowstone Park and adjoining area, Wyoming: U.S. Geol. Survey Misc. Geol. Inv. Map I-636, scale 1:62,500.
- Schmidt, D. L., and Mackin, J. H., 1970, Quaternary geology of Long and Bear Valleys, west-central Idaho: U.S. Geol. Survey Bull. 1311-A, 22 p.
- Witkind, I. J., 1975, A proposed glacial history of the Henrys Lake basin, Idaho: Jour. Research, U.S. Geol. Survey, v. 3, p. 67-76.
- Yeend, W. E., 1969, Quaternary geology of the Grand and Battlement Mesas area, Colorado: U.S. Geol. Survey Prof. Paper 617, 50 p.

C. Quaternary glacial deposits--northeastern U.S.

- Denny, C. S., 1974, Pleistocene geology of the northeast Adirondack region, New York: U.S. Geol. Survey Prof. Paper 786, 50 p.
- Eschmann, D. F., 1966, Surficial geology of the Athol quadrangle, Worcester and Franklin Counties, Massachusetts: U.S. Geol. Survey Bull. 1163-C, 20 p.
- Huber, N. K., 1973, Glacial and postglacial geologic history of Isle Royale National Park, Michigan: U.S. Geol. Survey Prof. Paper 754-A, 15 p.
- Kaye, C. A., 1964, Illinoian and early Wisconsin moraines of Martha's Vineyard, Massachusetts, in Geological Survey research 1964: U.S. Geol. Survey Prof. Paper 501-C, p. C140-C143.
- Kaye, C. A., 1964, Outline of Pleistocene geology of Martha's Vineyard, Massachusetts, in Geological Survey research 1964: U.S. Geol. Survey Prof. Paper 501-C, p. C134-C139.
- Leighton, M. M., and Ray, L. L., 1965, Glacial deposits of Nebraskan and Kansan age in northern Kentucky, in Geological Survey research 1965: U.S. Geol. Survey Prof. Paper 525-B, p. B126-B131.
- Pettyjohn, W. A., 1967, Multiple drift sheets in southwestern Ward County, North Dakota, <u>in</u> Glacial geology of the Missouri Coteau and adjacent areas: North Dakota Geol. Survey Misc. Ser. 30, p. 123-130.
- Ray, L. L., 1966, Pre-Wisconsin glacial deposits in northern Kentucky, in Geological Survey research 1966: U.S. Geol. Survey Prof. Paper 550-B, p. B91-B94.
- Ray, L. L., 1969, Glacial erratics and the problem of glaciation in northeast Kentucky and southeast Ohio--a review and suggestion: U.S. Geol. Survey Prof. Paper 650-D, p. 195-199.
- Winter, T. C., 1971, Sequence of glaciation in the Mesabi-Vermillion Iron Range area, northeastern Minnesota: U.S. Geol. Survey Prof. Paper 750-C, p. 82-88.

D. Quaternary nonglacial deposits and features

- Adam, D. P., 1973, Early Pleistocene(?) pollen spectra from near Lake Tahoe, California: Jour. Research, U.S. Geol. Survey, v. 1, no. 6, p. 691-693.
- Adam, D. P., 1976, Hudson Bay, Lake Zissaga, and the growth of the Laurentide Ice Sheet: Nature, v. 261, p. 679-680.
- Andrews, G. W., 1965, Late Quaternary geologic history of the lower Chippewa Valley, Wisconsin: Geol. Soc. America Bull., v. 76, no. 1, p. 113-124.
- Baker, C. H., Jr., 1966, The Milnor channel, an ice-marginal course of the Sheyenne River, North Dakota, in Geological Survey research 1966: U.S. Geol. Survey Prof. Paper 550-B, p. B77-B79.
- Baker, C. H., Jr., 1967, New observations on the Sheyenne delta of glacial Lake Agassiz, in Geological Survey research 1967, Chap. B: U.S. Geol. Survey Prof. Paper 575-B, p. B62-B68.
- Baker, R. G., 1976, Late Quaternary vegetation history of the Yellowstone Lake Basin, Wyoming: U.S. Geol. Survey Prof. Paper 729-E, 48 p.
- Bright, R. C., Rubin, Meyer, Goode, H. D., Morrison, R. B., Eardley, A. J., and Richmond, G. M., 1965, Lake Bonneville, Pt. H, in Guidebook for Field Conference E, Northern and Middle Rocky Mountains-Internat. Assoc. Quaternary Research, 7th Cong., U.S.A., 1965: Lincoln, Nebr., Nebraska Acad. Sci., p. 104-117.
- Casteel, R. W., Adam, D. P., and Sims, J. D., 1977, Late-Pleistocene and Holocene remains of <u>Hysterocarpus traski</u> (Tule Perch) from Clear Lake, California, and inferred Holocene temperature fluctuations: Quaternary Research, v. 7, p. 133-143.
- Croft, M. G., 1968, Geology and radiocarbon ages of late Pleistocene lacustrine deposits, southern part of San Joaquin Valley, California, in Geological Survey research 1968, Chap. B: U.S. Geol. Survey Prof. Paper 600-B, p. B151-B156.
- Croft, M. G., and Wahrhaftig, Clyde, 1965, General geology of the San Joaquin Valley, in Guidebook for Field Conference I, Northern Great Basin and California—Internat. Assoc. Quaternary Research, 7th Cong., U.S.A., 1965: Lincoln, Nebr., Nebraska Acad. Sci., p. 133-137.
- Emery, K. O., Wigley, R. L., and Rubin, Meyer, 1965, A submerged peat deposit off the Atlantic coast of the United States: Limnology and Oceanography (Alfred C. Redfield 75th Anniversary Volume), v. 10, supp., p. R97-R102.
- Fryxell, Roald, Richmond, G. M., Malde, H. E., Trimble, D. E., Bright, R. C., and Rubin, Meyer, 1965, The canyons of western Idaho, the Snake River Plain and the Bonneville flood, Pt. G in Guidebook for Field Conference E, Northern and Middle Rocky Mountains—Internat. Assoc. Quaternary Research, 7th Cong., U.S.A., 1965: Lincoln, Nebr., Nebraska Acad. Sci., p. 90-104.
- Hawley, J. W., Bachman, G. O., and Manley, K., 1976, Quaternary stratigraphy in the Basin and Range and Great Plains Provinces, New Mexico and western Texas, in Mahoney, W. C., ed., Quaternary stratigraphy of North America: Stroudsburg, Pa., Dowden, Huchinson, and Ross, p. 235-274.

- Herrick, S. M., 1965, A subsurface study of Pleistocene deposits in coastal Georgia: Georgia Geol. Survey Inf. Circ. 31, 8 p.
- Hopkins, D. M., 1967, Quaternary marine transgressions in Alaska, in Hopkins, D. M., ed., The Bering Land Bridge: Stanford, Calif., Stanford Univ. Press, p. 47-90.
- Hopkins, D. M., 1973, Sea level history in Beringia during the past 250,000 years: Quaternary Research, v. 3, p. 520-540.
- Janda, R. J., 1965, Great soil groups on the west slope of the central Sierra Nevada, California, in Guidebook for Field Conference I, Northern Great Basin and California-Internat. Assoc. Quaternary Research, 7th Cong., U.S.A., 1965: Lincoln, Nebr., Nebraska Acad. Sci., p. 121-123.
- Janda, R. J., 1965, Quaternary alluvium near Friant, California, in Guidebook for Field Conference I, Northern Great Basin and California-Internat. Assoc. Quaternary Research, 7th Cong., U.S.A., 1965: Lincoln, Nebr., Nebraska Acad. Sci., p. 128-133.
- Janda, R. J., and Croft, M. G., 1967, The stratigraphic significance of a sequence of noncalcic brown soils formed on the Quaternary alluvium of the northeastern San Joaquin Valley, California, in Morrison, R. B., and Wright, H. E., Jr., eds., Quaternary soils: Internat. Assoc. Quaternary Research, 7th Cong., U.S.A., Proc., v. 9, p. 158-190.
- Karlstrom, T. N. V., 1976, Quaternary and upper Tertiary time-stratigraphy of the Colorado Plateaus, continental correlations, and some paleoclimatic implications, in Mahaney, W. C., ed., Quaternary stratigraphy of North America: Stroudsburg, Pa., Dowden, Hutchinson, and Ross, p. 275-282.
- Knox, A. S., 1966, The Walker interglacial swamp, Washington, D.C.: Washington Acad. Sci. Jour., v. 56, no. 1, p. 1-8.
- Knox, A. S., 1969, Glacial age marsh, Lafayette Park, Washington, D.C.: Science, v. 165, no. 3895, p. 795-797.
- Krinsley, D. B., 1970, A geomorphological and paleoclimatological study of the playas of Iran--Air Force Cambridge Research Lab. Contract No. PRO CP 70-800 (AFCRL-70-0503), Final Rept., Pts. 1-2: U.S. Government Printing Office, 486 p.
- Lajoie, K. R., Helley, E. J., Nichols, D. R., and Burke, D. B., 1974, Geologic map of unconsolidated and moderately consolidated deposits of San Mateo County, California: San Francisco Bay Region Environmental Resources Planning Study, Basic data Contr., no. 68.
- Madole, R. F., and Bachhuber, F. W., 1973, Geomorphology, palynology, and paleomagnetic record of glacial Lake Delvin, front range: Geol. Soc. America, Rocky Mountain Sec., 26th Ann. Mtg., Guidebook for Field Trip no. 1, 25 p.
- Malde, H. E., 1965, Snake River Plain, in Wright, H. E., and Frey, D. G., eds., The Quaternary of the United States: Princeton, N.J., Princeton Univ. Press, p. 255-263.
- Malde, H. E., 1968, The catastrophic late Pleistocene Bonneville flood in the Snake River plain, Idaho: U.S. Geol. Survey Prof. Paper 596, 52 p.

- Malde, H. E., and Cox, Allan, 1971, History of Snake River Canyon indicated by revised stratigraphy of Snake River Group near Hagerman and King Hill, Idaho: U.S. Geol. Survey Prof. Paper 644-F, 21 p.
- Malde, H. E., and VanHorn, Richard, 1965, Stratigraphy, soils, and geomorphology of the nonglacial Quaternary deposits between Boulder and Golden, Colorado, Trip 8, in Guidebook for one-day field conferences, Boulder area, Colorado—Internat. Assoc. Quaternary Research, 7th Cong., U.S.A., 1965: Lincoln, Nebr., Nebraska Acad. Sci., p. 40-47.
- McCulloch, D. S., Taylor, Dwight, and Rubin, Meyer, 1965, Stratigraphy, nonmarine mollusks and radiometric dates from Quaternary deposits in the Kotzebue Sound area, western Alaska: Jour. Geology, v. 73, no. 3, p. 442-453.
- Minard, J. P., 1966, Sandblasted blocks on a hill in the coastal plain of New Jersey: U.S. Geol. Survey Prof. Paper 550-B, p. 87-90.
- Mixon, R. B., and Pilkey, O. H., 1976, Reconnaissance geology of the submerged and emerged Coastal Plain Province, Cape Lookout area, North Carolina: U.S. Geol. Survey Prof. Paper 859, 45 p.
- Morrison, R. B., 1965, Lake Bonneville-Quaternary stratigraphy of eastern Jordan Valley, south of Salt Lake City, Utah: U.S. Geol. Survey Prof. Paper 477, 80 p.
- Morrison, R. B., 1965, New evidence on Lake Bonneville stratigraphy and history from southern Promontory Point, Utah, in Geological Survey research 1965: U.S. Geol. Survey Prof. Paper 525-C, p. C110-C119.
- Morrison, R. B., 1965, Salt Lake City to Little Cottonwood area and return, in Guidebook for Field Conference I, Northern Great Basin and California-Internat. Assoc. Quaternary Research, 7th Cong., U.S.A., 1965: Lincoln, Nebr., Nebraska Acad. Sci., p. 6-14.
- Morrison, R. B., 1965, Wave-built bars at Fallon turnoff (Eetza bar), in Guidebook for Field Conference I, Northern Great Basin and California-Internat. Assoc. Quaternary Research, 7th Cong., U.S.A., 1965: Lincoln, Nebr., Nebraska Acad. Sci., p. 33-35.
- Morrison, R. B., and Frye, J. C., 1965, Correlation of the middle and late Quaternary successions of the Lake Lahontan, Lake Bonneville, Rocky Mountain (Wasatch Range), Southern Great Plains, and eastern Midwest areas: Nevada Bur. Mines Rept. 9, 45 p.
- Morrison, R. B., Mifflin, Martin, and Wheat, Margaret, 1965, Rye Patch Dam, in Guidebook for Field Conference I, Northern Great Basin and California-Internat. Assoc. Quaternary Research, 7th Cong., U.S.A., 1965: Lincoln, Nebr., Nebraska Acad. Sci., p. 28-35.
- Morrison, R. B., Mifflin, Martin, and Wheat, Margaret, 1965, Badland amphitheatre on Truckee River north of Wadsworth, in Guidebook for Field Conference I, Northern Great Basin and California-Internat. Assoc. Quaternary Research, 7th Cong., U.S.A., 1965: Lincoln, Nebr., Nebraska Acad. Sci., p. 38-48.

- Olive, W. W., 1966, Lake Paducah, of Late Pleistocene age, in western Kentucky and southern Illinois, in Geological Survey research 1966: U.S. Geol. Survey Prof. Paper 550-D, p. D87-D88.
- Péwé, T. L., 1970, Altiplanation terraces of early Quaternary age near Fairbanks, Alaska, in Problemy Czwartorzedu: Acta Geog. Lodziensia 24, p. 357-363.
- Ray, L. L., 1965, Geomorphology and Quaternary geology of the Owensboro quadrangle, Indiana and Kentucky: U.S. Geol. Survey Prof. Paper 488, 72 p.
- Ray, L. L., 1967, An interpretation of profiles of weathering of the Peorian Loess of western Kentucky: U.S. Geol. Survey Prof. Paper 575-D, p. 221-227.
- Richmond, G. M., Fryxell, Roald, Weiss, P. L., Neff,
  G. E., and Trimble, D. E., 1965, Glacial Lake
  Missoula, its catastrophic flood..., and the
  loesses and soils of the Columbia Plateau, Pt. F
  in Guidebook for Field Conference E, Northern and
  Middle Rocky Mountains—Internat. Assoc.
  Quaternary Research, 7th Cong., U.S.A., 1965:
  Lincoln, Nebr., Nebraska Acad. Sci., p. 68-89.
- Sainsbury, C. L., Kachadoorian, Reuben, Campbell, R. H., and Scholl, D. W., 1965, Marine platform of probable Sangamon age, and associated terrace deposits, Cape Thompson area, northwestern Alaska: Arctic, v. 18, no. 4, p. 230-245.
- Segerstrom, Kenneth, 1965, Dissected gravels of Rio Copiapo Valley and adjacent coastal area, Chile: U.S. Geol. Survey Prof. Paper 525-B, p. 117-121.
- Sheppard, R. A., Gude, A. J., 3d, 1968, Distribution and genesis of authigenic silicate minerals in tuffs of Pleistocene Lake Tecopa, Inyo County, California: U.S. Geol. Survey Prof. Paper 597, 38 p.
- Smith, G. I., 1968, Late-Quaternary geologic and climatic history of Searles Lake, southeastern California, in Morrison, R. B. and Wright, H. E., eds., Means of correlation of Quaternary successions—Internat. Assoc. Quaternary Research, 7th Cong., U.S.A., 1965, Proc., V. 8: Salt Lake City, Utah, Utah Univ. Press, p. 293-310.
- Smith, G. I., Friedman, Irving, and Matsuo, Sadao, 1970, Salt crystallization temperatures in Searles Lake, California: Mineral. Soc. America Spec. Paper no. 3, p. 257-259.
- VanHorn, Richard, 1967, Soils on Upper Quaternary deposits near Denver, Colorado, in Geological Survey research 1967, Chap. D: U.S. Geol. Survey Prof. Paper 575-D, p. D228-D232.
- Winter, T. C., and Wright, J. E., Jr., 1977, Paleohydrologic phenomena recorded by lake sediments: Am. Geophys. Union Trans., v. 58, no. 4, p. 188-195.

#### E. Pre-Quaternary deposits

- Addicott, 1970, Tertiary paleoclimatic trends in the San Joaquin basin, California: U.S. Geol. Survey Prof. Paper 644-D, 19 p.
- Bachman, G. O., 1976, Cenozoic deposits of southeastern New Mexico and an outline of the history of evaporite dissolution: Jour. Research, U.S. Geol. Survey, v. 4, no. 2, p. 135-149.
- Croft, M. G., 1972, Subsurface geology of the late Tertiary and Quaternary water-bearing deposits of the southern part of the San Joaquin Valley, California: U.S. Geol. Survey Water-Supply Paper 1999-H, 29 p.
- Lucchitta, Ivo, 1972, Early history of the Colorado River in the Basin and Range province: Geol. Soc. America Bull., v. 83, p. 1933-1947.
- Wolfe, J. A., Hopkins, D. M., and Leopold, E. B., 1966, Tertiary stratigraphy and paleobotany of the Cook Inlet region, Alaska: U.S. Geol. Survey Prof. Paper 398-A, 29 p.

#### F. Deposits and features on Mars

- Carr, M. H., The channels of Mars: Scientific Am., in press.
- Carr, M. H., and Schaber, G. G., 1977, Martian permafrost features: Jour. Geophys. Research, v. 82, no. 28, p. 4039-4054.
- Cutts, J. A., and others, 1976, North polar region of Mars: Imaging results from Viking 2: Science, v. 194, p. 1329-1337.
- Masursky, Harold, 1973, An overview of geological results from Mariner 9: Jour. Geophys. Research, v. 78, no. 20, p. 4009-4030.
- Masursky, Harold, and others, 1977, Classification and time of formation of Martian channels based on Viking data: Jour. Geophys. Research, v. 82, no. 28, p. 4016-4038.
- Milton, D. J., 1973, Water and processes of degradation in the Martian landscape: Jour. Geophys. Research. v. 78, no. 20, n. 4037-4048.
- Geophys. Research, v. 78, no. 20, p. 4037-4048. Soderblom, L. A., and others, 1973, Mariner 9 observations of the surface of Mars in the north polar region: Jour. Geophys. Research, v. 78, no. 20, p. 4197-4210.

#### **IV. AREAL DISTRIBUTIONS OF PAST CLIMATES**

#### A. North America

- Addicott, W. O., 1966, Late Pleistocene marine paleoecology and zoogeography in central California: U.S. Geol. Survey Prof. Paper 523-C, 21 p.
- Addicott, W. O., 1969, Tertiary climatic change in the marginal northeastern Pacific Ocean: Science, v. 165, no. 3893, p. 583-586.
- Andrews, J. T., Boyer, S. J., Carrara, P. E., Dundale, R. E., and Miller, G. H., 1972, Quaternary geology and glacial chronology, in Present and paleoclimatic influences on the glacierization & and deglacierization of Cumberland Peninsula,

Baffin Island, N.W.T., Canada: Arctic and Alpine Research Occ. Paper 2, Chap. 9, p. 1-12.

- Andrews, J. T., and others, 1976, Alternative models of early and middle-Wisconsin events, Broughton Island, Northwest Territories, Canada— toward a Quaternary chronology, in Report No. 3 on the Session in Bellingham, U.S.A.: Internat. Geol. Correlation Prog., Project 73/1/24, Quaternary glaciations in the Northern Hemisphere, p. 28-61.
- Coulter, H. W., Hopkins, D. M., Karlstrom, T. N. V., Pewe, R. L., Wahrhaftig, Clyde, and Williams, J. R., 1965, Map showing extent of glaciations in Alaska: U.S. Geol. Survey Misc. Geol. Inv. Map I-415, scale 1:2,500,000.
- Crandell, D. R., 1965, The glacial history of western Washington and Oregon, <u>in</u> Wright, H. E., and Frey, D. G., eds., The Quaternary of the United States: Princeton Univ. Press, p. 341-353.
- Crandell, D. R., Meier, M. F., and Mullineaux, D. R., 1965, Day 3, September 8, in Guidebook for Field Conference J, Pacific Northwest—Internat. Assoc. Quaternary Research, 7th Cong., U.S.A., 1965: Lincoln, Nebr., Nebraska Acad. Sci., p. 22-27.
- Crandell, D. R., Meier, M. F., Mullineaux, D. R., and Sigafoos, R. S., 1965, Day 4, September 9, in Guidebook for Field Conference J, Pacific Northwest—Internat. Assoc. Quaternary Research, 7th Cong., U.S.A., 1965: Lincoln, Nebr., Nebraska Acad. Sci., p. 27-34.
- Hartsborn, J. H., and Schafer, J. P., 1965, New England, Pt. 1 in Guidebook for Field Conference A. New England-New York State—Internat. Assoc. Quaternary Research, 7th Cong., U.S.A., 1965: Lincoln, Nebr., Nebraska Acad. Sci., p. 5-38.
- Hazel, J. E., 1970, Atlantic continental shelf and slope of the United States--Ostracode zoogeography in the Nova Scotian and northern Virginian faunal provinces: U.S. Geol. Survey Prof. Paper 529-E, 21 p.
- Heavly, R. H., and Karlstrom, T. N. V., 1974, Southwest paleoclimatic and continental correlations, in Karlstrom, T. N. V., Swann, G. A., and Eastwood, R. L., eds., Geology of northern Arizona with notes on archaeology and paleoclimate: Geol. Soc. America, Rocky Mountain Sec., Flagstaff, Ariz., p. 257-295.
- Heindl, L. A., Davis, L. V., Anderson, R. Y., and Irwin, J. H., 1965, Southwestern arid lands, in Guidebook for Field Conference H-Internat. Assoc. Quaternary Research, 7th Cong., U.S.A., 1965: Lincoln, Nebr., Nebraska Acad. Sci., 109 p.
- Hopkins, D. M., ed., 1967, The Bering Land Bridge: Stanford, Calif., Stanford Univ. Press, 495 p.
- Hopkins, D. M., 1972, The paleogeography and climatic history of Beringia during late Cenozoic time: Internord, no. 12, p. 121-150.
- Karlstrom, T. N. V., and others, 1964, Surficial geology of Alaska: U.S. Geol. Survey Misc. Geologic Inv. Map I-357, scale 1:1,584,000.
- Kottlowski, F. E., Cooley, M. E., and Ruhe, R. V., 1965, Quaternary geology of the Southwest, in Wright, H. E., and Frey, D. G., eds., The Quaternary of the United States: Princeton, N.J., Princeton Univ. Press, p. 287-298.

Lemke, R. W., Laird, W. M., Tipton, M. J., and Lindvall, R. M., 1965, Quaternary geology of northern Great Plains, in Wright, H. E., and Frey, D. G., eds., The Quaternary of the United States: Princeton, N.J., Princeton Univ. Press, p. 15-27.

Morrison, R. B., 1965, Quaternary geology of the Great Basin, in Wright, H. E., and Frey, D. G., eds., The Quaternary of the United States: Princeton, N.J., Princeton Univ. Press, p. 265-285.

Oldale, R. N., and Uchupi, Elazar, 1970, The glaciated shelf off northeastern United States, in Geological Survey research 1970, Chap. B: U.S. Geol. Survey Prof. Paper 700-B, p. B167-B173.

Pettyjohn, W. A., 1966, Eocene paleosol in northern Great Plains, in Geological Survey research 1966: U.S. Geol. Survey Prof. Paper 550-C, p. C61-C65.

Péwé, T. L., 1975, Quaternary geology of Alaska: U.S. Geol. Survey Prof. Paper 835, 145 p.

Péwé, T. L., Hopkins, D. M., and Giddings, J. L., 1965, The Quaternary geology and archaeology of Alaska, in Wright, H. E., and Frey, D. G., eds., The Quaternary of the United States: Princeton, N.J., Princeton Univ. Press, p. 355-374.

Pratt, R. M., and Schelee, Joh, 1969, Glaciation on the continental shelf off New England: Geol. Soc. America Bull., v. 80, p. 2335-2341.

Ray, L. L., 1974, Geomorphology and Quaternary geology of the glaciated Ohio River valley—A reconnaissance study: U.S. Geol. Survey Prof. Paper 826, 77 p.

Richmond, G. M., 1972, Appraisal of the future climate of the Holocene in the Rocky Mountains: Quaternary Research, v. 2, no. 3, p. 315-322.

Richmond, G. M., 1965, Glaciation of the Rocky Mountains, in Wright, H. E., and Frey, D. G., eds., The Quaternary of the United States: Princeton, N.J., Princeton Univ. Press, p. 217-230.

Richmond, G. M., Malde, H. E., and Tweto, O. L., 1965, Glaciation of the Colorado Plateau and Southern Rocky Mountains in Colorado, Pt. 1 in Guidebook for Field Conference E, Northern and Middle Rocky Mountains—Internat. Assoc. Quaternary Research, 7th Cong., U.S.A., 1965: Lincoln, Nebr., Nebraska Acad. Sci., p. 117-125.

Richmond, G. M., Mudge, M. R., Lemke, R. W., and Fryxell, Roald, 1965, Relation of alpine glaciation to the Continental and Cordilleran ice sheets, Pt. E in Guidebook for Field Conference E, Northern and Middle Rocky Mountains--Internat. Assoc. Quaternary Research, 7th Cong., U.S.A., 1965: Lincoln, Nebr., Nebraska Acad. Sci., p. 53-68.

Schafer, J. P., and Hartshorn, J. H., 1965, The Quaternary of New England, in Wright, H. E., and Frey, D. G., eds., The Quaternary of the United States: Princeton, N.J., Princeton Univ. Press, p. 113-128.

Schumm, S. A., 1965, Quaternary paleohydrology, in Wright, H. E., and Frey, D. G., eds., The Quaternary of the United States: Princeton, N.J., Princeton Univ. Press, p. 783-794.

 Scott, G. R., 1965, Nonglacial Quaternary geology of the southern and middle Rocky Mountains, in Wright, H. E., and Frey, D. G., eds., The Quaternary of the United States: Princeton, N.J., Princeton Univ. Press, p. 243-254.

- Weis, P. L., and Richmond, G. M., 1965, Maximum extent of late Pleistocene Cordilleran glaciation in northeastern Washington and northern Idaho: U.S. Geol. Survey Prof. Paper 525-C, p. 128-132.
- Wolfe, J. A., 1969, Neogene floristic and vegetational history of the Pacific Northwest: Madrono, v. 20, no. 3, p. 83-110.
- Wolfe, J. A., 1975, An interpretation of Tertiary climates in the Northern Hemisphere, <u>in</u> Proceedings of Sixth Annual Meeting of American Assoc. of Stratigraphic Palynologists, Geoscience and Man., v. 11, p. 160-161.
- Wolfe, J. A., and Hopkins, D. M., 1967, Climatic changes recorded by Tertiary land floras in northwestern North America, in Tertiary correlation and climatic changes in the Pacific-Pacific Sci. Cong., 11th, Tokyo, 1966, Symposium 25: Tokyo, Sci. Council Japan, p. 67-76.

#### B. Other areas

- Armstrong, R. L., Hamilton, Warren, and Denton, G. H., 1968, Glaciation in Taylor Valley, Antartica, older than 2.7 billion years: Science, v. 159, no. 3811, p. 187-189.
- Coates, D. A., 1972, Pagoda Formation: Evidence of Permian glaciation in the central transantarctic mountains: Antarctic Geology and Geophysics, no. 1, p. 359-364.
- Cox, Allan, 1968, Polar wandering, continental drift, and the onset of Quaternary glaciation, in Causes of climatic change--INQUA-NCAR Symposium, Boulder, Colo., (INQUA, 7th Cong., 1965, Proc., v. 5): Meteorol. Mons., v. 8, no. 30, p. 112-125.
- Einarsson, Thorleifur, Hopkins, D. M., and Doell, R. R., 1967, The stratigraphy of Tjornes, northern Iceland, and the history of the Bering land bridge, in Hopkins, D. M., ed., The Bearing Land Bridge: Stanford, Calif., Stanford Univ. Press, p. 312-325.
- Hamilton, Warren, 1968, Cenozoic climatic change and its cause, in Causes of climatic change-INQUA-NCAR Symposium, Boulder, Colo., 1965 (INQUA, 7th Cong., 1965, Proc., V. 5): Meteorol. Mons., v. 8, no. 30, p. 128-133.
- Hamilton, Warren, and Krinsley, David, 1967, Upper Paleozoic glacial deposits of southern Africa and southern Australia: Geol. Soc. America Bull., v. 78, p. 783-800.
- Karlstrom, T. N. V., 1966, Quaternary glacial record of the north Pacific region and world-wide climatic changes, in Blumenstock, D. I., ed., Pleistocene and post-Pleistocene climatic variations in the Pacific area...A symposium...Pacific Sci. Cong., 10th, Honolulu, 1961: Bishop Mus. Press, p. 153-182.
- Matthews, J. L., Crowell, J. C., Coates, D. A., Neder, I. R., and Frakes, L. A., 1967, Late Paleozoic glacial rocks in the Sentinel and Queen Alexandra Ranges: Antarctic Jour., v. 2, no. 4, p. 108.
- Monroe, W. H., 1968, High-level Quaternary beach deposits in northwestern Puerto Rico: U.S. Geol. Survey Prof. Paper 600-C, p. 140-143.

- Péwé, T. L., 1966, Quaternary climatic variations in Antarctica as suggested by glacial fluctuations, in Blumemstock, D. I., ed., Pleistocene and post-Pleistocene climatic variations in the Pacific area: Honolulu, Bishop Mus. Press, p. 57-82.
- Richmond, G. M., 1970, Comparison of the Quaternary stratigraphy of the Alps and Rocky Mountains: Quaternary Research, v. 1, no. 1, p. 3-28.
- Richmond, G. M., 1971, Stratigraphic comparisons between the Quaternary formations of the Alps and the Rocky Mountains; presidential address: Assoc. Francaise Etude Quaternaire Bull. Suppl., no. 4, p. 7-25.
- Schmidt, D. L., and Williams, P. L., 1969, Continental glaciation of late Paleozoic age, Pensacola Mountains, Antaractica, in Gondwana stratigraphy, IUGS Symposium, Buenos Aires, 1967: UNESCO Earth Sci. Ser., v. 2, p. 617-644.
- Seiders, V. M., Briggs, R. P., and Glover, Lynn, III, 1972, Geology of Isla Desecheo, Puerto Rico, with notes on the great southern Puerto Rico fault zone and Quaternary stillstands of the sea: U.S. Geol. Survey Prof. Paper 739, 22 p.
- Smith, G. I., 1974, Quaternary deposits in southwestern Afghanistan: Quaternary Research, v. 4, no. 1, p. 39-52.
- Stoertz, G. E., and Ericksen, G. E., 1974, Geology of salars in northern Chile: U.S. Geol. Survey Prof. Paper 811, 65 p.
- Tracey, J. I., Jr., and Ladd, H. S., 1974, Quaternary history of Eniwitok and Bikini Atolls, Marshall Islands, in Proceedings 2nd International coral reef symposium: Brisbane, Great Barrier Reef Committee, v. 2, p. 537-550.
- Wolfe, J. A., and Leopold, E. B., 1967, Neogene and early Quaternary vegetation of northwestern North America and northeastern Asia, in Hopkins, D. M., ed., The Bering Land Bridge: Stanford, Calif., Stanford Univ. Press, p. 193-206.

#### V. DATING AND CORRELATION METHODS

#### A. Dating--radiometric

- Black, R. F., and Rubin, Meyer, 1968, Radiocarbon dates of Wisconsin: Wisconsin, Acad. Sci., Arts and Letters Trans. 1967-68, v. 56, p. 99-115.
- Dalrymple, G. B., 1967, Potassium-argon ages of Recent rhyolites of the Mono and Inyo Craters, California: Earth and Planetary Sci. Letters, v. 3, no. 4, p. 289-298.
- Dalrymple, G. B., 1968, Potassium-argon dating in Pleistocene correlation, in Means of correlation of Quaternary successions Internat. Assoc. Quaternary Research, 7th Cong., U.S.A., 1965, Proc., V. 8: Salt Lake City, Utah, Utah Univ. Press, p. 175-194.
- Dalrymple, G. B., 1972, Potassium-argon dating of geomagnetic reversals and North American glaciations, in Bishop, W. W., and Miller, J. A., eds., Calibration of hominoid evolution, recent advances in isotopic and other dating methods applicable to the origin of man: New York, Wenner-Gran Found. for Anthropol. Research, p. 107-134.

- Dalrymple, G. B., Cox, Allan, and Doell, R. R., 1965, Potassium-argon age and paleomagnetism of the Bishop tuff, California: Geol. Soc. America Bull., v. 76, no. 6, p. 665-674.
- Grove, D. B., Rubin, Meyer, Hanshaw, B. B., and Beetem, W. A., 1969, Carbon-14 dates of ground water from a Paleozoic carbonate aquifer, south-central Nevada, in Geological Survey research 1969, Chap. C: U.S. Geol. Survey Prof. Paper 650-C, p. 215-218.
- Ives, P. C., and others, 1967, U.S. Geological Survey radiocarbon dates IX: Radiocarbon, v. 9, p. 505-529.
- Levin, Betsy, Ives, P. C., Oman, C. L., and Rubin, Meyer, 1965, U.S. Geological Survey radiocarbon dates VIII: Radiocarbon, v. 7, p. 372-398.
- Marsters, Beverly, Spiker, Elliott, and Rubin, Meyer, 1969, U.S. Geological Survey radiocarbon dates X: Radiocarbon, v. 11, no. 1, p. 210-227.
- Naesser, C. W., Izett, G. A., and Wilcox, R. E., 1973, Zircon fission track ages of Pearlette family ash beds in Meade Country, Kansas: Geology, v. 1, p. 187-189.
- Pecora, W. T., and Rubin, Meyer, 1967, Absolute dating and the history of man, in Time and stratigraphy in the evolution of man-NAS-NRC, Div. Earth Sci., Symposium, Washington, D.C., 1965: Natl. Acad. Sci.-Natl. Research Council Pub. 1469, p. 43-56.
- Rosholt, J. N., Jr., 1967, Open system model for uranium-series dating of Pleistocene samples, in Radioactive dating and methods of low-level counting-Symposium Proc.: Vienna, Austria, Internat. Atomic Energy Agency, p. 299-311.
- Rosholt, J. N., Doe, B. R., and Tatsumoto, M., 1966, Evolution of the isotopic composition of uranium and thorium in soil profiles: Geol. Soc. America Bull., v. 77, no. 9, p. 987-1004.
- Schmoll, H. R., Szabo, B. J., Rubin, Meyer, and Dobrovolny, Ernest, 1972, Radiometric dating of marine shells from the Bootlegger Cove clay, Anchorage area, Alaska: Geol. Soc. America Bull., v. 83, p. 1107-1113.
- Sullivan, B. M., Spiker, Elliott, and Rubin, Meyer, 1970, U.S. Geological Survey radiocarbon dates XI: Radiocarbon, v. 12, no. 1, p. 319-334.
- Szabo, B. J., Dooley, J. R., Jr., Taylor, R. B., and Rosholt, J. N., 1970, Distribution of uranium in uranium-series dated fossil shells and bones shown by fission tracks, in Geological Survey research 1970, Chap. B: U.S. Geol. Survey Prof. Paper 700-B, p. B90-B92.
- Szabo, B. J., and Gard, L. M., 1975, Age of the South Bright II marine transgression at Amchitka Island, Aleutians: Geology, v. 3, p. 457-459.
- Szabo, B. J., Malde, H. E., and Irwin-Williams, Cynthia, 1969, Dilemma posed by uranium-series dates on archaeologically significant bones from Valsequillo, Puebla, Mexico: Earth and Planetary Sci. Letters, v. 6, p. 237-244.
- Szabo, B. J., and Rosholt, J. N., 1969, Uranium-series dating of Pleistocene molluscan shells from southern California—An open system model: Jour. Geophys. Research, v. 74, no. 12, p. 3253.
- Szabo, B. J., Stalker, A. M., and Chrucher, C. S., 1973, Uranium-series ages of some Quaternary deposits near Medicine Hat, Alberta, Canada: Canadian Jour. Earth Sci., v. 10, p. 1464-1469.

- Berry, A. L., 1973, Thermoluminescence of Hawaiian basalts: Jour. Geophys. Research, v. 78, no. 29, p. 6863-6867.
- Friedman, Irving, 1968, Hydration rind dates rhyolite flows: Science, v. 159, no. 3817, p. 878-880.
- Friedman, Irving, 1977, Hydration dating of volcanism at Newberry Crater, Oregon: Jour. Research, U.S. Geol. Survey, v. 5, p. 337-342.
- Friedman, Irving, Evans, Clifford, 1968, Obsidian dating revisited: Science, v. 162, no. 3855, p. 813-814.
- Friedman, Irving, and Long, William, 1976, Hydration rate of obsidian: Science, v. 191, p. 347-352.
- Friedman, Irving, Pierce, K. L., Obradovich, J. D., and Long, W. D., 1973, Obsidian hydration dates glacial loading?: Science, v. 180, no. 4087, p. 733-734.
- Pierce, K. L., Obradovitch, J. D., and Friedman, Irving, 1976, Obsidian hydration dating and correlation of Bull Lake and Pinedale glaciations near West Yellowstone, Montana: Geol. Soc. America Bull., v. 87, p. 703-710.
- Steen-McIntyre, Virginia, 1975, Hydration and superhydration of tephra glass—a potential tool for estimating age of Holocene and Pleistocene ash beds, in Suggate, R. P., and Cresswell, M. M., eds., Quaternary Studies: Royal Soc. New Zealand Trans., p. 271-278.

C. Correlation techniques and principles-geologic

- Birkeland, P. W., Crandell, D. R., and Richmond, G. M., 1971, Status of correlation of Quaternary stratigraphic units in the western conterminous United States: Quaternary Research, v. 1, no. 2, p. 208-227.
- Birkeland, P. W., and Janda, R. J., 1971, Clay mineralogy of soils developed from Quaternary deposits of the eastern Sierra Nevada, California: Geol. Soc. America Bull., v. 82, p. 2495-2513.
- Frye, J. C., William, H. B., Rubin, Meyer, and Black, R. F., 1968, Definition of the Wisconsinan Stage: U.S. Geol. Survey Bull. 1274-E, 22 p.
- Hopkins, D. M., MacNeil, F. S., Merklin, R. L., and Petrov, O. M., 1965, Quaternary correlations across Bering Strait: Science, v. 147, no. 3662, p. 1107-1114.
- Karlstrom, T. N. V., 1968, The Quaternary time-scale, a current problem of correlation and radiometric dating, in Morrison, R. B., and Wright, H. E., Jr., eds., Means of correlation of Quaternary successions, Proc. VII INQUA: Salt Lake City, Utah Univ. Press, p. 121-150.
- Love, J. D., Montagne, J. M. de la, Richmond, G. M., and Good, J. M., 1965, Relation of Quaternary tectonics and volcanism to glaciation, Pt. D in Guidebook for Field Conference E. Northern and Middle Rocky Mountains—Internat. Assoc. Quaternary Research, 7th Cong., U.S.A., 1965: Lincoln, Nebr., Nebraska Acad. Sci., p. 37-52.

- Morrison, R. B., 1967, Principles of Quaternary soil stratigraphy, in Morrison, R. B., and Wright, H. E., Jr., eds., Quaternary soils: Nevada Univ., Desert Research Inst., Center for Water Resources Research, p. 1-69.
- Morrison, R. B., 1968, Means of time-stratigraphic division and long-distance correlation of Quaternary successions, in Means of correlation of Quaternary successions—Internat. Assoc. Quaternary Research, 7th Cong., U.S.A., 1965, Proc., V. 8: Salt Lake City, Utah Univ. Press, p. 1-113.
- Morrison, R. B., 1969, The Pleistocene-Holocene boundary—An evaluation of the various criteria used for determining it on a provincial basis, and suggestions for establishing it world-wide: Geologie en Mijnbouw, v. 48, no. 4, p. 363-371.
- Morrison, R. B., and Wright, H. E., eds., 1967, Quaternary Soils: Internat. Assoc. Quaternary Research., 7th Cong., U.S.A., Proc., v. 9, 338 p.
- Morrison, R. B., and Wright, H. E., Jr., eds., 1968, Means of correlation of Quaternary successions-Internat. Assoc. Quaternary Research, 7th Cong., U.S.A., 1965, Proc., V. 8: Salt Lake City, Utah Univ. Press, 631 p.
- Péwé, T. L., 1975, Quaternary stratigraphic nomenclature in unglaciated central Alaska: U.S. Geol. Survey Prof. Paper 862, 32 p.
- Ray, L. L., and Karlstrom, T. N. V., 1968, Theoretical concepts in time-stratigraphic subdivision of glacial deposits, in Means of correlation of Quaternary successions—Internat. Assoc. Quaternary Research, 7th Cong., U.S.A., 1965, Proc., V. 8: Salt Lake City, Utah Univ. Press, p. 115-120.
- Richmond, G. M., 1967, The Plio-Pleistocene boundary: Science, v. 157, no. 3773, p. 410.
- Richmond, G. M., 1968, Correlation of some glacial deposits in New Mexico: U.S. Geol. Survey Prof. Paper 450-E, p. 121-125.
- Scott, G. R., 1975, Cenozoic surfaces and deposits in the southern Rocky Mountains and their recognition, in Curtis, B. F., ed., Cenozoic history of the southern Rocky Mountains: Geol. Soc. America Mem. 144, p. 227-248.
- Walker, E. H., 1967, Varved lake beds in northern Idaho and northeastern Washington, in Geological Survey research 1967, Chap. B: U.S. Geol. Survey Prof. Paper 575-B, p. B83-B87.
  - D. Correlation techniques and principles--geophysical
- Cox, Allan, 1965, Review of "Paleomagnetism and its application to geological and geophysical problems" by E. Irving: Geotimes, v. 10, no. 3, p. 39.
- Cox, Allan, 1969, Geomagnetic reversals: Science, v. 163, no. 3864, p. 237-245.
- Cox, Allan and Dairymple, G. B., 1967, Geomagnetic polarity epochs-Nunivak Island, Alaska: Earth and Planetary Sci. Letters, v. 3, no. 2, p. 173-177.
- Cox, Allan, Dalrymple, G. B., and Doell, R. R., 1965, Paleomagnetic locality at Stop 9-5, Powerhouse No. 2, in Guidebook for Field Conference I, Northern Great Basin and California-Internat.

Assoc. Quaternary Research, 7th Cong., U.S.A.: Lincoln, Nebr., Nebraska Acad. Sci., p. 102-103.

- Cox, Allan, Dalrymple, G. B., and Doell, R. R., 1965, Paleomagnetic locality at Carnelian Bay, in Guidebook for Field Conference I, Northern Great Basin and California—Internat. Assoc. Quaternary Research, 7th Cong., U.S.A., 1965; Lincoln, Nebr., Nebraska Acad. Sci., p. 51-59.
- Cox, Allan, and Doell, R. R., 1968, Paleomagnetism and Quaternary correlation, in Means of correlation of Quaternary successions—Internat. Assoc. Quaternary Research, 7th Cong., U.S.A. 1965, Proc., V. 8: Salt Lake City, Utah Univ. Press, p. 253-265.
- Cox, Allan, Doell, R. R., and Dalrymple, G. B., 1965, Quaternary paleomagnetic stratigraphy, in The Quaternary of the United States: Princeton, N.J., Princeton Univ. Press, p. 817-830.
- Cox, Alian, Doell, R. R., and Dalrymple, G. B., 1966, Paleomagnetic reversals: New York, McGraw-Hill, Yearbook of Sci. and Technology, p. 280-282.
- Cox. Allan, Doell, R. R., and Dalrymple, G. B., 1968, Radiometric time-scale for geomagnetic reversals: Geol. Soc. London Quart. Jour., v. 124, pt. 1, p. 53-66.
- Cox, Allan, Doell, R. R., and Dalrymple, G. B., 1968, Time scale for geomagnetic reversals, in Phinney, R. A., ed., The history of the Earth's crust, a syposium; Goddard Inst. Space Studies, 1966 Conf. Contr.: Princeton, N. J., Princeton Univ. Press, p. 101-108.
- Cox, Allan, Hopkins, D. M., and Dalrymple, G. B., 1966, Geomagnetic polarity epochs: Pribilof Islands, Alaska: Geol. Soc. America Bull., v. 77, p. 883-910.
- Dalrymple, G. B., Cox, Allan, Doell, R. R., and Gromme, C. E., 1967, Pliocene geomagnetic polarity epochs: Earth and Planetary Sci. Letters, v. 2, no. 3, p. 163-173.
- Doell, R. R., and Dalrymple, G. B., 1966, Geomagnetic polarity epochs—A new polarity event and the age of the Brunhes-Matuyama boundary: Science, v. 152, no. 3725, p. 1060-1061.
- Doell, R. R., Dalrymple, G. B., and Cox, Allan, 1966, Geomagnetic polarity epochs—Sierra Nevada data (Pt. 3): Jour. Geophys. Research, v. 71, no. 2, p. 531-541.

E. Correlation techniques and

#### principles--tephrochronological

- Izett, G. A., Wilcox, R. E., and Borchard, G. A., 1972, Correlation of a volcanic ash bed in Pleistocene deposits near Mount Blanco, Texas, with the Guaje Pumice Bed of the Jemez Mountains, New Mexico. Quaternary Research, v. 2, p. 554-578.
- Izett, G. A., Wilcox, R. E., Powers, H. A., and Desborough, G. A., 1970, The Bishop ash bed, a Pleistocene marker bed in the western United States: Quaternary Research, v. 1, no. 1, p. 121-132.
- Lemke, M. R., and others, 1975, Geologic setting of the Glacier Peak and Mazama ash-bed markers in west-central Montana: U.S. Geol. Survey Bull. 1395-H, 31 p.

- Mullineaux, D. R., Hyde, J. H., and Rubin, Meyer, 1975, Widespread late glacial and postglacial tephra deposits from Mount St. Helens Volcano, Washington: Jour. Research, U.S. Geol. Survey, v. 3, no. 3, p. 329-335.
- Nelson, C. H., Kulm, L. D., Carlson, P. R., and Duncan, J. R., 1968, Mazama ash in the northeastern Pacific: Science, v. 161, no. 3836, p. 47-49.
- Steen-McIntyre, Virginia, and Wilcox, R. E., 1974, North America, Hawaii, West Indies and adjacent waters, in World bibliography and index of Quaternary tephrochronology: J. A. Westgate and C. M. Gold, eds., Alberta Univ., p. 43-110.
- Wilcox, R. E., 1965, Volcanic-ash chronology, in Wright, H. E., Jr., and Frey, D. G., eds., The Quaternary of the United States: Princeton, N.J., Princeton Univ. Press, p. 807-816.
  - F. Correlation techniques and principles--

biological and paleontological

- Andrews, G. W., 1966, Late Pleistocene diatoms from the Trempealeau Valley, Wisconsin: U.S. Geol. Survey Prof. Paper 523-A, 27 p.
- Baker, R. G., 1970, Pollen sequence from Late Quaternary sediments in Yellowstone Park: Science, v. 168, no. 3938, p. 1449-1450.
- Bradley, W. C., and Addicott, W. O., 1968, Age of first marine terrace near Santa Cruz, California: Geol. Soc. America Bull., v. 79, no. 9, p. 1203-1209.
- Colquhoun, D. J., Herrick, S. M., and Richards, H. G., 1968, A fossil assemblage the Wicomico Formation in Berkeley County, South Carolina: Geol. Soc. America Bull., v. 79, p. 1211-1219.
- Emery, K. O., Wigley, R. L., Bartlett, A. S., Rubin, Meyer, and Barghoorn, E. S., 1967, Freshwater peat on the continental shelf: Science, v. 158, no. 3806, p. 1301-1307.
- Gutentag, E. D., and Galli-Oliver, Carlos, 1969, New locations of Pleistocene (Kansan) molluscan and ostracode faunas, Dickinson County, Kansas, in Geological Survey research 1969, Chap. D: U.S. Geol. Survey Prof. Paper 650-D, p. D148-D154.
- Harbour, Jerry, Pollen profile of the Rita Blanca Lake deposits, in Paleocology of an early Pleistocene lake on the High Plains of Texas: Geol. Soc. America Mem. 113, p. 83-95.
- Hazel, J. E., 1971, Paleoclimatology of the Yorktown Formation (upper Miocene and lower Pliocene) of Virginia and North Carolina, in Gertli, H. J., ed., Collogue sur la paleoecologie des ostracodes, Pau, July 20-27, 1970: Centre Recherches Pau-SNPA, Bull., v. 5, suppl., p. 361-375.
- Hibbard, C. W., Ray, E. E., Savage, D. E., Taylor, D. W.,' and Guilday, J. E., 1965, Quaternary mammals of North Americ, in Wright, H. E., Jr., and Frey, D. G., eds., The Quaternary of the United States: Princeton, N. J., Princeton Univ. Press, p. 509-525.
- Hopkins, D. M., and others, 1971, A Pliocene flora and insect fauna from the Bering Strait region: Palaeogeography, Palaeoclimatology, Palaeoecology, v. 9, p. 211-231.

- Hopkins, D. M., and others, 1974, An Anvilian (early Pleistocene) marine fauna from western Seward Peninsula, Alaska: Quaternary Research, v. 4, p. 441-470.
- Hopkins, D. M., Rowland, R. W., and Patton, W. W., Jr., 1972, Middle Pleistocene mollusks from St. Lawrence Island and their significance for the paleooceanography of the Bering Sea: Washington Univ., Quaternary Research Center, v. 2, no. 2, p. 119-134.
- Kauffman, E. G., and McCulloch, D. S., 1965, Biota of a late glacial Rocky Mountain pond: Geol. Soc. America Bull., v. 76, p. 1203-1231.
- Leopold, E. B., 1967, Late-Cenozoic patterns of plant extinction, in Pleistocene extinctions--The search for a cause-Internat. Assoc. Quaternary Research, 7th Cong., 1965, Proc., V. 6: New Haven, Conn., Yale Univ. Press, p. 203-246.
- Leopold, E. B., 1969, Late Cenozoic palynology, Chap. 17 in Aspects of palynology: New York and London, Wiley Interscience, p. 377-438.
- Leopold, E. B., Hester, J. J., and Schoenwetter, James, 1964, Reconstruction of Quaternary environments using palynology, <u>in</u> The reconstruction of past environments: Fort Burgwin Conf. Paleoecology 1962 Proc., no. 3, p. 43-52.
- Merrill, A. S., Emery, K. O., and Rubin, Meyer, 1965, Ancient oyster shells on the Atlantic continental shelf: Science, v. 147, p. 398-400.
- Péwé, T. L., and Hopkins, D. M., 1967, Mammal remains of pre-Wisconsin age in Alaska, in Hopkins, D. M., ed., The Bering Land Bridge: Stanford, Calif., Stanford Univ. Press, p. 266-270.
- Ray, C. E., Denny, C. S., Rubin, Meyer, 1970, A peccary, <u>platygonus compressus</u> leconte, from drift of Wisconsinan Age in northern Pennsylvania: Am. Jour. Sci., v. 268, no. 1, p. 78-94.
- Scott, G. R., and Lindvall, R. M., 1970, Geology of new occurrences of Pleistocene bisons and peccaries in Colorado, in Geological Survey research 1970, Chap. B: U.S. Geol. Survey Prof. Paper 700-B, p. B141-B149.
- Sercelj, Alojz, and Adam, D. P., 1975, A late Holocene pollen diagram from near Lake Tahoe, El Dorado County, California: Jour. Research, U.S. Geol. Survey, v. 3, p. 737-745.
- Sirkin, L. A., and Minard, J. P., 1972, Late Pleistocene glaciation and pollen stratigraphy in northwestern New Jersey: U.S. Geol. Survey Prof. Paper 800-D, p. D51-D56.
- Sirkin, L. A., Owens, J. P., Minard, J. P., and Rubin, Mayer, 1970, Palynology of some Upper Quaternary peat samples from the New Jersey coastal plain, in Geological Survey research 1970, Chap. D: U.S. Geol. Survey Prof. Paper 700-D, p. D77-D87.
- Taylor, D. W., 1965, The study of Pleistocene nonmarine molluscs in North America, in Wright, H. E., Jr., and Frey, D. G., eds., The Quaternary of the United States: Princeton, N.J., Princeton Univ. Press, p. 597-611.

# CLIMATE VARIATION AND ITS EFFECTS ON OUR LAND AND WATER

# Circular 776-A -- Earth Science in Climate Research

### CONTENTS

Roles and methods of earth science in climate research Types of evidence available Lengths of time involved Areas most affected by climate change Agencies and institutions concerned with climate change

# Circular 776-C -- Geological Survey Climate Plan

### CONTENTS

A program to improve understanding climate change and its impacts
Why expand earth-science climate research?
Why a USGS climate program?
Major objective
Program elements
Consequences of climatic variation on land and water
Recurrence of climate variations that affect land and water resources
Understanding climate change
Research related to monitoring climate variables
Data management
Management of Geological Survey program

Proterozoic & Archeozoic		Paleozoic								Mesozoic			Era or Erathem		
Precambrian	Cambrian	Ordovician	Silurian	Devonian	Cark ifer Syst Mississippian	Pennsylvanian	Permian	Triassic	Jurassic	Cretaceous	Tertiary	Quaternary	System or Period	Geologic time scale, complete	
4500 +	600	480	435	410	350	310	0866	225	180	130			Estimated ages of time boundaries, in millions of years ago	complete	
	Tertiary G									Que	atern	ary	- Se	$\square$	
Paleocene		Oligocene Eocene				Miocene				Pleistocene		Holocene	Series or Epoch	Ceno;	
5 A	54		38		26		5.5		2 - 3		0.01		Estimated ages of time boundaries, in millions of years ago	Cenozoic time scale	
Pleistocene													Holo- cene		
Nebraskan (glacial)	( interglaciat )	Aftonian ( interglacial )		Kansan (glacial) Aftonian		( meigiaciai )	Yarmouth ( interglacial )		Illinoian ( glacial )		Sangamon ( interglacial )		Wisconsin	( interglacial )	Quaternary stage names

Names and bounding ages of geologic eras, periods, and epochs, and frequently used names of Quaternary stages.